# Report of Consultation on the Stainsby Country Park and Masterplan

# Contents

Introduction
Question 1 – In this section of the form, should you wish to suggest an alternative road alignment that has not already been considered by the Council, please provide details in the comment box below
Question 2- Please provide any comments you may have on Chapter 1.0 Introduction
Question 3 – Please provide any comments you may have on Chapter 2.0 Site Analysis
Question 4 – Please provide any comments you may have on Chapter 3.0 Design Development 102
Question 5 – Please provide any comments you may have on Chapter 4.0 Land Principle
Question 6 – Please provide any comments you may have on Chapter 5.0 Central Hub Study 155
Question 7 – Please provide any comments you may have on Chapter 6.0 Urban Principles 165
Question 8 – Please provide any comments you may have on Chapter 7.0 Urban Strategy Studies
Question 9 – Please provide any comments you may have on Chapter 8.0 Masterplan Summary
Question 10 – Please provide any additional comments you may have regards the draft development guidance
Appendix 1 – Stainsby Masterplan Correspondence259
Appendix 2 – Site Notice
Appendix 3 – Site Notice Locations

## Introduction

- 1. The Executive approved the Stainsby Country Park and Masterplan for the purpose of public consultation in December 2020. As detailed in that report, the Masterplan is a culmination of a significant amount of background work and numerous public consultation events following the adoption of the site as a housing allocation in the Local Plan 2014.
- Following its approval, the Stainsby Country Park and Masterplan was initially subject to public consultation between 1<sup>st</sup> February and 1st March 2021. However, due to a minor, short-term technical issue with the externally-hosted consultation portal, the closing date for the consultation was extended to 5<sup>th</sup> March 2021 in order to ensure that nobody was disadvantaged as a consequence of this.
- 3. Due to the Covid-19 lockdown restrictions, the entire consultation was undertaken remotely, using the approaches set out below:
  - Emails and letters were sent to statutory consultees, and other consultees included within the Council's planning consultation database (1,501 in total);
  - Letters were sent to addresses living within the site or in close proximity to the site, as would be the case for planning applications (731 in total) (see Appendix 1);
  - Site notices were placed in prominent locations within and adjacent to the site (see Appendices 2 and 3);
  - A press release raised awareness of the consultation;
  - The Council's social media channels were utilised to raise awareness of the consultation. A total of 57,131 people engaged with campaign organically via the Council's Facebook, LinkedIn and Twitter pages. In addition, a paid sponsored campaign was also conducted to reach people living in Middlesbrough specifically, and reached a total of 62,283 accounts via Facebook, Twitter and Instagram;
  - The Masterplan, and various background and informative documentation, was placed on the Council's website and consultation portal, with hard copies being made available upon request. A total of 3,506 website visits were recorded; and
  - Planning officers have been available to discuss the briefs via telephone and email throughout the consultation period.
- 4. Responses were received from 265 individuals and organisations. The key issues raised during the consultation, and the Council's response to these, are set out below. Whilst a significant number of the comments received were objecting to all or part of the Masterplan, and principally against the inclusion of a link road (by far the biggest issue), a large number also had positive comments to make on how to improve the Masterplan. These have been taken on board as appropriate and summarised below. It should also be noted that there was also a sizeable portion of people commenting who were in support of the road and the proposals in the Masterplan.
- 5. It should be noted that a significant number of responses did not specifically relate to the Masterplan, but other Council documents such as the Local Plan and its background evidence. It is not appropriate to address these issues through this report. Instead these matters will be picked up through the preparation of the new Local Plan.

- 6. Similarly, a number of responses highlighted issues that will need to be taken into account through separate processes at a later date, such as through future planning applications and the Country Park Management Plan. As such, this report will not specifically address these issues, but they will be considered as part of the preparation of the Management Plan.
- 7. Full details of the responses received are set out in the rest of this report.

## Question 1 – In this section of the form, should you wish to suggest an alternative road alignment that has not already been considered by the Council, please provide details in the comment box below

Name	Organisation (where applicable)	Agent	Organisation	SWWE - Please provide comment here:
Alexander Henegan				Clearly, under the plan a road is required but its route linking to the Mandale Roundabout will result in a huge traffic proble A19 and journeys to Thornaby will be severely affected. I don't know what "strategic mitigation" means and find it an unhe alternative route but remain adamant that traffic problems will be exacerbated by the Stainton Way Western Extension.
Adam Merritt				I am a resident of FARMSTEAD STREET on the new Stainsby Grange site in Acklam. I really like the development so far and in the coming years.
				However, I have two concerns. My first is quite simple. I don't want the Central hub to become a magnet for trouble with coming in. I think it should be a more local / community hub with small businesses in keeping with a village feel.
				My second and main concern is traffic and parking on Jack Simon Way (JSW). Your master plan states It is considered a Prin 30 mph with a natural design to slow traffic. This is not working, with vehicles regularly travelling much faster, even without become worse with traffic trying to beat the A19 or avoid Acklam Road when it links up with Mandale Road. You need to s before somebody gets injured.
				In addition to ere are multiple vehicles parking on both sides of JSW outside the Belway Homes development. This part of down and due to visibility coming down the hill to the Beck crossing, it is causing motorists to take evasive action to avoid down and due to visibility coming down the hill to the Beck crossing, it is causing motorists to take evasive action to avoid down and due to visibility coming down the hill to the Beck crossing, it is causing motorists to take evasive action to avoid down and due to visibility coming down the hill to the Beck crossing, it is causing motorists to take evasive action to avoid down and due to visibility coming down the hill to the Beck crossing, it is causing motorists to take evasive action to avoid down and due to visibility coming down the hill to the Beck crossing, it is causing motorists to take evasive action to avoid down and due to visibility coming down the hill to the Beck crossing, it is causing motorists to take evasive action to avoid down and due to visibility coming down the hill to the Beck crossing action to avoid down and due to visibility coming down the hill to the Beck crossing action to avoid down and due to visibility coming down the hill to the Beck crossing action to avoid down action
				As the masterplan below states on 6.0 URBAN STRATEGY, 6.7 Parking, all houses have at least two parking spaces and there which JSW is. With this in mind could the council please follow their own guidelines and make sure nobody is parking on JS be done by placing double yellow lines on the road. I know it's not a permanent surface, but it would solve the problem un parking elsewhere.
				If the road is not yet adopted by the council, then the council needs to make the construction companies responsible and h don't wish to point it out, but residents on this estate are paying a very high rate of council tax and are not seeing much in
				I look forward to hearing from you in response.

ox below
blem for the Acklam area. Access to the
nhelpful phrase. I am unable to suggest an
and a second
nd am looking forward to seeing it progress
ith a massive pub chain and supermarket
Primary Road and has a max speed limit of
hout the through road aspect. This will
o start considering traffic calming measures
of JSW is already narrower than further
id collisions, especially at night.
ere is to be no parking on a Primary Road
n JSW before an accident occurs. This could
until it's adopted and get residents used to
d hold them to account for any failings. I
in return.

Name	Organisation (where applicable)	Agent	Organisation	SWWE - Please provide comment here:
Adrian				No road through Mandale!
Walker				I write to object to the Stainton Way Western Extension as in my view a Country Park and Spine Road are not compatible. existing residents and wildlife by the imposition of this new road.
				The 2014 infrastructure plan is well out of date and the exclusions are as significant as the non-delivered inclusions:
				https://www.middlesbrough.gov.uk/sites/default/files/PlanLib-Infrastructure_Delivery_Plan.pdf
				If the decision is made to approve the road in the face of strong public opposition, this should be limited to Local Traffic Opposition on Facebook by The Mayor:
				"to make this new country park possible a new road could be necessary and it would join Mandale Rd near the A19. The rand would have a speed limit of 20mph."
				I am unhappy at the idea of the road and think that having the road is NOT a price worth paying for the new facilities.
Alan jukes	Nhs			This plan should not go ahead, when it says a sustainable plan this is wrong on so many levels. The diverse ecosystems wit because of a road. I'm deeply saddened that despite the current climate of the planet we are considering destroying ecosy we are so important over other living creatures and plants. Probably because of money grabbing political ego driven peopl they own aims. This is another step towards the realisation that politics is corrupt and can't recognise that the world is cor and I hope one day the if this does get passed that the people who pass this think about the impact this will have
Alan Liddle	Stainton and Thornton Parish Council			The SWWE as outlined in the Masterplan has been shown to be an essential part of the proposed development and the th both north and south points is important. The idea of a loop road whereby all traffic comes into and out the proposed dev undue pressure on both the Low Lane/Acklam Road route into town OR the Low Lane/A174 route towards town and the A to support the housing development and not be used to try and take pressure off other roads including the A19. The road used freely as a bus route with cycle-ways linking to the existing network.
Alan Turley				Necessity: The development of a new spine road only becomes necessary if the additional phases of housing development adequately served by Jack Simon Way giving quick access to the A174 and A19 via Low Lane. The A174 junction of the A19 at peak times providing for free flow of traffic. The proposed new road will run almost parallel to the existing route and fr has been conducted on the likely congestion at the Mandale end, a route that is already congested at peak times. The prop alleviate the flow of traffic through existing routes such as the Oval, Trimdon Avenue and Acklam Road as many of the esta those routes.
				Road Safety: The existing portion of Jack Simon Way from the Low Lane roundabout to the junction of Hampstead Way ha the rear. As a result many residents park their vehicles along this stretch of road in some cases double parked. This makes either direction and presents a danger to the children in the area who are frequently playing in the vicinity. Their is no sco removing a footpath in front of the existing houses. To increase the volume of traffic and introduce busses to the route wi of risk to both drivers and pedestrians. The existing section of road is poorly lit which again adds to the level of risk during the hours of darkness.

e. I am concerned about the impact on the

Only with a speed limit of 20mph as per the

road would have traffic calming measures

within the green belt will be destroyed all osytems beyond humans. Why do we think ople who can't think beyond themselves and connected beyond human beings. So sad

through road allowing access and egress at evelopment at Jack Simon's Way will put e A19. The through route must only be used ad should be wide enough to allow it to be

ent are permitted. The current phases are 19 is controlled by automatic traffic signals from what I can see no impact assessment roposed new route will do nothing to estates children attend schools serviced by

has housing with only parking situated at es the road narrow for vehicles travelling in cope to widen this stretch of road without will only serve to increase the existing level

Name	Organisation (where applicable)	Agent	Organisation	SWWE - Please provide comment here:
Allison				Loop 1 road
Gibbons				
Amanda				I would prefer option 1, the link road. The mandale interchange is very congested now at peek periods and the proposed re-
Stevenson				appreciate that the A19 / A174 junction is also congested but the proposed road will not elevate the problem it will only mobility add add to the congestion, are these houses really necessary, not according to the NAO report of February 2019
Amy Lord				A loop road that does not exit at Mandale roundabout would be preferrable.
Andrea				there are plenty of areas within the town where new housing could be built other than on an already busy highway. The he
Spooner				prospective new residents should be considered. The extra pollution in a built up area is detrimental to the residents of Ac area which is highly popular with the residents of Middlesbrough should not be being considered to bring forward the Cou programme. Areas in the town should be regenerated to make them more acceptable for housing rather than them becom being built in this area is not in proportion to other surrounding areas and ruining the area and community that exists in Ac
Andy Brown				no new road!!
Andy Emerson				I object to the destruction of Mandale meadow by the proposed road. Private housing developers should provide access t farm land and this should have been arranged before houses were built.
angela barber				AS a resident of this area, I fear my house value will lower so close to this new road. There will be No where to walk my dog There would be Little or no space for children to play safety in area An area to exercise my self and enjoy picnics with the family Local wild life will loose there home and endangered species plants and animals will loose there environment Why should be suffer ill health because of further pollution We pay council tax for green space- will our council tax lower-expect not Increased noise during the day and night- lack of sleep and depression result All you want to do is provide new access road to the estate- why cannot they come around down downside and Acklam ro the new road will increase traffic into Middlesbrough through our area. I do not want or need the road as I do not drive- I doubt it will be included on the bus route, so it does me no good. In fact everything about it is BAD
Angela O'Byrne				Build the houses in the many available and much needed affordable housing areas. In today's world it is essential we have green space. You are destroying our children's legacy!!
Annmarie Barry				I do not support the building of the Mandale Meadow Spine Road.
Anthony O'Malley				I'd like the council to consider option to deter through traffic, the route should ideally be for people living on the estate, ra route'. Perhaps significant traffic calming measure can be considered and implemented from the outset; such as raised sec
Barbara Keville				The noise from the A19 is already unacceptable so any additional road running parallel only going to make that worse. Has guess not. Alternative could be a circular road back onto Low Lane.

d road will only add to the problem. I y move it. Building more houses will 19.

e health of the current residents and any Acklam and Middlesbrough. Another green council's wider housing development coming no go zones. The number of houses Acklam.

s to A19 / A174 by buying more private

road instead as always has happened. I feel

, rather than taxis or others using it as a 'rat sections, signalled crossing points etc

Has anyone carried out noise level studies? I

Name	Organisation (where applicable)	Agent	Organisation	SWWE - Please provide comment here:
Barry Jobson	South Tees Green Party			It is good to see from the updated consultation documents that a number of improvements to the proposed scheme that h previous plans. We thank the council for listening to the concerns of local residents and naturalists that, and welcome these
				Middlesbrough Council has previously stated that Stainton Way Extension/Jack Simon Way is considered vital to further de Middlesbrough. Development of this site will mean the immediate loss of farmland in Stainsby, and will have a knock-on ef borough. This will impact on the council's proposed Green Strategy, which includes locally grown food. South Tees Green Party stress that it is vital that land cleared in the centre of town, Middlehaven, as well as Whinney Bank any further loss of green field sites.
				Completing the Stainton Way Extension will create a bypass for the A174/A19, and will bring traffic from the housing in the development and country park. Traffic regularly builds up along Mandale Road all the way from the A19 Mandale Interchant A19/A66 interchange down to the A19/A174 Parkway Interchange. It is logical to expect the same levels of traffic build-up residents facing unacceptably high levels of stationary traffic at peak times, with associated noise and air pollution and the health.
				The original section of Jack Simon Way was not built to be an A-road, but rather an estate road, and as such is much narrow with properties with front doors facing directly onto the road, is alarming considering the volume of traffic expected to use out of their front doors onto the road. Thus, by extending this road, the council are creating a potential hazard to life.
Barry pinkney				No to road
Barry, Ann and Craig Pearson	Stainsby Hill Farm	Michael Mealing	Michael Mealing Planning	Having accepted the allocation of their land for housing development in the Housing Local Plan, my clients have no objection Way Western Extension. They would have preferred the new road to be located more to the east of their land ownership in majority of their holding for the purposes of continuing a viable farming operation. The line proposed for the new road will east, with the need to cross the road with agricultural machinery and livestock likely to present day-to-day problems. This will create problems for the managed retreat from agriculture and have an adverse impact on the generation of incom My clients are supportive of simultaneously extending the road from both the north and the south, in order to expedite ho during which they will have to manage already-increasing pressures on their farming operations from both trespass and co
Barry, Ann and Craig Pearson		Michael Mealing	Michael Mealing (Planning)	Having accepted the allocation of their land for housing development in the Housing Local Plan, my clients have no objective Way Western Extension. They would have preferred the new road to be located more to the east of their land ownership in majority of their holding for the purposes of continuing a viable farming operation. The line proposed for the new road will east, with the need to cross the road with agricultural machinery and livestock likely to present day-to-day problems. This will create problems for the managed retreat from agriculture and have an adverse impact on the generation of incom My clients are supportive of simultaneously extending the road from both the north and the south, in order to expedite ho during which they will have to manage already-increasing pressures on their farming operations from both trespass and co
bernard smith				if you do not build housing developments you do not need road

t have been incorporated since the lese improvements.

developments to the south of effect of farmland loss in the south of

nks and Grove Hill are developed before

the south of the borough through the hange to Acklam Road; and also from the up along this road, and will therefore leave heir impacts on both physical and mental

rower than the second phase. This, along use this route, as children could run straight

ction to the construction of the Stainton p in order to retain ready access to the will make it difficult to access land to the

ome from the farm.

housing delivery and reduce the timescale construction activities.

ction to the construction of the Stainton p in order to retain ready access to the will make it difficult to access land to the

ome from the farm.

housing delivery and reduce the timescale construction activities.

Name	Organisation (where applicable)	Agent	Organisation	SWWE - Please provide comment here:
Bethany Thatcher				As a resident of Jocelyn Way, I completely agree that there needs to be a link road joining to the North of the new propose have just the one entrance at Jack Simon Way for such a large scale development. The traffic will include not only residents existing development), but also visitors to the country park and other amenities. Given this, I believe that, as well as the en- there should be further roads linked to the existing housing estates to the east of the proposed development. This would n and the new Northern entrance. If there are no further entrances added, then I believe the roundabout at the Jack Simon V Simon Way road need to be looked at as the roundabout is unmarked and unsafe (people cut across the right hand lane we is already not wide enough at the entrance for the current traffic. The addition of the newly proposed housing development very busy road. This should certainly be limited to a 20mph zone. There are already issues with speeding on the estate and children, so it is important that speed is addressed.
Bev Thomas				Please don't build anything on Mandale Field - especially a road! We back onto this field & regularly walk our dogs there - I played on this field as a child before it was properly maintained! The traffic & noise pollution will be horrendous & the wildlife will suffer greatly! We currently have 2 foxes that visit our garden regularly, I hate the thought that all this will go! At the very least a loop road would be better than a spine road! Please give this some deep thought.

osed development. It would be ludicrous to nts to over 2000 houses (including the large entrance from the Mandale roundabout, d mean less traffic through Jack Simon Way n Way entrance and the beginning of Jack when in the left lane) and Jack Simon Way nent will mean Jack Simon Way becomes a nd there is a large number of young

- it's beautiful!

Name	Organisation (where applicable)	Agent	Organisation	SWWE - Please provide comment here:
Beverley cooper				I would like to cite my objection to the proposals for the meadow to be turned into a through road to service the estate i r is only being pursued due to financial penalties and the shall we say feathering of nest of a choosen few.
				The meadow is a place where people in the community can take their families and enjoy outside space which is few and fa
				The meadow houses a multitide of wildlife including owls ,wood peckers, foxes,hedgehogs and deer which again will have of danger or death due to the building of an unnecessary road.
				I live on the new estate and have had no issues getting on or off the estate, the new road will faciitiate a massive up stream traffic making the estate more dangerous for the growing families on this estate.
				There are no conjestion issues to contend with and if anything more will be created due to bottle necking, all you are doin else. The medow has been present for many hundreds of years with trees older than most of us put together and yet it so times of destruction of the planets eco system that protects us all. The meadow brings so much more to a community, mo serve in making some builders and councillors so more money and creating another hazard for the wider community.
				The only people who benefit from the proposal are the people involved in the building and proposal of it. I think it is an a allowed, especially now and the state of the planet. Outside spaces are important for the communitys mental health and for all. What would a road bring what people can get home quicker deliveries can save 10 minates on a journey wow th being able to see deer roaming wild , enjoying wild trees and flowers on a beautiful spring day, reasons for this road are to spouted when people want there banks filling with money.
				This meadow cannot be replaced or should it be especially not with a road. This proposal is a joke and it should stay just t for this road is far to great to even contemplate it.
				The real people who live in this area do not want this road nor do they need it. Lets hope some reason can be found and t
Brad Raistrick				This will ruin what is coming to be a really nice estate. I feel this 'country park' is a smoke screen for the awful idea of a the will drive house prices down and make traffic horrendous along the already narrow Jack Simon way (due to side of the road
				Shame we weren't told about this hideous idea when we purchased our property two years ago! If this and an even worse added we will be forced to move as it will ruin the appeal of the estate in our opinion.

i now live upon. I feel it is unnecessary and

far between.

ve to be pushed and moved or into the path

eam of lorries and wagons and none estate

bing is moving the problem somewhere t seems to hold no value even in current more so than and concrete created road to

n absolute tragedy that this would be nd wider to form a place social interaction thats truly amazing is it not.. never mind total crap and the same rubbish which is

t that and never come to pass. The sacrifice

I this plan be condemn to nothing.

through road right through the estate! This road parking).

se proposal I've heard of (a bus route) is

Name	Organisation (where applicable)	Agent	Organisation	SWWE - Please provide comment here:
Brian Casson				I object to the location of this road. It destroys a valuable green space used for many years by many generations of the Mid Not only that, the current mayor was elected on a platform of not destroying this exact green space.
Carly Jahangiry				As a resident directly impacted by the plans it's appalling the lies and mis-information which has been told to us. We haven't had a chance to protest or seen any objection letters around the area. It's disgusting when you have houses and land with derelict houses in areas in Middlesbrough, knock them down and start The whole of Middlesbrough is full of rough areas and it's due to building houses. Leave the free space and keep the nice re
Carol Newmarch				I suggest there is no road built, given we are in a climate crisis and need to look at alternative mode transport now, not sac
carole elizabeth mitchell				Due to the ecological impact of the proposed road, and the congestion at Mandale, I am against it A loop road is preferable
Charlotte McAdam				The access point at Mandale roundabout is not necessary. A loop can be created for the new development with the access the roundabout has already been developed, and access has been designed and approved. This has easy access to the A17 Mandale roundabout would significantly impact Mandale Meadow, the houses which back on to it, and all users of it. I wal road passing through, I would not feel safe doing so anymore with a road running through it/adjacent to it, regardless of it park" should not have a road running through the middle of it, impacting on wildlife, users of the area and residents alread limit was imposed, with traffic calming measures, this would not be sufficient. Hall Drive, for example, is 20mph will speed would be a danger to people trying to enjoy the "park".
Chris Brown				The road is essential to this project and it will elevate traffic issues through the Trimdon area. Looking forward to the development
Chris King				Access to a comprehensive set of estimated traffic flow data coupled with a set of street maps would facilitate the above, I information to provide an alternative access point. I know that once these plans have been formed they seem to acquire a sense of solidity, and we lose the possibility of look however, continually told how important agricultural land is, but I suspect it is easier to convert rich productive agricultural brown field sites. Pity.
Christine Cooper				Loop road through Stainsby Estate

Middlesbrough public.

art again don't ruin Acklams nice reputation. e reputation.

sacrifice further ancient green space

able

ess point being at Jack Simon Way, where A174 and A19 from here. The exit point on walk my dog on the meadow, and with the f its status as a "country park". A "country eady living nearby. Even if a 20mph speed eed bumps, yet no one ever does 20mph. It

e, but regretfully I don't have such

ooking for alternative sites. We are, ural land into housing than cleaning up

Name	Organisation (where applicable)	Agent	Organisation	SWWE - Please provide comment here:
Christine King				There should be NO road built that cuts through any of Mandale meadows or woods.
				(With reference to document 'Initial Option Assessment Report, dated 25th Jan 2021, Version 1.1, page 9 -10) The council have already reached their target for house building. The 2014 Local Plan is out of date and should be reviewed needed at this time in this area and in line with current findings on the real value of greenspaces and the irreversible harm more houses should be built in the areas of Coulby Newham and Stainsby which would result in no need for further road be option and would preserve the greenspace of Mandale. If it was deemed that Option 1 is not viable, then the Option 4a and Option 4b (connecting to Option 3) should be reconside meadows to be preserved.
				"Primary Road – Potential Expansion Position. An extension to the proposed road may be required to serve the site as a w boundary. This is subject to area Traffic assessments and consultations with Highways." (Stainsbymasterplan pdf – Chapte Middlesbrough Council's independent review did not include consultations with the Highways agency so further consultation options for the road, which need to be reconsidered when consultations with Highways are undertaken. Middlesbrough public into accepting the independent review (consisting of council officers) in stating that the road is 'necessary.' Further should result in considering all options that preserve natural greenspace and it should be in these consultations where it is 'required'. NO ROAD THROUGH MANDALE MEADOW/WOODS
Christine Ward				Option 1, the loop road, is a far preferable option.
Christopher Bieda				I do not object to the sighting of the road as it is required, however as a resident of a street that joins this road Jack Simon will need to be set at 20mph MAX. This road has residential frontage with no grass verge and on street parking only (no dricarriage way when people are parked and also is busy with pedestrians walking to school and shops.
Christopher Dean				I tried filling in the survey but web page inaccessible. I believe the road should go ahead to relieve congestion.
				Regards Parish Councillor Stainton & Thornton Christopher Dean
christopher Eddon				i do think that we should think again about trying to make the centre of middlesbrough the only place of work especially in and the amount of people who are now working from home, i used to travel out of middlesbrough up the A19 every day a traffic heading into the boro all the way up to the wynyard turn off and from what i gather its just as bad on the southern in which to clog up why dont we encourage more out of town eco friendly office blocks with added amenities for the local of these on stainsby field instead of yet more housing. ive also noticed that the car park on the east side of the A19 mandale roundabout was always full on a morning so if peopl work or getting the bus why dont we create a park and ride stop in this location and have routes going to the town and ma one north of the river tees.

ved and rewritten in light of what is actually rm caused by building on them. I believe no I building, Option 1 would then be the best

sidered as these will allow Mandale

- whole, accessing the site from its northern ter 7 Feb 21)
- ations will be necessary. There are other Borough Council is misleading the general ner consultations with Highways agency
- t is decided what is 'necessary' and

on Way) I would propose that the road limit driveways) The road is reduced to single

y in view of whats happening now with covid y and used to feel sorry for everyone stuck in n routes so instead of building more roads cal communities to use. you could biuld one

ople are parking there and then walking to maybe james cook and then create another

pplicable) Aiddlesbrou h Council		greenspace which is enjoyed by many.
		Yes all of the new estate should use Jack Simon Way and go out to the A19?parkway roundabout
		I believe the new proposed road from Stainton to Mandale roundabout, is a great idea The road will accept the excess tra access t A19 which is our main arterial road. Should the new road not be provided, It will cause a major traffic build up alor roundabout ,also further down Acklam road Acklam road would become The same as Marton road, The MARTON CRAW Eric Polano
		No road less houses, nobody can afford all these houses so why keep building them we need affordable housing built on b
		Simple NO HOUSES
		Why does it state for the country park to go ahead the new road needs to be there? The road that will run up through Mandale meadow will destroy existing nature reserves.
		I have great concern about the speed on the spine road at the moment.
		I live on Jack Simon Way, and with me working from home I can see the amount of traffic and the constant speeding up an
		We are in lockdown and we still have hundreds of vehicles everyday going up and down.
		The speeding on this road is really bad and it is only a matter of time before a kid is knocked over and killed.
		I have raised this with the Mayor and the council but they currently cannot do anything.
		The speed for this road should be cut to 20mph expecially when we have a school.
		There should be traffic calming measures in place all along the spine road as I fear this will end up a rat run when traffic is
		Please can you arrange to have this road monitored before you go ahead with any plans, because if someone is killed I will warned in advance by someone who is seeing these problems on a daily basis and will only get worse the bigger the schem
		Please try and put something in place now to get drivers used to the new limits or the country park will be ruined by exces

guidance on the value of green spaces and g would mean that the road wasn't required. 4a and 4b would be the then preferred

. You are about to take away a most valued

traffic from the Stainton area ,then allow it along Low Lane and at the Blue Bell AWL.. Thank you Best Regards ,, Councillor,

brown fields!

and down the road.

is heavy on the a19.

will keep this email as proof that you were eme gets.

cessive traffic and speeding.

Name	Organisation (where applicable)	Agent	Organisation	SWWE - Please provide comment here:
Darren Peters	N/A			We need access cycling route through the land for exercise
David John Parker	Stagecoach North East			We are supportive that the masterplan affords vehicular access at the northern and south-eastern extents of the development, we support the suggestion that the roundabout link at Mandale Road/ Levick Crescent is enlarged, and is up would also suggest that a similar methodology may well also be appropriate at the south-eastern corner of the development be expected that this will also require a strong degree of access/ egress.
Dawn Paton				I don't agree with the plan for a through road . It will impact on many people's mental health who use this green space for will kill off lots of wild life including animals plants and trees . It will cause chaos on the roads whilst under instruction and
Debbie Branson				I think this would be awful. This is one of the few places we can go with pets, children and grandchildren to see wildlife that miles. Why can't you use the loop route that has been suggested? It seems that you say you are interested in safeguarding nature and the positive effects it has on everyone but it that is jus I am disappointed in this action and would like you to re think
Deborah Vickers				I believe the new road through Mandale meadow will have a major detrimental effect on the already congested road the already devalued property and taken away significant green space for current residents resulting in additional pollution an
Denise Selway				WE say no to the Spin Road to Mandale Field.
ocinay				We need Green Space more than ever.
				Wildlife will suffer.
				We need this very important space.
				We say NO NO NO NO NO NO.
Dennis Mccabe				Having looked at the plan. I feel the road can be pushed towards the A19 and closer to Mandale Rd. By doing this it will reduce the amount of damage to the meadow, doing this it will retain some of the car park people use
Dylan Currey				The planned route for the road would be building on one of the few, public, freely accessible green spaces in/near Acklam, alternative, a road connection from the A19 to Low/Barwick Lane should be considered. This may help mitigate Thornaby/A1130, and would certainly be a preferable, and more beneficial alternative.

opment site. Given the scale of the upgraded to signalised traffic control. We ment at Jack Simon Way/ A1044, as it could

for walks, dog walking , seeing wild life . It nd afterwards .

that doesn't involve driving for miles and

just lip service

he private development of the area has and health risks

use when walking around the meadow.

am, which can be accessed on foot. As an by/Ingleby Barwick related congestion on the

Name	Organisation (where applicable)	Agent	Organisation	SWWE - Please provide comment here:
Edna Reddy				Re Mandale meadow and Stainsby housing development consultation I am very concerned that you need a computer in order to see what is planned. To respond to the plans you have to view them online and reply by email or print off a form or write a letter and post it, th owners of computers (and printers) and people who have an email account can be involved, The consultation is therefore available to only a selected group of residents, clearly this is unacceptable. I know under present restrictions it might be difficult to publicly display the plans , large scale, however if I can go to ASDA shelves there, I could go to the large open space in ,say, the Acklam Green Centre and easily see the plans there. Everyone able to see them and comment.
Edna Reddy				Instead of cutting out of the housing estate and across Mandale meadow the the spine road should loop back onto Low La
Eileen Liggitt				This area is a haven for both wildlife and people. By destroying this bit of nature in a high density populated area you are a houses and a road are going to deprive so many of a place that is a sanctuary for their mental health and well being. Conce areas which need it. Don't rip up more green spaces as there are very little left.
Emily quinnt				Don't build one. Why ruin our green space where we walk with our children and dog. Putting a road mixed in with a countr Children playing near moving vehicles? Dogs chasing balls and running through the trees? Someone is going to get killed.
				Why build a housing development near such little access roads? That's your fault for not thinking it through. Create access from the a19
Fay Dawson				I strongly object to the development of this land. Mandale Meadow and the rest of the land between Mandale Road and Ja for both families and animals. It is the only green space in the area for many families in Acklam/Brookfield. I no longer live meadow from Mandale Road car park through to Trimdon Ave and beyond. It's stunning at any time of year. A real gem be It's needed for recreation and well-being for both humans and animals. To build on this is irreversible and will not be forgo There must be suitable brownfield sites that can accommodate the housing that's allegedly required. The world has signific Plan was written in 2014. That's 7yrs ago. Surely the plan can be reviewed? Have all other options been considered and dis Deploying a one way system around Middlesbrough? (Eg Marton Road North bound only, Acklam Rd south bound only?) T destroying acres of treasured green space.
Francine Kenny				Yes to Country Park
Gemma				I only bought my house 2 years ago from Miller Homes. My house currently faces Jack Simon way and I am outraged that the road that stems from the motorway. We already have the a174 at the back of our houses causing pollution so why do we unnecessary traffic, noise, fumes right outside my house when I did not sign up for this. I also have a little boy who will be would happen, I really would not have bought this property as I am now worried about the air and pollution that he will be furious at this. If you plan to build the park, then why do we need a road coming all the way through? Can you not just hav roundabout? I don't see the need for a road which is parallel to the A19, this makes absolutely no sense to me at all. You a have just purchased these properties. A main road in front of my property is not what I signed up for. I wanted to live in a room and go, not a through road for the whole of Middlesbrough.

this means only the computer literate, the

DA and , socially distanced, peruse the ne whose environment is affected should e

Lane and access A19 from there.

e acting like a criminal. To have more ncentrate your house building in central

ntry park is asking for trouble.

d Jack Simon Way is an essential resource ve in Acklam but I still often walk the between the A19 and thousands of houses. rgotten or forgiven by future generations. hificantly changed since the Middlesbrough discounted? Widening the A174/A19? ) There has to be another way other than

t this road is going to made into a main ve need another? This is going to cause be two in June and if I'd have known this breathing in from this new road. I am ave the one entrance at mandale u are just causing upset to the residents who a nice quiet area where only residents

Name	Organisation (where applicable)	Agent	Organisation	SWWE - Please provide comment here:
Gemma				I only bought my house 2 years ago from Miller Homes. My house currently faces Jacksimon way and i am outraged that the that stems from the motorway. We already have the a174 at the back of our houses causing poltution so why do we need unncessary traffic, noise, fumes right outside my house when i did not sign up for this. I also have a little boy who will be twould happen, i really would not have bought this property as i am now worried about the air and polution that he will br furious at this. If you plan to build the park then why do we need a road coming all the way through? Can you not just have roundabout? i dont see the need for a road which is parallel to the A19, this makes absoltely no sense to me at all. You are have just purchased these properties. A main road infront of my property is not what i signed up for. I want to live in a nice and go, not a through road for the whole of Middlesbrough.
Gemma Thompson				A park is not needed. This development will ruin and disrupt natural wildlife, bring more pollution and road noise into the The meadows home a lot of natural wildlife and is already a beautiful walking route for residents and has been for years, w isn't needed, Middlesbrough already has plenty of parks in the area. We already have a lot of road noise from the A174 and surrounding due to all the new housing developments. If you then add to this issue. Why is the council insistent on building on this green space, try spending the money on improving the tow
Geoffrey Payne				Option 1 on the 2085-34 • Stainsby Link Road • Initial Option Assessment Report 25 January 2021 • Version 1.1 • Issue seems the best route to prevent adding to the congestion already faced on Levick Cre Crescent and Mandale Road are also school routes for pedestrians with no controlled road crossings.
georgina olsen				I am appalled to see the suggestions for what you have the nerve to call a masterplan /country park. How on earth can it is destroying the very nature of the word countryside. The destruction of wildlife habitat, the destroying of trees and plants, the few remaining green areas, where people can walk with families and their dogs. A promise was made to defend these the mayor, the representatives of the people. It is bad enough that you have crammed houses on to the surrounding areas, causing traffic congestion and overcrowding Trimdon avenue, is a serious accident waiting to happen. Then the brilliant idea is to build a spine road, and have the nerve difficult times, people need a sanctuary, and escape to walk safely with their families. This is nothing but an act of vandalis the area, if you do please contact me and tell me how it benefits you. Would it not be better to re-develop areas where y communities. I look forward to an early reply Regards Georgina
Gill Mollard				The SWWE is not necessary. The proposed housing developments need to be reviewed as they are not appropriate given t has a 10 year supply of available housing supply and alongside changes to policies the allocation is no longer required. The the site. Changes to policy and green aspirations render this road unnecessary. Simply because the road was considered no set of circumstances. it is not 2014 any more and the council should consider a change in direction. Especially the climate of green spaces'. Please take into full consideration the representation you have received from the Campaign for the Protection of Rural Eng Middlesbrough, which was written having taken advice from the Transport Action Network. The current road at Jack Simon should loop through the current housing. Further development should be halted at this site Coulby Newham and Nunthorpe. This would then not impact on infrastructure and Highways England would not have any

t this road is going to made into a main road red another? This is going to cause e two in June and if i'd have known this breathing in from this new road. I am ave the one entrance at mandale are just causing upset to the residents who nice quiet area where only residents come

ne area. (If the spine road is also built) s, why waste money on a development that

en build another road and park this will only town centre!

Crescent, Mandale Road and the A19. Levick

it be a country park, when you are hts, the devastation to the local people, of ese areas, from the so called councillors and

ng of schools. The school traffic problem on erve to call it a country park. In these alism and a crime. Do the proposers live in e you have torn down houses and destroyed

n the changing circumstances. The council 'he council would be justified in deallocating I necessary in 2014, that was a very different te declaration and ambition to 'protect

England and the open letter from Greenstuff

site and also at other greenfield sites in ny cause to disapprove.

Name	Organisation (where applicable)	Agent	Organisation	SWWE - Please provide comment here:
Gillian				Wold prefer option 1. Am worried about work being disruptive and wildlife being damaged.
Robins Glen Instone				How does a road through a new housing estate improve existing capacity issues on the A174/A19. Did someone really tak
				This is still close to my property so yes I am aggrieved!
Graeme Scurrah				I would like to object to any plans to build on stainsby meadow
Graham Hadfield				Andy Preston, in his Facebook post at https://www.facebook.com/permalink.php?story_fbid=2131098370354142&id=3 says that "The road would have a speed limit of 20mph" but in the FAQS document (https://www.middlesbrough.gov.uk/sites/default/files/Stainsby-masterpl an-FAQs-Feb21.pdf) it says "The speed limit on the Stainton Way Western Extension will be a maximum of 30 mph document (https://www.middlesbrough.gov.uk/sites/default/files/Stainsby-masterpl an-chapter-6.1-Feb21.pdf) on page 60 it repeats the 30mph maximum speed three times. Could you please clarify which limit is correct, 20 mph or 30 mph. Given the limited time available for responses to the consultation I would appreciate a timely reply to what should be a st I hope the commitment to taking notice of the consultation responses extends to not building a road across any of the pu
Graham Hadfield				We are informed, that the routing of the Stainton Way Western Extension (SWWE) can not be changed because it is set or identified as a critical part of the town?s future infrastructure. The 2014 Local Plan also requires that a new link road be created adjacent to Ormesby Beck between the B1380 Ladgate I Roundabout. I understand that the Ladgate to Longlands Link Road has since been cancelled (or is, at least, being considered for cancel anticipated improvements. Obviously, that indicates that the provisions of the 2014 Local Plan are not set in stone and can quite properly be changed What evidence does Middlesbrough Council have that the SWWE will deliver the improvements anticipated by its inclusion not fail to do so by simply shifting traffic pinch points from one part of the borough to another? Once again, given the limited time available for responses to the consultation I would appreciate a timely reply to what sh

C	be	low

ake time to write such nonsense?

....." and in Chapter6 of the main

straightforward question.

bublic land at all.

out clearly in the 2014 Local Plan, and is

e Lane and the A172/A1085 Longlands Road

cellation) as it will no longer deliver the

ed when circumstances change.

sion in the 2014 Local Plan and that it will

should be a straightforward question.

Name	Organisation (where applicable)	Agent	Organisation	SWWE - Please provide comment here:
Graham Hadfield				The statement "In this section of the form, should you wish to suggest an alternative road alignment that has not already b provide comments below." reads as "if you wish to object to the findings of the "small working group, comprising represen tough, we aren't interested.
				The only two options supported by the "small working group, comprising representatives of Middlesbrough Council" are th involve the destruction of Mandale Meadow, the destruction of mature woodland and the extensive culverting of Bluebell supposedly, ruled out).
				This indicates that , far from the position being "there's no plan to put a road in", the decision to destroy Mandale Meadov already been made by the "small working group, comprising representatives of Middlesbrough Council". That conclusion is reinforced by the Stakeholder Acceptance/Support statements in Appendix B of the Stainsby Link Road II
				are biased to support the options which align with the desire of the previous administration and officers to have not just an "A new link road that will run between A1130 Mandale Road and B1380 Low Lane, designed to relieve pressure on the A19 access to the Stainsby Housing site." (letter to Dixon's Bank residents from Rob Farnham, Principal Transport Planning Offic 20 mph estate access road but a Primary Route (as it is described in other documents) intended to route commuter traffic
				park. The fact that options 4A and 4B would involve high complexity and additional crossing of A19, together with new connection here not there. The developer could reasonable be expected to understand that when purchasing the land. It is not the fur destroy public amenities just to make the pursuit of profit by a private company easier.
Graham Hadfield				The Stainsby Link Road Initial Option Assessment Report completely ignores another option which would take advantage o could be linked into the road from Stainsby Hall farm across the A174 to meet the B1380 alongside The Sporting Lodge (ple not provide a connection to the A1130 but there is no need for one given that it is only an estate access road – unless, of co that will run between A1130 Mandale Road and B1380 Low Lane, designed to relieve pressure on the A19/A174 Parkway Ir agenda.

y been considered by the Council, please sentatives of Middlesbrough Council"

e the two presented in 2018, both of which ell Beck (something which was specifically,

dow to support a housing development has

d Initial Option Assessment Report which t an access road but a road designed to be A19/A174 Parkway Interchange and facilitate fficer, 18 December 2017) – i.e. not just a fic through a housing estate and country

ction into existing local network is neither function of Middlesbrough Council to

e of existing infrastructure. An access road please see attached illustration). It would f course, the aim to build "A new link road y Interchange " is still a main item on the

Name	Organisation (where applicable)	Agent	Organisation	SWWE - Please provide comment here:
Graham Hadfield				This is an addendum to my comments submitted on 5 February and 8 February. We are told (Facebook post https://www.facebook.com/antonyhighmiddlesbrough/posts/71559348915694) that officers and Executive Member for Regeneration that there are severe legal, control and financial implications for Middlesbrough SWWE through Mandale Meadow to meet the A1130 at the current car park (as opposed to using one of several alternati does not go ahead. We are told that that route was duly confirmed as necessary by the Planning Inspector as part of the p However, we also know that the Local Plan included a second road - a new link road from Ladgate Lane to Longlands Road approval of the Local Plan. As regards this second road we are also aware, from the Nunthorpe Infrastructure Document, that "the Ladgate to Longlands Link Road may no longer deliver the anticipated improvements and alternative colutions a
				that "the Ladgate to Longlands Link Road may no longer deliver the anticipated improvements and alternative solutions a This begs two questions: 1. If the Ladgate to Longlands Link Road "may no longer deliver the anticipated improvements" then exactly how is a 20 m to the 40 mph Stainton Way (running through a housing estate and country park) expected to deliver what it was suppose 2. How, exactly, can the Ladgate to Longlands Link Road (also identified as a critical part of the town's future infrastructur severe legal, control and financial implications for Middlesbrough Borough Council? Please note that I shall be looking for clear and complete answers to these fundamental questions in the final consultation
Graham Liggitt				There are other areas in the town more suitable for housing development and the proposed road would eliminate a area of destroyed in the process. The whole town and region needs a transport plan which looks at enhancing public transport and cycle lanes in order to rewould argue that the 2014 plan is already out of date and should be put aside and updated.
Graham Loughboroug h				Road must be 20mph with speed restrictions in place, speed islands/humps, zebra crossings and pelican crossings. Due to families in the area.
Hannah Wiley				I strongly object to the building of a spine road through Mandale Meadow. This is an area of natural beauty, of natural hal and not ploughing them down with roads and 'country Parks'. The countryside does not need to be landscaped into a 'cou stunt to make money.
Helen McGregor				A loop road into and out of Low Lane would be the only option I would consider. This would still allow traffic to circulate meadow and woods. The spine road would mean just 3 miles of less traffic on the A19 before rejoining it at Mandale roundabout. The resulting ecologically precious area despite promises of new trees, landscaping, etc.
Helen walton				The loop road
Hilary Morley		Hilary Morley	Resident	I don't know of an alternative, after all this isn't my job, but I do know that the area you are planning on destroying is performed only be put in place to cover up the fact you are planning on building so many houses and a horrendous road which will be
lan Etherington				I would prefer the road to cross the A19 to use the existing bridge and ""farm track"" route rather than going through the

rs have advised the Mayor, Deputy Mayor th Borough Council if the building of the ative routes for a housing estate access road) e process of getting the Local Plan approved. bad – which was equally fundamental to the t, written by Paul Clarke on 19th May 2020, are being considered."

mph max (or even 30 mph max) extension sed to?

ure) be cancelled without having the same

on report.

a of natural bearish significant wildlife being

reduce the amount of cars on the roads. I

to the high volume of traffic and you g

nabitat- we should be protecting such areas country park' to be beautiful; this is just a PR

te without disturbing our much-loved

ing effect would be destruction of an

erfect the way it is. A country Park would be a nightmare for the current residents.

ne meadow.

Name	Organisation (where applicable)	Agent	Organisation	SWWE - Please provide comment here:
lan Jasper				Definitely don't want the road running all the way through, the volume of traffic would be horrendous especially when you're trying to make a country park, the last thing in mind should be a road right in the middle, defeats the object if you ask me. Provide a route from both sides, but one that does not link them together would be much better in my opinion.
lan Marron				An alternative suggestion would be for a link road going from the housing development South over the A174 utilising the existing bridge from Standby hall farm to Stainton vale farm linking up with the B1380 (low lane) near the sporting lodge hotel. This would give access to A174 interchange at Stainton way and also an option of going through Thornaby via the A1045 past Teesside industrial estate. This would ease an already congested Mandale interchange.
lan McCann				I note with extreme and increasing concern the plans for a proposed spine road bisecting the safe, peaceful, healing, natural environment and ecological habitat of the Mandale Meadow/Field.
				I understand the 1,760 new houses proposed are projected to create some 12,000 daily car movements. The wildlife living in, moving around, and passing through this currently totally safe area will cross the road frequently, so it is inevitable that thousands of mammals and amphibians, and likely millions of insects will be killed every year by the traffic using the proposed spine road. Of course, the houses and increased local activity will also hugely reduce the natural habitat for wildlife and flora. The result will be a local ecological disaster.
				Perhaps, even more importantly, this spine road will result in the loss of the quiet, peaceful, healing space enjoyed by many local residents, including those who daily walk their dogs, enjoy family bonding time and the opportunities to introduce their children and grandchildren to nature but also all local residents who either regularly or infrequently, for reasons of their wellbeing, mental health and physical health, need to enjoy the space, nature and quietness afforded by this area, to escape the pressures, noise and speed of modern urban life, and all without needing to use a car they may not have. Of course, taking a car, if one is available, to a distant location for peace and healing is counter productive, costly, adds traffic and pollution to our environment, and increases the pressure on the places they would drive to, devaluing those areas for the people who are currently recreating there. Many simply do not have access to a vehicle and certainly not regularly so they will be denied the benefits currently afforded by Mandale Meadow/Field and beyond.
				Then there is the matter of the likely increase in new housing, which developers generally manage to add to agreed developments, which is typically in the order of 20%, so the numbers of houses, new people and traffic movements would all increase pro rata. Thus the traffic movements might well exceed 15,000 every day.
				The huge amount of additional traffic will of course add to the above ecological carnage but also increase the pressures on the existing roads in Acklam, Thornaby and surrounding areas and the residents in these other areas deserve consideration, too. This development, if it goes ahead as MBC seems to wish, will increase pollution in the area, especially as these journeys will typically be short, cold engine journeys, which are always very highly polluting.
				Consequently, we would loose air improving green spaces and gain air polluting houses and slow local traffic, increased vehicle movements around Acklam, and all the extra noise that these vehicles will generate. This combination will add to the urban blight that many currently are struggling with, putting increased pressure on the local mental health services and more importantly reducing the quality of life for all the local people, who bought or rent homes in Acklam because it is as it is, provisioned with green spaces, period character and a generally pleasant small town vibe. Massive increases in traffic density will also have a serious impact of safety as accidents will also increase on the busier roads around the area. Existing property values will very likely be adversely affected by the increased supply of houses, the deterioration of the quality of Acklam life, as outlined above, in a town that has an ageing population, and an outflow of people due to BREXIT, the chronic decline in traditional employment, the better employment and life chances offered by almost every other city and town in the country drawing all our best young adults away, including the non local graduates leaving our universities with their new qualifications. I also note that the number of people who it is likely will live in about 2000 new houses will be more than the current population of Acklam. This would be a massive change.
				It has been noticed that our elected politicians started out with a very secretive process to realize earlier plans and having been outed, are now having to be rather more open, and responsive, in fear of their seats no doubt, although frankly, one is now naturally very suspicious of their every move, after their underhand and

Name	Organisation (where applicable)	Agent	Organisation	SWWE - Please provide comment here:
				utterly arrogant earlier behavior. The reality is many residents even in Acklam are still not aware of what the council is pro really affect the residents of Acklam, not so much the wider population of Middlesbrough. So, only the opinions of the few value and currency. My point is, in a town the size of Middlesbrough the number of complaints and letters expressing cone modest. However, I am certain, relative to the small number of Acklam residents who have found out about this proposed urban creep that one day may very well progress towards and across Mandale Meadow/Field, the number of outraged res undoubtedly be very high.
				So what are the alternatives? 1, MBC should forget the whole thing. This would be by far the best plan. After all, the fields were gifted to the local peopl the development flies in the face of the spirit of the benefactor's intentions and agreed permissions, which prohibited buil 2, Failing the morally correct cancelation of the development, the loop road option at least avoids the irreversible damage significantly reduces the risk of future creeping development along the spine road across Mandale Meadow/Field. It is only residents of a new development should be in their community and not ruin the environment for others who do not live the in many ways outlined above, as a result of their development and their roads.
lan Rogers				The road should be as shown in option 1, a loop, as the purchasers of houses on the new development were lead to believ back as there is no requirement for this amount of additional housing to be built on a greenfield site. The council's preferred option goes through Mandale Common, land which was bequeathed to the residents, has been en to several endangered species of flowers, insects and animals. Yet the council seems set to disregard its commitment to the mature meadow with a sterile 'country park' meets its obligations!
Ina Tullo				Loop rd through Stainsby estate
J M Lomas				I support the present consultation plan providing that the primary road exiting at Mandale is kept as the present infrastruct plus others to the south of Middlesbrough. I also support the development of a new primary school from the beginning of the development as other schools in this ar capacity.
Jack				Forget any new roads, you jokers need to sort your current roads out. Marton Rd and Stainton Way are an absolute disgra
Jacqueline Jones				This is the only obvious road alignment. The road is necessary as the scheme is already being built and the traffic can not al on low lane A174/A19 interchange. There is already an increase of traffic coming through the residential estate in Brookfie
Jacqueline Young				It also states in the report that highways department have yet to be consulted, therefore, how can the council and architer the correct one. The only solution is no road through Mandale Meadows or the woods, no road through the car park. Gre road
James Gott				What is needed is a loop road, and not a road going throught Mandale fields. Such destruction of green space that is vital to wildlife and local people should be the last thing offered as a solution.
james wilson				i would like to express my serious concern's over the proposed loss of such a huge swathe of green belt land plus don't the controlled pedestrian crossng at mandale road about 50 yard;s from the roundabout getting acklam grange pupil.s at this problem;s than there already is especially at school time.which coincide with the morning rush hour going to work traffic.
jamie barber				option 1. mandale roundabout is congested enough as is. it does not need an extra road on it as well.

proposing to do. And these changes only ew informed Acklam residents have any oncern that MBC receives may seem ed spine road development, and the likely residents and complaint letters will

ople in the trust of the council, forever. And ouilding on our recreational land. ge to Mandale Meadow/Field and only right that the roads needed by the there, do not want it, and frankly will suffer

eve. The development should be scaled

enjoyed by many local residents and is home the environment and think that replacing a

ructure cannot support this development

area would appear to be at or close to

grace

t all be funneled to a bottle neck pinch point field

tetcs know if the proposed solution to to Greenspace should not be destroyed for a

t think you have noticed the zebra(lollipop) is point will cause even more traffic ic.

Name	Organisation (where applicable)	Agent	Organisation	SWWE - Please provide comment here:
Jamie Killington				As a local resident I am very concerned about the future development. Acklam has very little green space as it is; with avenue of Trees being the only outlier, (Mill Hill also potentially being fence In a time where people need outdoor space for physical and mental health I feel the decision to build on Mandale meadow I understand money needs to be made as funding is very low, but this could have many knock on affects.
Janet Jackson	South Tees Hospitals NHS Trust ( Radiographe r)			I have no objection to the overall plan as detailed in the assorted supplied documentation apart from the selection of Opti road. My reasons for this are: This routing, from when it crosses the beck into Mandale Meadow, will effectively cut the meadow area into 2 sections. T environment for both people, animals and wildlife, especially given the amount of traffic anticipated and which has raised extension road. A 30mph speed limit also seems entirely inappropriate for a road passing through an area of recreational this is acceptable at all. The sizing of the road and associated pathways and cycle tracks will make significant impact on to the visual appearance o pollution levels for the existing houses which back onto the Meadow, already suffering significantly from the noise from er users of this particular area for recreational purposes. There is significant destruction of numerous large trees in the construction of this road. This will be detrimental to the app and pollutants from the A19 road traffic, and absorption of water from the surrounding land. Whilst this area may not be during the wetter weather this area becomes very quickly soaked, being the lowest lying land at this point and this will be of further housing on the adjoining farmland. Removal of the tree cover and their effect on stabilising the water table will many years for the proposed planting to have anywhere near the effectiveness of these trees creating additional problems water. I feel the impact of this has been underestimated by the current surveys, not done during the wetter months. The options is not considered as appropriate due to the increase of noise impact on the new housing development. This consi developments in term of the selection of Option 3. The connection of the road at the Mandale Roundabout, already a busy roundabout, and its proximity to the main rounda more problems than it resolves. At peak times there are already tailbacks of stafing traffic through parkland and away from a centres of population. I so the kes taibla
Janet Johnson				I wrote yesterday to make clear my objections to a spine road being built across Mandale meadow. I want to add to that - choice. Please make a note that I chose option 1- The loop road and not the spine road that will destroy my favourite most

nced/sold off in the future). lows is pretty tone deaf.

ption 3 as the preferred route for the link

This nullifies the ideology of a safe park ed the need for the construction of an al green space/parkland. I do not feel that

of this area, increasing road noise and existing local roads and the A19, and also

appearance of the area, absorption of noise be deemed as at great risk from flooding, be further exacerbated by the development vill add to this problem. It will take very ms of flooding due to standing surface here is also a comment for why one of the nsideration should also apply to the existing

dabout for connection to the A19 will create andale Road. With further usage being A19, increasing the likelihood of accident to traffic which would adequately an existing designated A route round the

y without further road divisions, for its bus and will ultimately damage irreparably ed an area of meadowland for minimal

and more appropriate in the long term. of traffic management but because it is the ments associated with this proposed route.

t - the option of a loop road is my preferred ost beautiful green space.

Name	Organisation (where applicable)	Agent	Organisation	SWWE - Please provide comment here:
Janet Johnson				I strongly object to the spine road's planned route. It will cause too much congestion at the entry point of the roundabout. It will create more problems than it solves! The road is so close to my home that the noise, congestion and unhealthy emissions will be unbearable. It will de value my property as it's killing me. As I expressed before -the land it will destroy is so beautiful and home to many creatures , some of which are protected as well as lots of plants -some rare! This piece of land has been a safe haven for so many in this area Always and especially important during this covid pandemic. To lose access to this amazing space would be criminal. Why destroy something so beautiful? How can destroying a whole area that provides beautiful walks that are good to improve physical and mental health be justified. Surely road access can be found elsewhere! When I bought my house I bought it because I was assured that this land could never be built on! I am a foster Carer. Some of the children I care for have never been able to access areas like this. The joy and freedom they get from this wonderful space is healing for them and far more valuable than money!! I often have Mums and babies in my care that have mental health. During this Covid pandemic this green space has been a life saving space for so many people to come enjoy the peace and tranquility at a time when the world is in turmoil. We need this space- not more roads, houses and developments. This area is priceless!! Please don't ruin it and destroy our lives , the animals habitats and the beauty of the trees and flowers that are saving our planet. Do not build the spine road here!
Janet Johnson				I have no suggestions for alternate route but strongly object to the spine road planned route. It will cause too much congestion and the road is so close to my home the noise will be unbearable. My main complaint that I expressed before is the land it will destroy is so beautiful and home to many creatures some protected and lots of plants. This piece of land has been a safe haven for some many in this area during covid and to lose access to this amazing space would be criminal. When I bought my house I bought it because I was assured that this land could never be built on!
janice slater				Why are two exit/entrances neccesary? The route into the estate from low lane via jack simon way is perfectly adequate for a circular route from all parts of this new estate. As this estate is designed to be a country park housing estate, with the traffic calming in place a circular route is by far the safest and less likely to be the cause of "rat runs" and health problems. A number of small foot bridges for pedestrians and bicycles from the new estate over blue bell beck to Mandale and existing neighbouring estates would be adequate to allow healthier forms of travel in and out of the estate reducing travel time but without the knock on effect of extra road use. Estate traffic is one thingBut when opening up this estate to an easement road there will always be the additional "cut through" traffic from the new stainton housing estate and further afield. This "so called" "country park" housing estate is pictured as a safe and healthy area to bring up children and to have families visit and enjoy with an easement road 1 find it very hard to picture the tranquility and healthy status that is suggested. At the end of 2020 (16th December 2020) a coroner ruled that ELLA KISSI- DEBRAH DIED DUE TO AIR POLLUTION EXPOSURE; this is the first case in history to actually have this on their death certificate. This case was in the press during 2013/14 and the recent coroners report has sparked talks on the neccesity for traffic reductions in and around childrens play areas and living areas. Surely with new builds for family homes and playing areas these factors should take priority over everything else. No matter what the developers or council state at the time of the planning we all know only too well how things change as years progress. Traffic calming methods can be removed because of any number of "problems" and then the Easement road takes on a different format. Ingleby Barwicks new estate commenced its building with promises of a number of "Village Green" aspects around the estates the

Name	Organisation (where applicable)	Agent	Organisation	SWWE - Please provide comment here:
Janice Slater				You state that the highways are at some point to be consulted on this plan Yet in this plan it states that the highways state that the SWWE and LLLR are fundamental to the plan If this is the case then when and how were the highways consulted to make this statement and why are we being informer Please ensure this why is answered when the consultation finishes I await your response to this and my many other queries Addendum number 2
Jennifer A Alderson				To have road on the opposite side of a19, where their is an existing minor road in place.
Jennifer Jones				This spine road will be used as a rat run and alternative to the A19. Their is absolutely no need for this road to connect righ to flow right through from one end to the other. Jack Simon Way is already a very busy road with cars parked on both sides the speed of cars is already a major issue on the estate. Simply putting signs with a 20mph up will not work!
Jenny McCullagh				Declaring that the meadow and green space is being preserved but building a road through the middle of it is a complete co some grass and trees alongside what will be an extremely busy road, and just like Ingleby Barwick and other areas, these so enjoyable to use.
Jess Brown				Why is the road necessary? Why are there roundabouts? This implies future plans to add more roads. How will you protect the building of the road?
Jill Hadfield				The statement "In this section of the form, should you wish to suggest an alternative road alignment that has not already b provide comments below." reads as "if you wish to object to the findings of the "small working group, comprising represer tough, we aren't interested. The only two options supported by the "small working group, comprising representatives of Middlesbrough Council" are th involve the destruction of Mandale Meadow, the destruction of mature woodland and the extensive culverting of Bluebell supposedly, ruled out). This indicates that , far from the position being "there's no plan to put a road in", the decision to destroy Mandale Meadow already been made by the "small working group, comprising representatives of Middlesbrough Council". That conclusion is reinforced by the Stakeholder Acceptance/Support statements in Appendix B of the Stainsby Link Road II are biased to support the options which align with the desire of the previous administration and officers to have not just ar "A new link road that will run between A1130 Mandale Road and B1380 Low Lane, designed to relieve pressure on the A19 access to the Stainsby Housing site." (letter to Dixon's Bank residents from Rob Farnham, Principal Transport Planning Offic 20 mph estate access road but a Primary Route (as it is described in other documents) intended to route commuter traffic 1 park. The fact that options 4A and 4B would involve high complexity and additional crossing of A19, together with new connection here not there. The developer could reasonably be expected to understand that when purchasing the land. It is not the fun destroy public amenities just to make the pursuit of profit by a private company easier.

#### ( below

ned that they haven't yet been consulted.

ght through to Mandale. It does not need les that creates bottle necks in places and

e contradiction. The 'country park' is just so called green spaces are neither safe nor

ect the habitats that will be destroyed by

y been considered by the Council, please sentatives of Middlesbrough Council"

the two presented in 2018, both of which ell Beck (something which was specifically,

ow to support a housing development has

d Initial Option Assessment Report which an access road but a road designed to be 19/A174 Parkway Interchange and facilitate ficer, 18 December 2017) – i.e. not just a ic through a housing estate and country

tion into existing local network is neither unction of Middlesbrough Council to

Name	Organisation (where applicable)	Agent	Organisation	SWWE - Please provide comment here:
Joan Pollak				Although the country park plan has some merit, now that there will no longer be any building on Mandale meadow, I was proposal for a road running through the country park. We live very close to a major junction on the A 19 and we are alread coming from it. Any further increase to that level as well as increased pollution levels would be totally unacceptable. The A 1130 in Middlesbrough is already often congested and thousands of extra vehicles per day would massively increase I thought that a country park was to promote physical and mental health as well as being good for the environment but trate allow it to have green flag status. It is important that there should be access for the whole community, including cyclists, dog walkers, runners, walking grout the disabled and I feel that there should be a cycle path separated from pedestrians for safety for the vulnerable. There we built here. Although the residents in the new homes will need to get on the road network, I feel that insufficient consideration has be on the development, as only a small group was involved in the decision. Option 1 is likely to be more than adequate as the
				on Low Lane. This would be my own preferred option and would be by far the cheapest and most popular. Option 4 b cou would involve Stockton council but it could be worth pursuing if it is deemed essential to join the A 1130. This option woul advantage of giving an alternative way to the A 66 for westward travel avoiding the A 19 and A 66 junction. I feel that many of the traffic problems encountered in this area arise from a lack of crossings over the river Tees. The A 19 which can be accessible with any size vehicle to the main road system. This is something which affects the whole Tees valle
Joanne Coe				The road should exit at Low Lane and loop back round. A loop road is a very clear alternative to destroying the green space infrastructure is already in place for a loop road at the point of Low Lane. This can then Service the new estate WITHOUT
John				No issue on the road layout
John Baines				A link is needed from the new development onto the nearby A19
John campbell				Their existing access via the new roundabout/traffic light system at the west end of low lane is only lightly used and the ex would suffice. This exit gives them direct access to the A174 for travel north or south. Another alternative would be to co lodge) of the A174 with an access bridge over the A174 into the new estate which would give them two exits from their es south journeys and leave the meadow as it is.

as horrified and disappointed at the eady affected day and night by the noise

ease this.

traffic running through it would be unlikely

oups , children of all ages , older people and would be room for this if a road was not

been given to the other options for roads here are already traffic lights at the junction could be seriously considered even though it ould be more costly but would have the

19 is the first crossing inland from the coast illey as well as the wider region.

ace through Mandale Meadow. Most of the JT destroying the meadow.

extra traffic when new housing is built construct the road down the side (sporting estate and easier access for both north and

Name	Organisation (where applicable)	Agent	Organisation	SWWE - Please provide comment here:
John David Duffy				I am a member of the following groups on Facebook: Greenstuff Middlesbrough Greenstuff Middlesbrough & Beyond Friends of Mandale I reason I joined these groups was due to information provided to me, of which I now can see provides a biases viewpoint. provide information through this consultation based on untruths and having not read the information provided by the Cou consultations, you need to take a view from both sides. In an ideal world, no one would want the road to travel through Mandale Meadow, but it is clear that the Council have liste assessed alternative solutions. I personally, having read the information provided also agree that the road is required. If I was selfish, I would here say "NO ROAD THROUGH MANDALE". But people need to see the bigger picture. If the road is don't change the way in which local councils are funded, and the council cant increase its council tax base in the south of tl council going to fund the delivery of services such as Adult Social Care, Children Service, Bin Collections. God forbid people any service in the future and the council are bankrupt because the voices of the few who shouted the loudest have their w To answer the question, no I cant think of an alternative that would not have serious financial consequences. I believe the options available.

nt. I am concerned that people might ouncil. When replying to such istened to concerns raised, and have d is not delivered, Central Government f the town, then how on earth are the ople who oppose the road need to access way. he council have considered all the viable

Name	Organisation	Agent	Organisation	SWWE - Please provide comment here:
	(where applicable)			
John Moses				Notwithstanding your considered improvements to your previous plans, and regardless of sustainability issues, any development on this site will:
				a) lead to traffic congestion at commuting times in Mandale Road at the A19 Mandale interchange, which you cannot circumvented because of the A19 roundabou and dual carriageway
				b) likewise in Brookfield congestion at some point is inevitable because the area you want to develop is surrounded by roads and housing that will lead to Acklam Road or Low Lane (two very busy roads) and the A174 is busy and leads onto Low Lane at the site of already newly built housing (which has already created extra traffic flow on Low Lane) and is a possible junction with your proposed development.
				c) will still destroy some or quite possibly all the natural wildlife habitat and the ancient woodland that currently exists on the proposed site
				d) remove much of the the only 'air-lungs' of the Acklam area which would be a travesty since the area is mostly a mass of housing as it is and is hemmed-in by major roads (A19 A174)
				e) build on land which is prone to flood and will be damp to build housing on since it is 50 feet lower than existing housing on and at level which is about the same as that of the old Tees river, which used to run not far from here (and I feel sure this will increase building costs)
				f) in effect, remove a barrier between existing housing and the air pollution from the A19 the new housing being much closer to the air-pollution from the A19
				g) will inevitably increase the volume of traffic in the Acklam and Brookfield and Trimdon Road areas in general, which already are very busy
				h) will still reduce the area available for recreation, particularly for dog walkers - who have increased considerably during lock-down and are now quite sizeable and use the whole area of suggested development more regularly than ever.
				I am surprised there is a demand for this extra housing. Since so much has been developed in the area (from Acklam through Brookfield and into Stainton) over the last 6 years. In addition, you are already due to build new housing at Hemlington/ Marton /Coulby Newham.
				And why is the council so intent on developing this area when the council had promised that the area would remain a green belt in the town?
				I can't help but imagine with this proposed development being so unpopular in the locality that the town councillors will bear the blame and the brunt of any fall- out from going ahead with such development.
				It seems unwise to me no matter how much money the council can make from this development to jeopardise the remaining good will between voters and the council.
				The council need to think again on the idea of housing and development here. There needs to be some land left for future generations to enjoy in the area.
				Otherwise residents in the Acklam/ Brookfield area will have to drive to the North York moors or Redcar to appreciate space and fresh air which is not what is wanted in terms of Carbon foot print for Teesside and the UK. (In fact the whole development would not help our Carbon footprint from any inception it may have onward.)

Name	Organisation (where applicable)	Agent	Organisation	SWWE - Please provide comment here:
john moses				Notwithstanding your considered improvements to your previous plans, and regardless of sustainability issues, any development on this site will:
				a) lead to traffic congestion at commuting times in Mandale Road at the A19 Mandale interchange, which you cannot circumvented because of the A19 roundabout and dual carriageway
				b) likewise in Brookfield congestion at some point is inevitable because the area you want to develop is surrounded by roads and housing that will lead to Acklam Road or Low Lane (two very busy roads) and the A174 is busy and leads onto Low Lane at the site of already newly built housing (which has already created extra traffic flow on Low Lane) and is a possible junction with your proposed development.
				c) will still destroy some or quite possibly all the natural wildlife habitat and the ancient woodland that currently exists on the proposed site
				d) remove much of the the only 'air-lungs' of the Acklam area which would be a travesty since the area is mostly a mass of housing as it is and is hemmed-in by major roads (A19 A174)
				e) build on land which is prone to flood and will be damp to build housing on since it is 50 feet lower than existing housing on and at level which is about the same as that of the old Tees river, which used to run not far from here (and I feel sure this will increase building costs)
				f) in effect, remove a barrier between existing housing and the air pollution from the A19 the new housing being much closer to the air-pollution from the A19
				g) will inevitably increase the volume of traffic in the Acklam and Brookfield and Trimdon Road areas in general, which already are very busy
				h) will still reduce the area available for recreation, particularly for dog walkers - who have increased considerably during lock-down and are now quite sizeable and use the whole area of suggested development more regularly than ever.
				I am surprised there is a demand for this extra housing. Since so much has been developed in the area (from Acklam through Brookfield and into Stainton) over the last 6 years. In addition, you are already due to build new housing at Hemlington/ Marton /Coulby Newham.
				And why is the council so intent on developing this area when the council had promised that the area would remain a green belt in the town?
				I can't help but imagine with this proposed development being so unpopular in the locality that the town councillors will bear the blame and the brunt of any fall- out from going ahead with such development.
				It seems unwise to me no matter how much money the council can make from this development to jeopardise the remaining good will between voters and the council.
				The council need to think again on the idea of housing and development here. There needs to be some land left for future generations to enjoy in the area.
				Otherwise residents in the Acklam/ Brookfield area will have to drive to the North York moors or Redcar to appreciate space and fresh air which is not what is wanted in terms of Carbon foot print for Teesside and the UK. (In fact the whole development would not help our Carbon footprint from any inception it may have onward.)

Name	Organisation (where applicable)	Agent	Organisation	SWWE - Please provide comment here:
				Regards John Moses 10 Cranford Gardens Acklam TS5 8AQ. John.Moses2@btinternet.com

Name	Organisation (where applicable)	Agent	Organisation	SWWE - Please provide comment here:
John Roebuck	Middlesbrou gh Alternative Planning Partnership			MAPP does not support the proposal for Stainsby country park and masterplan as it stands. The removal of housing from was undertaken to fulfil promises to protect green infrastructure. However, it is still unclear whether the spine road's prin development by providing two separate access points, or to relieve pressure on the A19 / A174 junction. Clarity on this mas spine road, if this is to go ahead
	(MAPP)			MAPP welcomes proposals from local community groups to further address environmental issues at Stainsby, e.g., a. To consider what additional features could be incorporated into the design of the road and supporting infrastructure, to the Mandale Meadow and northern access point
				b. Include measures to improve air quality, reduce noise pollution and any other relevant climate change requirements as c. Council to spell out how it will meet Government emissions targets, by 2035
				d. Consider weight limits and ensure HGVs use the Strategic Route Network, other than essential vehicles requiring access refuse collection etc
				e. Applying the Council's draft GBI strategic intentions to the Stainsby development
				f. Speed limits, particularly in relation to the proposed school, where other parts of the area have 20mph speed limits imp
				The Council is recommended to undertake the following actions and re-assess the requirements for a Country Park and Ma
				<ol> <li>Traffic issues need to be fully addressed in an open and transparent manner:</li> <li>a. acknowledge that the Arup study upon which Policy H21 is based, is vastly out of date (Appendix 1)</li> <li>b. use a new strategic transport model, approved by the Department of Transport and TVCA</li> </ol>
				c. produce relevant, up to date modelling information, particularly changes in demographics across the Tees Valley, using projections (2020 based projections are scheduled to be released in March 2021) d. address junction issues at the A19/A174 and A19/A1130
				e. in co-operation with Stockton Council, in light of their potential housing and commercial developments, e.g., Little Malt f. take account of the lack of progress in developing the Longlands – Prissick link road and Nunthorpe Grange park and ride g. consideration of public transport subsidies, more cycle ways and bike storage in line with the priorities identified in the Plan
				<ol> <li>Housing numbers for Stainsby should be re-assessed, with revised numbers produced for:</li> <li>Option 1 loop road</li> </ol>
				<ul> <li>b. Stainsby site, if the Council is unable to identify alternative mitigations for the Longlands – Prissick link road</li> <li>c. Impact on housing numbers of the Council decision to protect Mandale Meadow</li> </ul>
				<ol> <li>Develop a full business case, producing a cost benefit analysis of each of the four road options, together with the primar a. Full financial costs, in both capital and revenue terms, together with associated funding streams</li> <li>Provide evidence of viability / affordability of each of the options for respective developers of the site and the Council a</li> </ol>
				4. The initial stretch of the Jack Simon Way does not appear to be fit for purpose as a spine road, given that the access has volume of traffic that a spine road may attract. Council should address:
				<ul> <li>a. Modifications to the initial stretch of Jack Simon Way in line with those identified for the north access, as a minimum</li> <li>b. Extending the strategic cycle path to the entrance to Jack Simon Way from Low Lane</li> <li>c. Further environmental improvements to protect the public health of residents of Jack Simon Way</li> </ul>
JohnBage				I fully support the master plan, Particulary the construction of the spine relief road. It is the only solution to traffic problem adjacent areas

m the Stainsby North site, by the Council, rimary function is to support the housing matter, would help in the design of the

to minimise the environmental impact at

as set by the Government

ess to the housing development e.g. buses,

nposed

Masterplan:

ng latest official ONS population and housing

altby Farm ide ne Middlesbrough Local Implementation

nary school and local centre

I and any other funding partners

has not been planned to deal with the

ems that will be created for Brookfield and

Name	Organisation (where applicable)	Agent	Organisation	SWWE - Please provide comment here:
Judith Harbron				No development
Judith Maunder	Friends of Mandale, Greenstuff, resident very local to Mandale Meadow			There is an area of scrub land beside the A19, next to the pavement but inside the green space which could serve as a road were used to level the area. This would take the spine road much closer to the A19 with a right hand turn to exit at the rou
Judith Smith				I do not usually get involved with comments about planning proposals but must say I am really concerned about the one co Enough will have been written about the green concerns by people who know better and more than I, so I will not repeat t My point is that it occurs to me that the easier you make it for us motorists to move around an area, the less likely you are transport. More regular, convenient and cheaper public transport should be provided as an alternative to roads, down wh roads in the 'boro regardless of the allotted speed limits. Or maybe provide a car share area so that people can 'double up' vehicles on the roads. Do not give motorists more roads. Do not damage a beautiful, peaceful area and replace it with noise, fumes and dangerou That is all. I do not have time, or need, to complete the rest of this form. I have had my say. I hope you will consider it.

bad if all the excavated spoil from building roundabout next to the car park

concerning the spine road.

t them.

are to get us to use a different method of which drivers will speed, as they do down all up' and help to reduce the number of

ous vehicles.

Name	Organisation (where applicable)	Agent	Organisation	SWWE - Please provide comment here:
Julia Povey				There should be NO road built that cuts through any of Mandale meadows or woods.
				(With reference to document 'Initial Option Assessment Report, dated 25th Jan 2021, Version 1.1, page 9 -10) The council have already reached their target for house building. The 2014 Local Plan is out of date and should be reviewed needed at this time in this area and in line with current findings on the real value of greenspaces and the irreversible harn more houses should be built in the areas of Coulby Newham and Stainsby which would result in no need for further road I option and would preserve the greenspace of Mandale. If it was deemed that Option 1 is not viable, then the Option 4a and Option 4b (connecting to Option 3) should be reconsid meadows to be preserved.
				"Primary Road – Potential Expansion Position. An extension to the proposed road may be required to serve the site as a w boundary. This is subject to area Traffic assessments and consultations with Highways." (Stainsbymasterplan pdf – Chapte Middlesbrough Council's independent review did not include consultations with the Highways agency so further consultat options for the road, which need to be reconsidered when consultations with Highways are undertaken. Middlesbrough B public into accepting the independent review (consisting of council officers) in stating that the road is 'necessary.' Further should result in considering all options that preserve natural greenspace and it should be in these consultations where it is 'required'. We can't control what happens on privately owNO ROAD THROUGH MANDALE MEADOW/WOODS
				The natural greenspace of Mandale meadows and woods should be preserved. The natural habitats it provides and the flor replaced by the proposed so-called 'country park'. Having looked in detail at the plans for the country park, it will in no wa town park, with numerous paths and cycle paths cutting through small patches of small, mown green patches of grass. An sustain the wildlife that exists now in natural meadow land. Newly planted small trees cannot compensate for the loss of s provide. In the current climate and the knowledge we now have about creating an imbalance in our ecosystems, it is unact these natural habitats only to make way for housing and roads, when there are alternative solutions. The increased traffic caused by the proposed road will bring further air pollution and noise pollution. The council should b quality of lives of the residents by reducing air and noise pollution. Air pollution can cause people to suffer from a range of exacerbate the conditions of people who already suffer from such conditions. The council have a responsibility for the we residents of the town – our children. The death of the 9 year girl in London, whose death was found to be caused by air po- finding alternative solutions to new roads that would certainly create more air pollution. The speed limit on the proposed road will be exceeded by drivers (as all other speed limits on roads are) and the speed the safe place for children to play and people to exercise their dogs. The planned 'quiet areas' will never provide the peace and tranquility and consequently the benefits to mental health that meadows can. The current pandemic should have taught us all that these spaces are more important than ever for our hear The area of Mandale meadows is publicly owned; it belongs to the people of Middlesbrough. A deed of covenant, given in always be able to enjoy its beauty and the creatures that depend on it for their habitat should always be able to do so. Th able to continue to enjoy a natural greenspace with their children an
				We can't control what happens on privately owned land but there should be NO ROAD THROUGH MANDALE MEADOW/WOODS.
Julie Riley				NO ROAD THROUGH MANDALE MEADOW
Julie-Anne Stephenson				Save the green space. Please don't destroy the natural habitats of so many wild animals and birds. There are plenty of othe space which is enjoyed by so many. Our family have spent so much time here.
Kabaser Ajaib				I would strongly advise to reconsider a through road from mandate meadows

wed and rewritten in light of what is actually rm caused by building on them. I believe no d building, Option 1 would then be the best

sidered as these will allow Mandale

- whole, accessing the site from its northern ter 7 Feb 21)
- ations will be necessary. There are other Borough Council is misleading the general ner consultations with Highways agency t is decided what is 'necessary' and

flora and fauna that exist there cannot be way be a 'country' park : its design shows a Any manufactured open spaces will not of semi-mature trees and the habitats they bacceptable and unforgivable to destroy

be aiming to improve air quality and the e of respiratory problems and can welfare of its residents and the future pollution, should move all councils into

that traffic will travel at will not create a

- hat a natural, open greenspace like the nealth and well-being.
- in perpetuity, should mean that we will The children of Middlesbrough should be de parks like Albert Park and other similar experience and enjoy!

ther spaces to built, why take away this

Name	Organisation (where applicable)	Agent	Organisation	SWWE - Please provide comment here:
Kabaser	Retailing	Kabaser	Retailing	No road at all because of noise pollution due to A19
Ajaib		Ajaib		Also cause asthma COPD. Already busy due to school next to it Red and orange listed endangered species and destruction of trees we want 0 carbon emissions not more this encourages
Karen Watson				Regarding Mandale Meadows, it won't make it better by putting a slip road in ,
Kate Bowe				I do not have a degree in Town Planning or in Civil Engineering. I disagree with a new road being built through one of the I have in Acklam. The documents published by the Council show that the plan to put a road through the meadow is fait accord scenario possible. This plan fails to take into account of the local residents. My objection is that any road is a road, it does not matter how prettily it is dressed up on your brochure. the road will have calming measures. The road on which I live has a 20 mile an hour limit which is never observed. If the plan is to alleviate traffic and take if off of Acklam Road then surely putting a road back to the A174 would be a much
Kathryn Elms				I believe there should be an option of a look road that will not cause the destruction of an established meadow. I appreciat being built, on what little green fields we have left here, there needs to be some form of infrastructure however to destroy also appreciate the offer of a country park but we already have one! It's seems crazy to destroy one natural meadow only years to mature and get established! At what cost? A great cost financially and a great cost to the environment. Please, ple action is taken. Once it's been destroyed we will never get it back.

es more cars.

ne last little areas of greenspace that we accompli for the reason that it is the best

ave 30 mile an hour speed limit with traffic

uch better option.

ciate that with all the 1000's of extra houses croy this meadow would be a sacrilege. I can aly to build another which will take years and please consider an alternative before any

Name	Organisation (where applicable)	Agent	Organisation	SWWE - Please provide comment here:
Keith Russell				Any road required to service the new housing on private land should not be routed to the detriment of current public open space especially one that is highly used and valued by residents both locally and from wider areas.
				Back in 2014 the local plan consultation was poor, the impact/intention of the road was massively under emphasized. The people of Middlesbrough are now being robbed of a highly valued greenspace because of poor decisions made in 2013/14 on the back of lacklustre and poor consultation. A consultation that MBC are seemingly unwilling to provide details on.
				Suggestion; Present to the public the evidence that the information used as part of the 2014 'consultation' was accessible, transparent and informative. Present the evidence that notices/advertising of the consultation captured the areas that would be the impacted by the road because it is clear to me neither happened. Therefore a consultation just around the road should be brought forward. This time done properly with full transparency on the size, scale, impact and honest reasoning for and against so the people of Middlesbrough have a fair chance of making an informed contribution which clearly wasn't the case in 2013/14.
				Since 2018, when the true intentions of 'access' 'relief' 'spine' road became public knowledge MBC has received thousands of objections against the development of Mandale Meadow public open space for both houses and a ROAD. Public sentiment against this road is so strong that objections have made on at least 4 separate occasions over a period of nearly 4 years. Despite this MBC proceeded to remove protective covenants from the land title without consultation.
				Suggestion; Explain to the public why the protective covenants have been removed from the land title without consultation and after receiving hundreds if not thousands of letters objecting to the proposed appropriation and disposal of Mandale Meadow.
				Other major questions remain unanswered. The inevitable increase of air and noise pollution the road will bring, especially to those living in close proximity along Heythrop Drive, Farley Drive and surround roads who already suffer high levels of noise and air pollution from the A19.
				Suggestion; Carry out a noise and air pollution study from the east boundary of Mandale Meadow, release the findings to the the public, be honest are they already a concern even without the new road?
				Best outcome for residents, limit the number of houses to be built on the private land, limit the number to suit the existing road infrastructure, loop the road withir the the new estate at the very least bring forward a consultation just on the road so people have a fair chance of understanding the impact and providing an informed response.
Keith Young				NO ROAD THROUGH MANDLE MEADOWS/WOODS. Please refer to document "Initial Option Assessment Report, dated 25th January 2021, Version 1.1, Page 9 and 10 and reconsider Options 4a and 4b or option 3 connecting to option 4b these are suitable for the purpose of this housing estate and will protect Mandale as a whole. Option 1 if no further houses will be built. As the councils independent review did not include consultation with the Highways agency then consultation at this time is pointless as further consultation would be needed, evidence as per doc Stainsbymasterplan-chapter-7-Feb21 pdf whereby it states : "Primary Road - Potential Expansion Position. An extension to the proposed road may be required to serve the site as a whole, accessing the site from it's Northern boundary. This is subject to area Traffic assessments and consultation with Highways.
				Therefore I conclude there are other options for the road, highways need to be consulted, the consultation documents are not saying this road is required, its a" may be" and not "necessary" as per MBC statement above which is misleading the general public into accepting the independent review which consisted of MBC council officers, is there a document on this independent review which needs to be provided. NO ROAD THROUGH MANDALE MEADOWS/WOODS.

Name	Organisation (where applicable)	Agent	Organisation	SWWE - Please provide comment here:
Kelly kitchen				1. Through road without jack simmons way up to and including mandale roundabout. Cause a major traffic issue as anti so
				Parking will be an issue as jack simmons way already is.
				Dog poo - already a major issue.
				Jack simmons way - no speed limits cars dlong 50mph plus at times.
Kevin Allgood				The road cannot go across mandate meadow or near to blue bell beck. The road is not required or wanted.
Kirk Trainor				Ensure adequate traffic management to prevent this becoming a bypass to the a174 junction and a disruption to local resi
Laura Hutchinson				This is absolutely ridiculous. People walk around bluebell beck all the time. This is an excuse to build a giant housing estate handle this. It is a stupid idea. Rethink it.
Laura McGregor				I would suggest scrapping the entrance to the north of the scheme through Madale Meadow and look into a road that ent south of the site - one from Phase 1 as currently shown, and another in a different location to the south of the developme A174 to the west of Phase 1. I feel strongly that the road going through Mandale Meadow will be a determent to all who libiodiversity and wildlife.
Lauren Teate				This road should be a loop road around the estate and not a spine road that will be used as a rat run. We already have too Middlesbrough. We are supposed to be aiming for net zero carbon and encouraging more cars to use the roads is not goin your green plan!
Leah Davey				The SWWE is NOT necessary. The proposed housing developments need to be reviewed as they are not appropriate given has a 10 year supply of available housing supply and alongside changes to policies the allocation is no longer required. The the site. Changes to policy and green aspirations render this road unnecessary. Simply because the road was considered no set of circumstances. it is not 2014 any more and the council should consider a change in direction. Especially your climate green spaces'. Please take into full consideration the representation you have received from CPRE and the open letter from Greenstuff M The current road at Jack Simon should loop through the current housing. Further development should be halted at this site Newham and Nunthorpe. This would then not impact on infrastructure and Highways England would not disapprove.
Leigh Martin Sayers				This housing allocation is not necessary and should stop. New roads generate traffic. Continuing to build new roads to accommodate anticipated extra traffic is unsustainable in ter and unsustainable in practical terms in a town the size of Middlesbrough. In the early 1990's transport planners at Clevela planned to introduce a new light rail system similar to other major conurbations (which have been very successful in those not forthcoming the strategy switched to "green" bus corridors. Here we are 30 years later and the local Council puts forw precious green area of the town so that residents to the south of the town can "cut the corner off" when heading into tow should be 100% focussed on getting people around without the use of cars or, at least, with reduced dependency on cars. of the SWWE because it will destroy a valuable green space, much loved by local residents as a precious and important pla exacerbate traffic and traffic-related impacts on the environment and quality of life in the longer term.

social behavour.

#### esidents

ate. The infrastructure cannot currently

enters the site at different locations to the nent - creating a loop. Perhaps from the o live in the area, notwithstanding the

oo many cars using the roads in bing to do that. This road flies in the face of

en the changing circumstances. The council The council would be justified in deallocating I necessary in 2014, that was a very different ate declaration and ambition to 'protect

f Middlesbrough. site and other greenfield sites in Coulby

terms of the local and global environment eland County Council recognized this and ose areas). When government funding was rward a plan to build a road through a own via the A19. I contend that the strategy rs. I STRONGLY OBJECT to the construction place and because it will prolong and

Name	Organisation (where applicable)	Agent	Organisation	SWWE - Please provide comment here:
Liam Harris				As a horticultural professional it is plain to see that Middlesbrough council do not have the capability to manage a country experience or knowledge anymore, this is evident by the way in which the remaining green areas are managed, pruning is wrong time of year, the standard of grass cutting and weed control is appalling, Albert park is a prime example of this, a o go to ruin, poor grass cutting, poor pruning, large empty beds, masses of littler and dead plant material. Adequately managed dedicated team of around 10 full time horticulturalists. The notion that you can manage a 300 tree orchard is a pipe dream be aware that this is a full time, skilled job (pruning, management of pests and diseases, ensuring correct plant nutrition, I to be carried out correctly will be a large expense. There's no mention of the intended size/age of new plant materials, for need to be using trees 4-7 years old and shrubs 2-3 years old. There's no mention of where the plant material will be source plant material be imported at huge environmental and monetary expense? The artists impressions are deceiving to the gei (30+ years old), and manicured areas which are unseen even in areas such as around the cenotaph. The costs involved in t legal costs of removing the developers from the land and cause a large imbalance to an already delicate ecosystem. It appears that this has been designed to get the residents of Middlesbrough on your side and allow builders to profit with regards to the road, a new road is simply not required, I live on the estate and if I'm heading north, why would I choose 20 within 3 minutes? If I'm heading south the road is of no use to me. The roundabout at Mandale is already an extremely bu junction will compound this problem. If you truly feel the need to add a road spend the money wasted on the country park A19 to avoid causing more upset to the already dwindling areas of natural land around Middlesbrough.
Linda Barker				The SWWE is absolutely NOT necessary. It may have been deemed as such once but is not any more. It needs further cons The proposed housing developments need to be reviewed as they are not appropriate given the changing circumstances. T available housing supply and alongside changes to policies the allocation is no longer required. The council would be justif policy and green aspirations render this road unnecessary. Simply because the road was considered necessary in 2014, that circumstances. It is not 2014 any more and the council should consider a change in direction. Especially your climate decla spaces'. Please take into full consideration the representation you have received from CPRE and the open letter from Greenstuff M The current road at Jack Simon should loop through the current housing. Further development should be halted at this site Newham and Nunthorpe. This would then not impact on infrastructure and Highways England would not disapprove.
Linda Hyde				I am not sure there is another way unless the road could have access directly onto the A19
Linda Hyde				Leading the road directly on to the A19
Linda Jowers				I think if thete has to be a road through it should be as near to the A19 as possible, so as to keep as much wild life and peo

try park. They have no real horticulture is all carried out incorrectly and at the a once prestigious area that has been left to naging an area this size will require a am, anyone with industry knowledge would n, harvesting, weed control ect.) and for this for something of this scale to work you will urced from, will local growers be used or will general public as they show mature trees n this project will significantly outweigh the

thout resistance from the residents. With 20-30mph roads when I can be on the A19 busy roundabout and adding another ark and add a bridge and roundabout to the

nsultation.

The council has a 10 year supply of tified in deallocating the site. Changes to hat was a very different set of laration and ambition to 'protect green

Middlesbrough. ite and other greenfield sites in Coulby

eople safe,

Name	Organisation (where applicable)	Agent	Organisation	
Linda Whitwell				I wish to object most strongly to the destruction of the above Meadow planned by yourselves under the development namission of the last open spaces available to the people of Acklam and is vital to the survival of the diminishing wildlife, floration is not acceptable, it does not belong to the council, they are mere custodians, and destroying it would not benefit the local
				Green spaces in Middlesbrough are disappearing at an alarming rate. Places for children to play and run are virtually non e play on the streets and roads which is dangerous. The Bluebell meadow also provides space for water to drain following he light pollution would also be unacceptable. The possibility of more traffic converging on Mandale road or roundabout is veralready at breaking point, to add any more is negligent and could make the council liable if any accidents occur as a result of dangers of air pollution last year when a young girl died due to pollution from cars. Creating a road or buildings which cou and a school will be detrimental to health. This proposed project would cause anger and distrust in an already shaky relating politicians and the general public who pay their salaries.
				I was extremely surprised and disappointed to learn that the council had persisted with these unwanted and unecessary pl road on this important green space. Have you learned nothing from this pandemic? The availability of outdoor space is no estates should be built if they do not include vital green belts, parks, trees and wide open spaces surrounding them for peo pandemic has spread faster in built up areas. People have had to travel in cars to exercise in other counties. The councillo hang their heads in shame. You are not putting your people first. There is plenty of 'brown' land around the town to deve essential housing for those wishing to rent from housing associations, however, the planned buildings were not what peop the town centre where terraced housing has been knocked down which could provide affordable housing. To wilfully dest space in Acklam is disgraceful. You have already decimated the rest of the green belt . I do not agree to you damaging any to re-think your plans. The value of houses will drop and working rate payers will be forced leave the area which will result
Linthorpe/Ac klam Resident				IT AINT HAPPENING
Lynn Blagg				No road and no housing
Lynne Smith				This is one of the only areas of natural beauty remaining in Middlesbrough, used by many families for exercise regularly. The criminal, and it would completely ruin the area for the many residents.
Lynne woodward				We were promised we would not have this road and we will fight it all the way the pond was constructed when wildlife wa newts and other endangered inhabitants
M jordan				SWWE will cause traffic problems at the Mandale end, which already backed up at rush hour. It will increase the already unacceptable level of noise for all those who already live there. It will be a 'rat - run' through this proposed 'country park'
Malcolm Chilvers				It has been stated numerous times that this road is to help alleviate congestion on Marton and Acklam Roads, if that is not only required for the new housing proposed in item a) above. Item b) obviously has a plan behind it which the council are in putting the infrastructure in for future developments along this green belt. There is already severe congestion at the round more traffic into it.

ame of Stainsby country park. This meadow ra and fauna. Building anything on this land cal people in anyway.

n existent resulting in them being forced to g heavy rain or snow. The extra noise and very worrying. The volume of traffic is It of this. We were all made aware of the build increase vehicle usage close to housing ationship between elected councillors,

plans to build buildings of any sort and a now more important than ever. No housing people to exercise, relax and de-stress. This illors and MPs in Middlesbrough should velop. St Hildas could have provided ople wanted to live in. There are plots in estroy the one remaining piece of green my part of the Bluebell meadow. You need ult in less income for the council long term.

To run a road through it would be

was transferred from side of a19 and has

ot the case, as presented here then it is e not telling us. Is this merely a case of indabouts at Mandale end and this will feed

Name	Organisation (where applicable)	Agent	Organisation	SWWE - Please provide comment here:
Malcolm Watson				<ul> <li>I have nothing against a road per-se. But I do have strong objections to the creation of a rat-run. The idea that the solution carriageway is to build a road though a housing development frankly beggars belief. I am told that there are expected to be road"/"relief road" or whatever you want to call it. I am not a traffic-management engineer but I have spent time in a lot o from the pollution and simple danger to life of allowing that much traffic in a residential area, I cannot see how the Manda with that volume of traffic in addition to that which currently exists on that roundabout.</li> <li>I assume that there has been a traffic management/flow report/projection done for that roundabout and for the short stree part of the Stainsby design but I cannot see how it can be made to work - it seems to me that:</li> <li>12000 cars a day is, say, 6000 in each direction</li> <li>most of the traffic will occur in, say, 12 hours ( 7am -7pm ), an average of 500 an hour with some lows and a couple of ru</li> <li>for simplicity let's say that rush-hour peaks at 600 cars an hour ( which is on the low side, I am sure )</li> <li>at rush-hour 10 cars a minute will be trying to exit onto Mandale roundabout, which I believe is going to have traffic light a the other end of Mandale Road ( the Coronation corner ) with a stopwatch and see the amber to Acklam Road through to red on Mandale Road ) and in that time an average of 9 vehicles from 1 lane managed to Mandale roundabout will have four ( busy ) access roads which suggests that the cycle for each access will have to be sin until green appears again. In those 90 seconds 15 cars will have arrived but only 9 are able to go, and while those 9 are goi the queue. So the next time it is green there are 21 waiting to go. And the next time there are 32 etc etc</li> <li>if pedestrian signals are added to any of those lights that will, of course, make it even worse</li> <li>traffic backing-up to the A19 roundabout, preventing vehicles entering the Mandale roundabout, will also</li></ul>

on to congestion on a 3-lane dual be 12,000 cars using the "spine of traffic queues over the years and, apart dale roundabout can be designed to cope tretch to the Mandale/A19 roundabout as rush-hours hts installed hat the lights' cycle is about 30 seconds ( to cross the lights similar i.e. a total of one and a half minutes going another 5 have arrived at the back of he problem of queues anuary 2021 ) . However, there has tension of Stainton Way which is 40mph. ne road does not later get "upgraded" to hat it had been sent to "others in the

Name	Organisation (where applicable)	Agent	Organisation	SWWE - Please provide comment here:
Malcolm Watson				I have nothing against a road per-se. But I do have strong objections to the creation of a rat-run. The idea that the solution carriageway is to build a road though a housing development frankly beggars belief. I am told that there are expected to b road"/"relief road" or whatever you want to call it. I am not a traffic-management engineer but I have spent time in a lot o from the pollution and simple danger to life of allowing that much traffic in a residential area, I cannot see how the Manda with that volume of traffic in addition to that which currently exists on that roundabout.
				I assume that there has been a traffic management/flow report/projection done for that roundabout and for the short str part of the Stainsby design - is it in the public domain, and how do I get to see a copy as it seems to me that:
			<ul> <li>12000 cars a day is say 6000 in each direction</li> <li>most of the traffic will occur in, say, 12 hours (7am -7pm), an average of 500 an hour with some lows and a couple of</li> <li>for simplicity let's say that rush-hour peaks at 600 cars an hour (which is on the low side, I am sure)</li> <li>at rush-hour 10 cars a minute will be trying to exit onto Mandale roundabout, which I believe is going to have traffic light a the other end of Mandale Road (the Coronation corner) with a stopwatch and see to cycle is about 30 seconds (amber to Acklam Road through to red on Mandale Road) and in that time an average of 9 vehi lights</li> <li>Mandale roundabout will have four (busy) access roads which suggests that the cycle for each access will have to be s until green appears again. In those 90 seconds 15 cars will have arrived but only 9 are able to go, and while those 9 are go the queue. So the next time it is green there are 21 waiting to go. And the next time there are 32 etc etc</li> <li>if pedestrian signals are added to any of those lights that will, of course, make it even worse</li> <li>traffic backing-up to the A19 roundabout, preventing vehicles entering the Mandale roundabout, will also exacerbate t</li> </ul> The Mayor has said that the road "would have traffic calming measures and would have a speed limit of 20mph" (31st Jar apparently been a response to an online question to which the answer was that it will be 30mph. It is, we are told, an exter Why is the Mayor trying to tell us there will be a low speed limit and what safeguards are there in place to ensure that the to 40mph to accommodate the Stainton Way traffic volumes ?	
Margaret Elliot				Instead of joining up with Mandale Road, connect to A19 roundabout without crossing the A19 first and control with traff
Margaret Jackson				A lot has changed since 2014. Before proceeding with Stainton Way Western Extension has any consideration been given awareness of the need for urgent response to climate change and the pandemic, which was not foreseen in 2019 let alone maybe that this is no longer needed.
Mark Dent				Mandale Meadow is a haven for wildlife, such as roe deer, frogs and birds, highlighted by the useful Middlesbrough Coun beautiful green area. Any building work through this green corridor would destroy the habitats of the animals, only to be developments which we see right across the council area. I believe the council should concentrate on addressing some of the eyesore areas of the town (e.g. Gresham) where devel years without any apparent progress, rather than destroying natural areas which are enjoyed by many dog walkers familie air and exercise. Please reconsider your proposals and review your decision to destroy the area with more identikit housin
Mark McCardle				The proposed spine road is far too close to the site of scientific interest, and will cause considerable congestion at Mandal Trimdon Avenue. The road alignment needs to be changed considerably and exit the estate further down onto the A19 Southbound.

ion to congestion on a 3-lane dual b be 12,000 cars using the "spine t of traffic queues over the years and, apart ndale roundabout can be designed to cope stretch to the Mandale/A19 roundabout as of rush-hours lights installed e that the lights' chicles from 1 lane managed to cross the similar i.e. a total of one and a half minutes going another 5 have arrived at the back of the problem of queues lanuary 2021 ) . However, there has stension of Stainton Way which is 40mph. he road does not not later get "upgraded" affic lights. n to a review of it's necessity? A greater one 2014, have changed people's priorities. It uncil information board installed in this e replaced by more 'toytown' house velopment has been promised for numerous ilies and residents looking to get some fresh sing developments. ale road and therefore Acklam road and

Name	Organisation (where applicable)	Agent	Organisation	SWWE - Please provide comment here:
Mark Warman				I understand that there is some opposition to the joining of the spine road in the development with the Mandale roundab would seem that if there was no connection at this point, traffic would have a much extended route to leave the development particularly for those living at the North end. This would increase the carbon footprint of the vehicles using the development the Southern portion of Acklam Road. It is possible that the inconvenience would deter some people from living there. The doubt if there was no connection at Mandale roundabout.
Martin deacy				Option 1
Martin deacy				There is no need for this road and houses .bthe green belt is more important . Increase public transport and cycle lanes and think long term about reducing carbon emissions
Martin Hammond				The link road will sever the Bluebell Beck corridor, an area so well used and valued by local people. Adding some greenspa the damage this does.
Martin Sheffield				We support the Stainsby spine road improvement.
Martyn ROSE				Middlesbrough is well-served with housing, and has lots of brownfield space waiting for redevelopment. It's a terrible idea in the face of present-day sustainability efforts
Matthew Doyle				Loop road around mandale meadow. Or repurpose old ultiity Road which runs along a19 and widen the small bridge would at mandale and steer all traffic. With out the need to impact the meadow at all.
Matthew rowe	Community champs Middlesbrou gh			I'm in full support of the master plan, no objections from me
Michael Starford				I am concerned about the "streamlined" link road adding to congestion at both the Mandale Interchange roundabouts. Th Middlesbrough (also main hospital route) and also Thornaby. This will increase tail backs on Mandale road that block exit f The residents of Heythrop drive Estate have had noise and pollution introduced since the A19 construction but the Woodl attenuated this. The proposed road/cycleway bisects the Meadow/woodlands in an obtrusive way and brings the extra traffic very near the Middlesborough have been held at one end access (ie Trimdon Ave) we would ask, that if 2 end road access is desirable, ca boundary and take a more angular course up along side the A1130 verge to the corner of the present car park? This way t safety of pedestrians/dogs in the recreation area. (My comment under section 8 contain a different view on road alignment)
Michelle Hedger				The loop road option.
				No road through Mandale Meadow. Use the loop road option. If a road needs to be there make it a narrower road of 20m huge 30mph road planned. They can play now in the meadow. They will be hit by a car in this 'country park'.
Mike Conyard				Do not build on this land. This is much needed green space. There are no parks in this area and nowhere for people to wal lives. I find it disgusting that you propose to build on this beautiful piece of land. Also, who wants to live right next to the A nothing The land is also a buffer zone from the A19 to the residents of Heythrop Drive and beyond.

about. Having looked at the proposals it pment and access the rest of Teesside, ment and increase the load on Low Lane and The viability of the development could be in

pace within the development won't mitigate

dea to develop on greenfield land and flies

uld still allow the access to the roundabout

This affects traffic to/from central it from Heythrop drive Estate. odlands part of Mandale meadow have

the housing. Whilst most developments in , can the road be routed along side the A19 y the road could be better screened for the

mph. My children cannot play near the

valk, kids to play and people to live their e A19? These house will be worth literally

Name	Organisation (where applicable)	Agent	Organisation	SWWE - Please provide comment here:
Mike Thomas				I pick a loop road. No building of any kind on Mandale field . This proposed development is basically saying Middlesbrough doesn't care about the environment or its residents opinions and is putting money first
Mike Turley				All green spaces should be protected, there is no need to put a road through the meadowlands. Please listen to the local prevercise and mental well being.
Miller Homes and Avant Homes	Miller Homes and Avant Homes	Mr Neil Morton	Savills	<ul> <li>Miller and Avant ('our clients') are generally satisfied with the proposed road alignment as it relates to their land interests the southern ownership as shown on the plan on p.15 of the masterplan. On this, the owners have requested that the plan masterplan to remove personalised reference to family names).</li> <li>We agree with the Council that the SWWE serves not only the Stainsby development but also provides strategic mitigation development programme.</li> <li>The timely delivery of the SWWE is therefore of paramount importance. In this regard, the 2014 Housing Local Plan require (Policy H5(d)).</li> <li>Against this, the northward construction of the SWWE from the A1044 has already commenced which has been facilitated M/FP/0572/11/P (Bellway Homes) and 17/0045/FUL (Miller and Story Homes). Indeed, the Stainsby allocation is currently south and the SWWE has already been constructed to the northern boundary of 17/0045/FUL awaiting connection to the r turn, our Clients intend to imminently submit a pre-application enquiry on the remaining southern ownership land with a v 2021. That planning application would deliver a further northward stretch of the SWWE to facilitate connection to the Pea the SWWE could be continued through to complete the connection to Mandale Road in the north.</li> <li>It is understood that the Council intends to submit its own planning application for the SWWE and deliver the full connection strategic importance of the SWWE we would like to see this planning application come forward at the earliest possible opposed of the strategic importance of the SWWE we would like to see this planning application come forward at the earliest possible opposed to the strategic importance of the SWWE we would like to see this planning application come forward at the earliest possible opposed to the planning application come forward at the earliest possible opposed to the planning application come forward at the earliest possible opposed topposed to the supposed to the set this planning appli</li></ul>
Mr Neville stubbs				Not to use Mandel roundabout, it is already busy in is current layout never mind another 1600 houses using this roundabo We MUST use another route
Mr Pattison				I have great concern about the speed on the spine road at the moment. I live on Jack Simon Way, and with me working from home I can see the amount of traffic and the constant speeding up an We are in lockdown and we still have hundreds of vehicles everyday going up and down. The speeding on this road is really bad and it is only a matter of time before a kid is knocked over and killed. I have raised this with the Mayor and the council but they currently cannot do anything. The speed for this road should be cut to 20mph expecially when we have a school. There should be traffic calming measures in place all along the spine road as I fear this will end up a rat run when traffic is I Please can you arrange to have this road monitored before you go ahead with any plans, because if someone is killed I will warned in advance by someone who is seeing these problems on a daily basis and will only get worse the bigger the schem Please try and put something in place now to get drivers used to the new limits or the country park will be ruined by excess

X DEIOW
gh council and its elected representatives
people who use this space everyday got
ts (the remaining undeveloped land within
an on p.15 should be amended in the final
on to the Council's wider housing
ires the SWWE to be completed by 2025
ed through planning permissions ly being delivered northward from the e remaining southern ownership land. In a view to a planning application in mid- earson land to the north. From that point,
ction. This is welcomed and given the portunity.
pout!
and down the road.
is heavy on the a19. vill keep this email as proof that you were eme gets. essive traffic and speeding.

Name	Organisation (where applicable)	Agent	Organisation	SWWE - Please provide comment here:
Mrs D M Hornby				In principal I object very strongly to the building of a major road across public open green space. Masterplan Summary. Page 5 Zero Carbon. Just how will a new road "ensure adequate reduction in car usage"? Given the amount of vehicle journeys likely to be made each day from 1700 houses with 2 cars per house, to say nothing of south of Hemlington, this road will generate an unacceptable amount of noise, air pollution and disturbance which will aff insects, birds, mammals and humans alike. And added to the existing noise and air pollution from the adjacent A19 it will that air pollution causes COPD, asthma, cancers, heart and circulation diseases, and as a town with an industrial legacy of to get out in green space for our mental health, building yet another new road with its attendant pollution over open gree The 2017 OSNA Final document states that Middlesbrough will "increase the level of Amenity and Natural Green Space by much of the present space will be lost by building this road and its associated cycleway and footpaths?
				Stainsby Masterplan background, Feb 21 Map Option 3; The purpose of the road as stated "will improve existing capacity divert this traffic down a 'rat run' and move congestion to the Mandale Road roundabout, causing traffic to 'back-up' both morning rush, and down onto the A19 in the evening rush, which happens now, and will therefore be much worse. And c limit will be adhered to?
				Sadly I fear this road has been decided upon, no matter what objections are put forward. If this is the case, then the line of be much nearer to the existing tree line on the western to northern edges of the open meadow, (which seems to have cha Meadow somewhere along the way) thus causing less visual disturbance, and leaving more accessible and visible open spa also be a little further away from the backs of the houses on Heythrop Drive. Making the roundabout more of an oval sha mean the road entry would realign to accommodate this entry onto Mandale Road, giving a better sight line to and of app slow the flow of traffic. I note that the small car park at present in situ has disappeared. This will cause walkers, dog exercisers and car-share com Crescent, Heythrop Drive, Chalford Oaks, Asterley Drive, or anywhere they deem appropriate, more congestion!
Mrs Dorothy Gale				Don't really want a road but as it's inevitable could it please be as near to the A19 as possible away from the houses on Fai
Mrs Nichola Dent				Unfortunately, I do not feel there is a need for new housing or a new road on Stainsby country park in the area of Mandale wild green space, much needed for the people of Middlesbrough. After walking there today and seeing how it supports a v insects and wild flowers, I saw today two Roe deer exploring the land during the afternoon. The quiet the meadow affords anywhere else in Middlesbrough so close to the suburbs, and would be such a loss, never to be regained. Please consider r the development of this natural wildlife haven for the people of Middlesbrough.
MrsBarbara Postlethwait e				This is a beautiful area much loved by dog walkers, joggers and children alike. It must be saved for the future generations.
Natalie Turley				Dont build any road. You only need a road if the private developer who owns the land decides to build on it. If you don't build the owner from building and will save our meadow. It will destroy wildlife and create more even more congestion (too much for a small roundabout to handle)

g of the traffic generated by the new estates affect every living thing, plants, trees, ill be a health hazard. It is well documented of ill-health, and the Governement urging us een space is just WRONG.

by 1.5 square metres per person". Just how

ty issues at the A19/A174 junction" i.e. oth Levick Crescent and Mandale Road in the d do you seriously think that a 30mph speed

e of the road as drawn is wrong. It needs to changed its name from Mandale to Acklam space at the beginning of the fields. It would hape into the dual carriageway area would upproaching traffic.Sharper bends may also

ommuters to park in Mandale Road, Levick

Farley Drive and Heythrop Drive.

ale meadow. This is a wonderful expanse of a whole host of wildlife such as birds, rds away from the suburbs cannot be found er reversing the planning permission to end

t build a road then hopefully it will dissuade

Name	Organisation (where applicable)	Agent	Organisation	SWWE - Please provide comment here:
Nichola Davey				The SWWE is not necessary. The proposed housing developments need to be reviewed as they are not appropriate given the has a 10 year supply of available housing supply and alongside changes to policies the allocation is no longer required. The the site. Changes to policy and green aspirations render this road unnecessary. Simply because the road was considered needs of circumstances. it is not 2014 any more and the council should consider a change in direction. Especially your climate green spaces'. Please take into full consideration the representation you have received from CPRE and the open letter from Greenstuff M The current road at Jack Simon should loop through the current housing. Further development should be halted at this site Newham and Nunthorpe. This would then not impact on infrastructure and Highways England would not disapprove.
Nicola Smith				We DO NOT WANT IT!!!!! WHY can't you build on areas where you have flatted hundreds of houses but not rebuilt? Keith Road or Marton Burn Road in Acklam and hundereds of residents rely on this being walking distance. Pre covid the traffic on mandale Road, Acklam Ro peak times without further traffic. You have Acklam Grange Secondary school round the corner from the meadow with 120 This is already a very busy junction without diverting more traffic to it. What about adults and children's mental health?? H think having a open greenspace with all the wildlife and plenty of room to exercise and get much needed fresh air and bee local residents. This project has not considered anything but money. Looking at the plans there will be very little green left housing estate. Absolutely nothing like we have now. This is NOT ACCEPTABLE FROM ANYONE I KNOW WHO LIVES IN ACKL
Nicolas Mitchell				I think the route you have suggested in the least offensive to residents, but I understand it may be built on stilts. Is this bec to have a road can it be built like Trimdon Avenue over the BlueBell Beck, with a tunnel. There is wildlife in the woods near the Meadows and Foxes Wood without getting knocked down. But I still query the need for a road.
Norma Meehan				In 2014 residents were not made aware of a Masterplan so were not able to object. The current Masterplan still involves t 2018 Masterplan – surely a loop road would be more beneficial. The list of reasons against putting a road through Mandal few:
				<ul> <li>*Obviously destroying the land</li> <li>*In the region of 12000 vehicles per day driving across the meadow</li> <li>*Exiting at Mandale Road roundabout will increase traffic congestion</li> <li>*Moving traffic from pinch points in South Middlesbrough to the pinch point on Mandale Road will increase problems not solve them</li> <li>*The Government's target of being carbon neutral by 2035 is unachievable if a road goes through Mandale Meadow.</li> <li>*An increase to health</li> </ul>
				I ask again if you will reconsider and please will you urge the Council to think again.
Pamela robinson				We have wastelands on grove hill and pallister park that has been sitting empty since Mallon ripped them down. Build how eyesore. Leave the green spaces we have for the wildlife and future generations of children. We don't need a cultivated pa need uncultivated trees and grassland for the wildlife and the environment. I understand we need better access roads into building houses which will cause more congestion. We have beautiful green space around mbro and Acklam area. Leave it need a cultivated country park. We need wild space that the wildlife can enjoy as well as the residents. We donot need mo

the changing circumstances. The council ne council would be justified in deallocating necessary in 2014, that was a very different te declaration and ambition to 'protect

Middlesbrough. Site and other greenfield sites in Coulby

bad??? This is the only green space we have Rd and levick Cresent is bad enough at 1200+ students that also use these roads. ? Has the past year taught you nothing?? I been an absolute saviour to hundereds of eft and it will be surrounding a road and CKLAM @@@@@@@@@@@

because the ground is very soggy. If we have early and it may help deer, etc get across to

s the road shown in both the 2014 and dale Meadow is endless I will name but a

nouses there as at the moment it's an park. We don't need houses there.. We nto mbro but that can be achieved without it alone for future generations. We don't more houses there.

Name	Organisation (where applicable)	Agent	Organisation	SWWE - Please provide comment here:
Patricia Atkinson				Plan for trimdon avenue to mandale road spine and housing. Please reconsider due to increase of traffic to mandale round and school hours. Perhaps an alternative route exit to A19 or A174.All that Bluebell beck a
Paul Crook				It is a disgrace that more of our green space is to be handed to developers for housing in an already congested area of Mid From a child I have played where new proposed housing is going to be and now take my children and dog here to walk and
Paul Dunning				Provide an extra lane southbound A19 from mandale roundabout to parkway exit
Paul Rose				loop road into and out of Low Lane
Peter Davey				The SWWE is NOT necessary. The proposed housing developments need to be reviewed as they are not appropriate given has a 10 year supply of available housing supply and alongside changes to policies the allocation is no longer required. The the site. Changes to policy and green aspirations render this road unnecessary. Simply because the road was considered ne set of circumstances. it is not 2014 any more and the council should consider a change in direction. Especially your climate green spaces'. Please take into full consideration the representation you have received from CPRE and the open letter from Greenstuff M The current road at Jack Simon should loop through the current housing. Further development should be halted at this site Newham and Nunthorpe. This would then not impact on infrastructure and Highways England would not disapprove.
Peter Smith				Council again not thinking of the people just their own pockets. This land should be left for families to walk up and down a council that has always been the same without conferring to the public as this is public land it should be left public land. As east, who over the decades have got rid of a lot of history from this town by nocking it down. You just have to look Gresha By the sneakiness of this planning you more than likely already have the permission to do it and it is futile for anyone in the down there has any common sense. There is a bridge halfway down the a19 between the two farms why don't you widen to both sides to the a19 as we already have enough issues on mandale road levick crescent as it is with tail backs and a lot of
Poppy Bowyer				This road was proposed as a means to alleviate congestion and trafficking at busy periods leading onto the A19. Not to me mitigation for wider housing development programmes.
Robert Pounder				I would like to lodge my objection to this access/spine road. I don't think enough has been considered in regards to excess roundabout and the excess pollution and noise from many cars. I live in Minsterley Drive and at certain times of the day th bad so another road would make this even worse! I walk daily along the path on the A19 side of the Meadow which has a rich diversity of native trees and hedges plus ponds would be completely wiped out which in my opinion is criminal. Please reconsider this proposed road.
Robert Teate				Slip road onto the A19 would be an ovious alternative, taking traffic away from the built up and very heavily congested roa would be a reasonable choice to reduce the impact to the public and wild life in this area.
Ron Arundale				I would like to add my full support to the scheme including the much needed spine road.

indabout, which is already appalling at rush

Aiddlesbrough. and enjoy the nature.

en the changing circumstances. The council The council would be justified in deallocating I necessary in 2014, that was a very different ate declaration and ambition to 'protect

Middlesbrough.

site and other greenfield sites in Coulby

n and play on. By the sneakiness of the As we have the worst council in the north ham road area what should of been rebuilt. the local area to object so if somebody en this bridge and put slip roads on and off of speeding you do nothing about.

neet transport needs for development or

essive traffic merging onto the Mandale road the road noise from the A19 is already very

nds with protected newts and frogs, this

roads at Mandale end. Alternatively option 1

Name	Organisation (where applicable)	Agent	Organisation	SWWE - Please provide comment here:
Ron Arundale				I have worked for around ten years with the friends of blue bell beck to improve access for those wishing to enjoy the beck the rights of way officer and even Ray Mallon at one point we have created a network of paths, had new bridges fitted, rai less fit and a sculpture trail for the kids to enjoy. Many task days have been carried out to maintain things from Mandale to for us on the grass cutter ! as well as trimming back growth and even planting native species (1000 bluebells ). Not only th actually physically worked on the meadows when I removed all the ragwort which is poisonous to animals so they could be Secretary ) Having said all that and my obvious commitment to the area it is my view THE SPINE ROAD MUST GO THROUGH even at th as it is a crucial part of the road network relieving pressure on Low Lane and the Parkway A19 interchange as well as Ackla I very much look forward to the new country park joining the beck valley ( bridges over water courses as required ) but hop prevent nearby housing having visitor parking problems.
Ronald Dennison				I object to the inclusion of the spine road. But the proposed North/South spine road is at odds with a place which will be developing parkland where visitors are free
Rosie Gott				I object to the SPINE road that is proposed to cut through the open green space of MANDALE FIELD in Acklam, Middlesbroo
				My understanding is that the land is protected by a REAL CONVENANT put in place by Mr. Horn in the 1930s. Then it was p Borough Council TRUSTEES.
				The word 'TRUSTEE' in the strictest sense encompasses persons who serve on the board of an institution for the benefit of local government, to manage the property or land as provided by the terms of the document that created this arrangemer obligations and must submit honest reports and fulfill the terms of that trust given to them. Covenants necessitate and off validity and carry legal impact. This authentication makes it necessary that when authority is passed onto 'new hands', tha and a new one made. Has this take place?
				I have come across a term called' fiduciary duty' and surely Middlesbrough Council hold a legal and ethical position and re situation the public find themselves in, with these people having previously trusted in the reliance and protection of this co
				As a Christian I know God takes the promise of a 'covenant' very seriously. It relates to a string, solemn agreement betwee families and bloodlines, and sometimes God himself. There is the covenant of promise and the promise of law. It is a life an and loyal nature. If he says he will do something, he will not break that promise. Yes to day we break promises and make p have read that 'real property' law (running with the land) meets test of wording and circumstance laid down in precedent, land regardless of the owner. Any future owners must abide by the terms on how this covenant relates to the use or enjoy benefits the land, rather than an individual?
				As an ordinary, lay person and being non-qualified in the legal system, this is a difficult road to navigate. I feel there need t process in planning proposals. I favour the loop road. I will be praying that a way will be found to honour this 1931 covena
Sam Matthewma n				Instead of the new spine road joining Mandale roundabout, there should be a new intersection built over the A19. This allo flow much better. People will be able to travel much faster with the direct route to an A-road. It may be more costly, but y which will be lost if the road destroys the greenbelt. If a road must be built through Mandale Meadow then it should run alongside the A19. It should not cut through the mead bordering the A19 currently used for walking. Nature should be protected.

eck valley. As a group and with the help of raised funds for and sited seating for the e to Low Lane – some considerable distance that I claim to be the only person to have I be harvested for hay ( arranged by our

- the expense of a small part of the meadow klam Road.
- nope adequate parking is provided to

ee to walk and cycle.

rough.

placed in the 'case' of Middlesbrough

of the general public or a person in the nent in the first place. Trustees have certain official seal to be rubber stamped for hat the old should seal should be destroyed

relationship of trust to the vulnerable covenant.

een to parties, involving promises between and death agreement showing Gods true e promises that we don't intend to keep. I nt, imposed duties or restrictions upon the joyment of the land, as well as includes if

d to be a more open and transparent nant made by Mr Horn, for the people.

allows nature to be preserved and traffic to t you cannot put a cost on native species

adow and it should follow the existing path

Name	Organisation (where applicable)	Agent	Organisation	SWWE - Please provide comment here:
Sarah currey				The road should not go through mandale meadow. Once there is a road its only a matter of time before houses follow. Also and more traffic noise into an area already suffering. The country park is not necessary as it is already an area of natural be can improve on and we all know that developers don't keep their promises so no doubt will fall by the wayside to more ho end of the garden and the outside space we use daily ruined.
Scott Elliot				Make the North exit directly on to the A19 (Mandale Interchange) roundabout without crossing the A19 first.
Scott Pearson				Middlesbrough Council are absolutely shocking. It is disgusting how local residents are not being listened to, the Mayor and said that a road is going to be built regardless, all this consultation appears worthless.
				You are not listening to the community, you are not listening to the people that elected you WE DO NOT WANT A ROAD
				Having grown up in Acklam and now living in Brookfield I find it absolutely criminal that anyone would consider ploughing
				I don't think Middlesbrough care, it's all well and good saying that the previous administration did this or that, does that m up without seeking alternatives?
				It's simple, listen to us - we don't want it!!
Smith				Make a loop road back through the Stainsby estate as the A174/A19 already links Stainsby, Hemlington, Coulby Newham to Stockton & beyond. The A174/A19 is already in existence and will not be detrimental to the health of the people or the will be detrimented to the health of the people of the people of the health of the people of the peo
Sofia Torre				You still don't understand, and its unbelievable that in 2021, "A nine-year-old girl's fatal asthma attack has been linked to it Kissi-Debrah lived 25m (80ft) from London's South Circular Road - a notorious pollution "hotspot". She experienced three y her death in February 2013." You are now going to bring the traffic that would be on the A19, through the spine road, close residents around the Stainsby plot. The entry points to Acklam Grange suffer when school is open and we suffer from pollu the white double glazing says it all. How can you be so stupid and ignorant of what you are about to cause. There is no nee build on it and we won't need it.
Sonia Bowler				Option 1 should have been given more consideration.
				No spine road through Mandale Meadow!
Stacey baillie				I'd like to understand the full plan please not notice of a country park and an outline with no clear understanding of the po

Also the road will bring pollution, congestion I beauty that I'm not convinced a developer houses. So we'll end up with a road at the

and Deputy Mayor have already publicly

AD THROUGH THE MEADOW.

ng a road right through a meadow.

t mean that the council have already given

n to the rest of Middlesbrough. Thornaby wildlife in the Acklam area.

to illegally high levels of air pollution. Ella be years of seizures and hospital stays before loser to Acklam grange school and to the pollutin from A19, the black dust that is on need to suggest another alignment, don't

potential impact

Name	Organisation (where applicable)	Agent	Organisation	SWWE - Please provide comment here:
Stephanie				Option 1 - loop the road. No road through Mandale Meadow
Atkin				Sad to see costs being cited as a reason to reject routes. What a shame the hidden costs of decimating greenspace can't is to be picked up further along the line by services already stretched; the climate emergency; ecocide. If all of these things the outset it would clearly signal the need for a BIG rethink. There is a burgeoning movement that accepts the urgency of its way into planning policy, no doubt after much wrangling with the parties who have been running their hands together to be ahead of the curve but instead this plan screams 'Middlesbrough: Moving Backwards'.
				The vision for a country park is a smokescreen and a cynical attempt to deflect from the wanton destruction. Why must we shoehorn it into a site in order to maximise the profit afforded by the land? Why are we not able appreciate the value of a footpaths, cycle lanes and other contrivances? These questions are, of course, rhetorical because a large portion of the elewilling to voice them to those who will listen. All that is needed is someone in a position to exert some influence who is a
				The wildlife have a greater right to this space than any of us. They are not being consulted. Let MBC be the voice rather the
Stephen Connors				None. We fought for months with the council to protect the green areas around Acklam to the point where the council car Stainsby park is a pathetic excuse to make it sound asif the area will be untouched after building 100's of new homes. Mid to screw your heads on and realise this is not wanted & we want to keep our green areas green, Not taint them with house still a housing estate. Sort your selfs out.
Steven Brown				aligned to minimise its impact on the Meadow ! This would be achieved by not creating such a large road. Its obvious that the additional traffic is going to be created by the property The A174/A19 interchange handles all the traffic at this present time, the only really busy time is morning rush hour
				Due to the road structure at Mandale Roundabout a backlog of cars would be created on the proposed exit road, it would A174/A19 roundabout. Has a one way system been talked about ? in at one end and out the other ? to cut down on the inevitable temptation of u Multiple access points on 2,3,4? two ? one more than option 1
				Bearing in mind the amount of new properties that will also be being built on the new Hemlington,Stainton areas along w Hill Farm . This is going to be a very busy area and the existing road structures also need massive investment to be able to handle all t
Steven Jackson				As I do not have a comprehensive understanding of the road infrastructure I am unable to suggest an alternative road rout Mandale Meadow but I am sure that MBC have enough intelligent people working for them that they can find an alternati beautiful, natural meadow which is rich with biodiversity and accommodates many wildlife species. Come on MBC, lets pr lets think outside of the box! This is totally unnecessary as surely you can source an alternative route to this - its heartbreat
				I know several ideas will have been suggested to MBC, such as a loop road similar to the one at Trimdon.
Stewart				Says all that needs to be said (referring to attachment)

t be calculated: The health impact that has gs had a price tag that could be viewed from of this nationally and it will eventually make er all this time. Middlesbrough has a chance

t we always presume to 'manage' nature? To f a truly wild and natural meadow without electorate already have the answers and are s able and willing to do so.

r than a mouthpiece!

cancelled their plans. In my opinion the Iiddlesbrough council is a joke and you need uses. A housing estate with fielded areas is

the additional houses .at least 2 houses per

uld be better to send the cars to the existing

of using the road as a rat run

with the possible village build on Stainsby

all the additional traffic

oute to the one that will cut through ative route to ploughing through this protect our greenspaces and wildlife and reaking and Ecocide!

(v	rganisation where pplicable)	Agent	Organisation	SWWE - Please provide comment here:
Stewart				I am becoming more confused the more I read. In fact I am becoming dizzy with all the detail scattered about in your docur
Jones				here is an extract from the current Master Plan currently being consulted on
				The location and design of the primary road has
				emerged following three consecutive rounds of
				community consultation. The road connects newly
				completed development at the south of the site
				through to the area of existing farm to the north.
				A further connection will be created through to an
				enhanced roundabout entrance from Mandale Road.
				This Northern extension of road, that passes over
				Blue Bell Beck, is essential in providing the adequate
			transport capacities to service the allocated	
				development site. This entrance arrangement will be
				carefully considered to minimise any impact on to the
				Green Open space and creating a gateway to the site.
				The configuration of the road is otherwise considered
				to be the most appropriate solution.
				Connection from the development areas to the
				Primary Road will be wherever possible exclusively
				from roundabout situations.
				The design of the road is subject to junction capacity
				studies yet to be undertaken and will need to be
				developed in conjunction with detailed applications.
				Landscape edge conditions and abutments will be
				addressed within section
				So in 2018 the road was in principle accepted by MBC after enhanced consultation with the public
				Her is an apparent acceptance of this issue by the pressure group currently opposing the road
				MBC then embarked on the folly of engaging external consultants to look at alternative routes. A rout to west would mean
				cutting through a protected green wedge of the Stainsby beck and exiting in another authorities land. Never in a thousand
				A loop road which is just plain "loopy" in suggestion
				the point I am making is if in 2018 the road was accepted in principle why have MBC failed produced detailed analysis of the structure on the local wild life site, which should be the topic of this consultation, providing the public with the proof of what

cuments.

ean expensive crossing of the A19 then nd years would this be acceptable

f the road and the effect of its infra what impact it will have,,robust evidence

Name	Organisation (where applicable)	Agent	Organisation	SWWE - Please provide comment here:
Stewart Jones				Can you please tell me where I can find MBC latest report on the access road at Mandale and its impact on the wider netw needed on Mandale meadow through a local wild life site, and what impact this will have on the natural habitat
				This is from your HLAA 2018 so I expect a report after this date thank you . where road access is identified on the assessment schedules this is on the basis that a site has road frontage, but no assessment of the acceptability of the access point or of its capacity has been undertaken; and iv. the impact of the identified sites individually and cumulatively on the road network and other infrastructure has not been assessed.
stewart jones				Mandale was never consulted on in 2013/4 this land did not have a sustainability assessment and is part of the protected l registered local wild life site, It is also a known habitat of the nationally protected water vole and is deemed a site of intere would like a full site survey and details made public of the exact route what damage will occur what mitigation steps will b road be separated from the open space, a robust barrier will be required
Sue Shannon	South Tees NHS Trust			Love the plans for the park but the through road should not go ahead. It will just become a shortcut off the A19/used to avestates, surely you can see that ???
The Countryside Charity North Yorkshire CPRENY	CPRENY			Further, the masterplan sets out the positioning of the new primary road through the site connecting new development at existing farm area to the north. It goes on to say a further connection will be created through an enhanced roundabout en Blue Bell Beck. CPRENY has significant concerns that this will cause significant detrimental impacts to the existing local wild compensatory measures are a criterion of Policy H21 of the HLP, the level of construction work which will occur because o the timescales involved will likely mean habitats will be disturbed and are unlikely to recover. CPRENY has recently seen ex Council to consider the implications for protected species. It is further understood that the HLP was partly based upon the March 2014 Infrastructure Delivery Plan, which assumed t Brookfield, Hemlington Grange, Coulby Newham, Stainton, Nunthorpe Grande and Low Gill. The MC five-year housing land housing is planned at Coulby Newham or Nunthorpe Grange in the next five years in the same way as at Stainsby. As such, development.
Tony slater	MJBON/A			Access to the Mandale area of additional road links are likely to cause further traffic congestion and further pollution. Acce help.
Town Clerk	Thornaby Town Council			Thornaby Town Council formally objects to Middlesbrough Borough Council's proposals contained in the Stainsby Masterp Meadow – thus overloading the Mandale Interchange with huge increase in traffic that will once again adversely impact or and no doubt lead to increased congestion and accompanying pollution.
Trevor Davis- Webb				Please no to road through Mandale. Please consider a loop road

twork and what infra structure will be

ed blue bell beck valley it contains a erest and nature conservation.Therefore i Il be taken at the beck crossing,How will the

avoid the A174 & spoil our nice new

t at the south of the site through to the entrance at Mandale Road – passing over wildlife site at this location. Whilst e of the development of the wider site and e evidence of newts on site and urge the

d the delivery of housing allocations in and supply document sets out that no ch, the new road is not required to deliver

ccess to estate from the thornaby side may

erplan to drive a road through Mandale t on Thornaby on Tees (as well as Acklam)

Name	Organisation (where applicable)	Agent	Organisation	SWWE - Please provide comment here:
Trevor King				There should be NO road built that cuts through any of Mandale meadows or woods.
				(With reference to document 'Initial Option Assessment Report, dated 25th Jan 2021, Version 1.1, page 9 -10) The council have already reached their target for house building. The 2014 Local Plan is out of date and should be reviewed needed at this time in this area and in line with current findings on the real value of greenspaces and the irreversible harm more houses should be built in the areas of Coulby Newham and Stainsby which would result in no need for further road b option and would preserve the greenspace of Mandale. If it was deemed that Option 1 is not viable, then the Option 4a and Option 4b (connecting to Option 3) should be reconsid meadows to be preserved.
				"Primary Road – Potential Expansion Position. An extension to the proposed road may be required to serve the site as a w boundary. This is subject to area Traffic assessments and consultations with Highways." (Stainsbymasterplan pdf – Chapter Middlesbrough Council's independent review did not include consultations with the Highways agency so further consultati options for the road, which need to be reconsidered when consultations with Highways are undertaken. Middlesbrough Bo public into accepting the independent review (consisting of council officers) in stating that the road is 'necessary.' Further should result in considering all options that preserve natural greenspace and it should be in these consultations where it is 'required'. NO ROAD THROUGH MANDALE MEADOW/WOODS
Val Young				No road through the meadow. Build the loop over the A19
Vanessa collett				The stainton way extension plan is about to decimate an area of green space that it used by the community. It's a habitat of looking after the environment and climate to do this is reprehensible. Children use the land to play, in an era where they a well-being. Adults use the area to run, walk and cycle, it's an area we've come to use the area a lot.
Vicki Lester				Option 1
Yvonne Cotton				I do not believe that there should be any road or housing on this natural land. A 'country park' with a road through it isn't with a that is already there

ved and rewritten in light of what is actually rm caused by building on them. I believe no I building, Option 1 would then be the best

sidered as these will allow Mandale

- whole, accessing the site from its northern ter 7 Feb 21)
- ations will be necessary. There are other Borough Council is misleading the general ner consultations with Highways agency
- t is decided what is 'necessary' and

at of flora and fauna, and in today's world of y are encourage to get out more for their

't viable to keep and sustain the wildlife

## Question 2- Please provide any comments you may have on Chapter 1.0 Introduction

Name	Organisation (where applicable)	Agent	Organisation	Please provide any comments you may have on Chapter 1.0 Introduction
Alexander Henegan				The avowed aim to create a "feeling of living in a park" will be hard to achieve, especially given the plan to build that will occupy the area will be 2000 plus, which can hardly help to promote a park. Much of the language used in the document is inflated and unclear, using solecisms and masking what the deve estate.
Aiden Woodward				The existing masterplan on page 12 has beck crossings to existing houses over to Acklam, which from what I car masterplan on page 13 and can't see any mention of anywhere else in the document.
				I think the crossings were a good idea, and if they aren't included in the updated masterplan should be reconsid primary school age now and in the near future, the children will have to continue to go to one of the other prim new school is built in a few years time, presumambly at a time when the children currently in primary school wi
				Obviously it is preferable to walk children to primary school where possible, traffic is reduced and pollution in the the current paths one would have to walk to the entrance of the area near low lane to be able to walk to the exgets further in will become a longer and longer walk. Crossings would help ease this journey to encourage walk the new school would be built.
Aji Varghese		Aji Varghese		Good
Alan Liddle	Stainton and Thornton Parish Council			The current road down Jack Simons Way does NOT have a designated cycle route a clear omission from the Zero of this chapter.
Amanda Stevenson				I found the whole document quite difficult to read, it would have been better if it was written in plain English. I masterplan do not understand the area. For example in their foreword at paragraph 1.1 they refer to Middlesbrous says that the population of England had increased by about 10% but does say what the increase is Middlesbrous are they being built just to provide revenue.
Amy Lord				The country park element of this development has been promoted as a great selling point and the pictures depindent of the country park element of this development has been promoted as a great selling point and the pictures depindent of the park will be even closer to the A19, with the new spine road on the other side. The traffic noise will be unbeauted of the country park will never be fulfilled. Given the land is also marshy and prone to flooding, much of it will be unusable for large chunks of the year. The plan also talks of 'new habitats' that will be created. The estate and the may take years to replace them. In section 1.4, it states that the new housing should be of a density appropriate houses, on land right beside a major highway, in an area that already struggles with traffic, does not seem to mean developments in and around Middlesbrough, some of which have not sold, why are another 1,500+ houses require plan in 2014. Seven years have passed. Climate change has subsequently been identified as a major impending greenbelt land with diverse habitats in order to build houses and new roads is not the approach we need to tak habitats, not destroying it for commercial reasons.

ild1500 new homes. The number of cars

evelopment actually is—a very large housing

can tell don't feature in the updated

sidered. For those with young children of imary schools in the local area until the will have already left and be in secondary.

n the local area is reduced, however with existing schools, which as the development alking, and could be done much earlier than

Zero Carbon/Sustainable Transport section

I am concerned that the authors of the sbrough being a city, it is not. The document ough is, are these houses actually needed or

epict a tranquil space for residents to enjoy. ready incredibly intrusive. These houses and nbearable and constant, meaning this vision I become muddy and flooded, making it id the road will destroy existing habitats, it iate to the locality. Adding over 1,500 meet that point. With so many new equired? These area was added to the Local ng crisis: a project that will destroy take. We should be preserving out natural

Name	Organisation (where applicable)	Agent	Organisation	Please provide any comments you may have on Chapter 1.0 Introduction
Andrea Spooner				The problem with Middlesbrough Council is that they ruin every nice area and natural open green space that ex enhance the area for both local residents and for people to come from further afield to enjoy but is counterpro health. I work within the cardiovascular division of the hospital and know only too well what Middlesbrough res healthier, longer and more fulfilled. I have watched the impact of poor health on the residents of Middlesbroug devastating impact on families when they lose members of their family way too early.
angela barber				AS a resident of this area, I fear my house value will lower so close to this new road. There will be No where to walk my dog There would be Little or no space for children to play safety in area An area to exercise my self and enjoy picnics with the family Local wild life will loose there home and endangered species plants and animals will loose there environment Why should be suffer ill health because of further pollution We pay council tax for green space- will our council tax lower-expect not Increased noise during the day and night- lack of sleep and depression result All you want to do is provide new access road to the estate- why cannot they come around down downside and happened. I feel the new road will increase traffic into Middlesbrough through our area. I do not want or need the road as I do not drive- I doubt it will be included on the bus route, so it does me no go In fact everything about it is BAD
Angela O'Byrne				Hands off our meadow!
Annmarie Barry				My concerns are about the Meadow, not the housing development. I think the plans for the country park will no the meadow. I do not support any house building on the meadow.
Barbara Keville				<ul> <li>1.3.2 Landscape, Nature and a New Country Park</li> <li>The plan sounds idyllic but why do we need to formalise an area so much. New habitats createdwhat is wron already exist?</li> <li>Planting orchardsto what endideal for vandals.</li> <li>The area is already a natural haven for flora and fauna and just requires management.</li> <li>1.3.3 Community and Connectivity</li> <li>Primary schoolyes. But why a community and commercial hub and formal sports facilities when Kader Commutit was deemed too expensive for the council to run.</li> </ul>
				Formal pathsin the early days the council let the footfall determine where the paths would be and then put h to walk. Bridges followed and the whole existing network of paths has worked. Too formal will be a negative eff
Barry pinkney		1		Country park no
Barry, Ann and Craig Pearson	Stainsby Hill Farm	Michael Mealing	Michael Mealing Planning	Paragraph 1.3 – The current western alignment of the road and the distribution of the housing blocks proposed achieve the desired blurring between the western Country Park and residential development. In part, the align separating the Country Park from the general housing area. Where the road abuts the Country Park, it will inter functional relationship of the Park with the wider development, creating a hard edge to the Park and presenting pedestrians and cyclists originating within the housing areas.

exists. The country park is a great idea to productive as the cost is ultimately peoples residents need for their lives to be pugh for the last 25 years and the

nd Acklam road instead as always has

good.

I negatively impact the fauna and flora of

ong with just enhancing the ones that

nunity Centre was closed many years ago as

t hardcore down where people had chosen effect on existing wildlife etc.

ed along its length, will not necessarily ment will create a firm physical barrier terfere with both the visual and the ing a constraint to unhindered access by

Name	Organisation (where applicable)	Agent	Organisation	Please provide any comments you may have on Chapter 1.0 Introduction
Barry, Ann and Craig Pearson		Michael Mealing	Michael Mealing (Planning)	Paragraph 1.3 – The current western alignment of the road and the distribution of the housing blocks proposed achieve the desired blurring between the western Country Park and residential development. In part, the align separating the Country Park from the general housing area. Where the road abuts the Country Park, it will inter functional relationship of the Park with the wider development, creating a hard edge to the Park and presenting pedestrians and cyclists originating within the housing areas.
Ben Stephenson	Persimmon Homes Teesside			Persimmon Homes welcome the opportunity to submit representations on the Stainsby Country Park and Master It is hoped that these representations will assist the Council in the production of a Masterplan which is unambig yet encourages and directs a sense of place and variety. We are therefore keen to work with the Council to ensure that it takes forward an implementable Masterplan we town and its residents whilst providing landowners, developers and interested parties with a clear yet flexible for development of the site. Persimmon Homes do not have a commercial interest in the site therefore the purpose of this letter is to act as highlighting any areas of concern that we have with the document that we, as a housing developer, believe may planning process In the order in which they are appear within the document, Persimmon Homes Teesside would make the follow
Beverley cooper				Cant access plan
Carol Newmarch				I object to the whole plan

ed along its length, will not necessarily ment will create a firm physical barrier erfere with both the visual and the ing a constraint to unhindered access by

asterplan Document. biguous, avoids overly prescriptive detail

n which will help meet the aspirations of the ramework from which to plan the

as a "critical friend" to the Council, nay cause problems at a later stage of the

owing observations:

Name	Organisation (where applicable)	Agent	Organisation	Please provide any comments you may have on Chapter 1.0 Introduction
Catherine Howell (Boyle)				1.3 The development of housing on a current and well used green space diminishes the available green space a 1.3.1 No road = no need for a change in driver behaviour. A change in behaviour is only required because addit 1.3.2 (Vistor parking - how many anticipated vistors? Reference should be taken from Flats Lane, Wynayd et that cannot be accommodated with parking facilities. What provision would be made for sustainable transport created at the expense of existing and precious habitats. The are currently hosts rare butterflies, flowers etc. It these be protected if development takes place? 1.3.3 'bluebell beck' = Bluebell Beck. 1.3.4 The whole area is currently public space. Building on 47% of the area in fact reduces public space. 1.4 2014 Local Plan. First, this was enacted with minimal public consultation. Second, the context is now entire of the Climate Emergency that is faced. (Acknowledged by Middlesbrough Council and manifested in the One F therefore no longer fit for purpose. Housing requirements - there are substantial numbers of empty houses in many central areas of Middlesbrough wanting to access the town for work and leisure. Given the current situation, with rising unemployment, is it a spaces for commuters? There is a net fall in population in the town currently - is the development being consic 1.4 (SSG (p10) This area is not part of Middlesbrough's built environment. It is a green space at the margins of tl Guide (p10) a. The development does not contribute to the wider environmental benefits of the town. It will nair, water and noise pollution and damaging important habitat. 1.4 OPL framework - Zero Carbon: spine road usage is anticipated as IRO 12,000 vehicles per day. "This develop Opportunities for buildings to utilis renewable measures." - this is not the ase as a study of the spine road dewelopment will by dirg? Why not develoc commuter on torwfield land instead of developing in green spaces? Sustainable Materials: "A degree arbitrary. How will
Charlotte McAdam				I am happy that the houses have been removed from Mandale Meadow in the new masterplan, however, I do r access road onto Mandale roundabout, as previously explained.

accessible to residents. ditional roads are being built. etc. currently receiving high visitor numbers rt options? New habitats would only be How are these to be protected? How can

irely different, with a greater understanding Planet Living framework adoption). It is

gh, which are far more suitable for people appropriate to be developing in green sidered in this context? is acknowledged (k): how does this sit

the town. Middlesbrough Urban Design I negatively affect the town by increasing

opment actually increases car usage. ey do! Sustainable Transport: Cycling infrastructure (currently appalling) be lop land for housing closer to the ee of sustainable materials" - totally cal and Sustainable Food: "There may.." inability for this be ensured for the future? arm shops' at Larchfield and Thornaby. calised flooding in the area, with areas of ms. Again, a SUDS scheme would not be plexes across the town with waiting lists lready supports the health and recreational doesn't actually make sense. "Volunteer ntry park." Who will take responsibility for volunteers be drawn? (The third sector is stainable location..." What does this ectly and negatively affect the health and space to relax and unwind, particularly

o not agree with the exit point for the

Name	Organisation (where applicable)	Agent	Organisation	Please provide any comments you may have on Chapter 1.0 Introduction
Chris King				The character of the residential area will be homes
				within a park and therefore the impact of roads will
				be reduced to change driver behaviour, lower speeds
				and shared spaces that promote sustainable transport
				and active travel.'
				It is clear that no matter how clever the design, some drivers refuse to follow the 30 mile an hour limit on curre observed on Heythrop (20 MPH limit) even when the road is filled with parked vehicles or indeed children walki
				'Parking is intended to be unobtrusive rather than
				dominating with ample spaces for cars, but avoiding
				bland parking courts, and visitor parking integrated
				with urban landscaping.'
				In those areas that are hidden from view, as well as in more obvious parking places such as the entrance of Ack
				discover on certain mornings the little silver capsules of drug users. Unobtrusive parking may be aesthetically pl
				those wishing to use such areas for late night takeaway picnics and consequent littering or other more nefariou
				Summary Point
				'enhanced connectivity to and from the wider area
				via a network of paths.'
				I think we would all celebrate this notion but unfortunately, no matter how many cycle ways and foot paths are
				entering or leaving the development. Any further cars accessing an already over-burdened road system on Mar frustration and pollution.
				'Is accessed from both the B1380 and A1130
				creating a link road through the development.
				Provides any necessary off-site improvements
				to transport infrastructure to ensure that traffic
				generated by the development does not have a
				detrimental impact on the highway network.'
				Same comment as above.
				' A noise assessment will be required to
				take account of traffic noise from the A19 and
				A174. '
				Removing any woodland presently shielding the A19 will cause a significant increase in road noise. From our loo the A19 is often very evident, particularly in the winter months when many deciduous trees have lost their leave
Christine King				We can't control what happens on privately owned land but we want

rent housing estate roads as we have Iking home from local schools.
cklam Grange Secondary School, we pleasing but will offer an ideal place for ous activities.
re included, people will use cars whether landale road will simply cause more chaos,
location on Heythrop Rd, the noise from aves.

Name	Organisation (where applicable)	Agent	Organisation	Please provide any comments you may have on Chapter 1.0 Introduction
christopher Eddon				<ul> <li>ive cut and paste this section from the 2014 housing plan which explains it all really and that you only want the ie A174/ A19 roundabout.</li> <li>A19 CORRIDOR</li> <li>2.77 The A19 is a major corridor that provides an important communication link with areas to the north and south of the Tees Valley. Whilst it is a strategic route that has an important role to play in accessing the major development initiatives within the Tees Valley, it also acts as a local route. This dual role impacts upon the ability of the road to function in its strategic capacity. It is important therefore to examine ways in which local traffic can be removed from the A19, increasing capacity and reducing congestion. Thus, whilst improvements will be sought to the road and its junctions, a package of complementary measures should also be introduced into the surrounding road and public transport network to support the role and function of the A19. For example, it is considered that a link road from Low Lane to Mandale Road will relieve pressure on the A19/A174 junction.</li> </ul>
Claire Boyd				We can't control what happens on privately owned land but there should be NO ROAD THROUGH MANDALE MEADOW/WOODS.
Claire Di Cicco				No to a road.
CLAIRE KANE				The plan claims that you are NOT building any more houses on that land, Then states this
				to provide strategic mitigation to bring forward the Council's wider housing development programme. It is all a misleading way of wording to say once pased that you WILL NOW build houses
Claire Wilks				The houses are no longer planned so therefore the country park does not need to be developed. There is now in to create a blended setting with the houses that were to be built.

e road built to ease congestion elsewhere
no need to adapt the natural environment

Name	Organisation (where applicable)	Agent	Organisation	Please provide any comments you may have on Chapter 1.0 Introduction
Colin and Morag Bailey				The masterplan still shows a spine road running through Mandale meadow which residents protested strongly is devastating impact a spine road would have on the varied habitats on Mandale meadow and on the red and or in very specific habitats on the meadow. The council have failed to take into account how much life has change pandemic. Many people will not return to working from business premises which will reduce the volume of rus making the Spine Road an unnecessary piece of destruction of habitats on a richly biodiverse meadow. Building a road through Mandale meadow and destroying habitats runs counter to the 'Climate Change' and the council has adopted The vision for the 'country park' at Stainsby includes far more houses than Middlesbrough is required to build required as Middlesbrough's population has remained relatively stable over the decades. ONS population figure approximately 1000 people over the next ten years. This population reduction could become even greater if per dissatifaction over effectively losing Mandale meadow and the open agricultural views currently enjoyed. The utilised over the lockdowns that the grass was actually worn out, proving how vital this semi wild natural area is greatest needs along with bungalows for the elderly. The landscaping strategies in the current masterplan coul development of brownfield sites, providing people with quality houses in natural green spaces to enjoy and as t the town it will make them more attractive to both the young and the elderly. *p6, 1.1 the proposed development at Stainsby will not create a balanced community as 95% of the housing build not create a balanced community as 95% of the houses will be bungalows for the ageing population. *p6, 'Middlesbrough Council, Housing Developers, Ward members and local people alike have contributed to th have consistently said 'No Road Through Mandale Meadow'. *p7, 1.2 Desk top assessments are not reliable indicators of the wildlife or specific habitats on Mandale meado highlighted rare and endangered flora and
				<ul> <li>will be going much faster and that is untenable in a 'country park'.</li> <li>*p8, 1.3.2, the 'jewel in the crown' is the existing open public space on the Bluebell Beck valley which should re</li> <li>*p9, 1.3.2, The vision of a 'country park' does not enhance the existing open public space, it actively destroys it is currently much valued and appreciated open agricultural land seen from Mandale meadow. The construction existing habitats containing red and orange listed endangered species and goes against the Council's commitmer Planet Living'. We need to start protecting nature before it is too late. There is very good documented evidence butterflies and moths on Mandale, all of which are under serious threat if this unnecessary spine road goes ahe as some of the habitats provide the specific needs of certain flora and fauna. Desktop software such as MAGIC site. There is next to no chance of the Council facing legal challenges if it drops the spine road from the LP as of direction is justified.</li> <li>*p9, 1.4 'Enhances the Local Wildlife Site in the north of the site and provides compensatory provision for any leaccess' this is nonsense, building a spine road on Mandale meadow will destroy local wildlife sites, you can't commitment of the site and provides compensatory provision for any leaccess' this is nonsense, building a spine road on Mandale meadow will destroy local wildlife sites, you can't commitment of the site and provides compensatory provision for any leaccess' this is nonsense, building a spine road on Mandale meadow will destroy local wildlife sites, you can't commitment of the site and provides compensatory provision for any leaccess' this is nonsense, building a spine road on Mandale meadow will destroy local wildlife sites, you can't commitment of the site and provides compensatory provision for any leaccess' this is nonsense.</li> </ul>
				endangered species. There is a name for that - ecocide. All the described benefits of a 'country park' can be achieved without damaging or building on Mandale meador the Bluebell Beck Valley

y against in 2018 because of the brange listed endangered species which live ged since 2014 because of the covid 19 ush hour traffic when lockdown ends

he 'One Planet Living' principles which the

d by the government and more than is gures indicate there will be a reduction of people start to move outwards due to e Bluebell Beck valley was so heavily a is to residents mental and physical health.

omed houses. The new estate will not be a crial town, is one of Middlesbrough's uld be used very successfully in the s these brown field sites will be closer to

vill be unaffordable nor is it clear if any will

the future vision for the site' local people

ow, if they were they would have

ades, if not centuries, to mature the way it

ed to be green and energy efficient. This is at the proposed country park should have A speed limit of only 30mph means drivers

remain in pristine condition.

it by the encroachment of houses on what on of a road will destroy a variety of ments to 'Climate Emergency' and 'One nce of newts, water voles, rare birds, mead, they don't and can't "just move on" IC has clearly failed to assess the wildlife on as it has enough evidence to prove a change

loss of habitat required for highway compensate for wiping out Red listed

low or the existing open public space on

ad goes through Mandale or if excessive

Name	Organisation (where applicable)	Agent	Organisation	Please provide any comments you may have on Chapter 1.0 Introduction
				house building ruins the open agricultural aspect currently enjoyed by residents. The habitats on Mandale while be replicated in the Stainsby development as they take decades to develop and there will be chemical residues conducive to quickly forming new habitats. Mandale meadow has not been subjected to pesticides and other value in terms of a place where nature can flourish. Mandale meadow is far from the 'mown field' it has been proves that site visits with knowledgeable locals as guides is more beneficial to understanding a location than *p11, 1.4 The Ten One Living Planet principles. The spine road and unnecessary 'development' of the existing a immediately goes against some of the principles adopted by MBC. Land use and wildlife, building a road on M which have specific habitat requirements which are not replicated elsewhere on the Bluebell Beck Valley and s of complex soil fungi which nurtures specific plants in specific habitats which produce the correct environment MBC will significantly raise carbon emissions by releasing stored carbon from felling trees and churning up mez Mandale will raise carbon emissions in the Ayreome ward. Zero Waste, using excavated spoil to form mounds it on the proposed new estate/country park by all means but leave the Bluebell beck valley and Mandale alone have not been successful so careful consideration needs to go into developing new SuDs, a large lake, similar to farmland might be a way forward to prevent flooding issues towards Stainsby North. Culture and Community, create wellbeing for Ayresome ward residents, or the many people from other wards/areas who either live adj other wards, it will actually cause the opposite with more air and noise pollution close to homes which cannot Indeed, the pursuit of greater council tax harvesting will make residents lives miserable and prevent some resi- traffic pollution. Health and happiness, as above, this scheme to damage Mandale will make residents extrem- on both physical and mental health. Equity and local economy, there is
David John Parker	Stagecoach North East			Stagecoach wishes to extend its broad support towards the plan, which we recognise should support the Coun demand for quality housing in the borough over the coming years.
Dennis Mccabe				I feel the plan is well worked out
Douglas Edge				Not much of a country park if its organised to the nth degree. Even more traffic on Mandale roundabout at peak times seems like a recipe for traffic jams back to Acklam roa Finally a short synopsis in normal English would help people make informed decisions.
Dr Enoch Akowuah				Its important that there is a diversity of housing styles within the development. The current mono tonal develo Strait lane etc are a poor way of enhancing the feel, look and overall reputation of the town
				Does the housing density have to be quite so high ? Middlesbrough lacks areas like high value premium locatio Is this an opportunity to creat such an area ?
Dylan Currey				The updated plan contains no annotation/labeling of any kind, leaving it open to interpretation.
Edna Reddy				The emphasis is on high standards for the "largest single housing allocation in the town". I am all for high standards of housing and environment but it seems these are not the same standards accepted adversely affected by the spine road emergence across the Mandale meadow and into the Mandale roundabo Do we not deserve the same high standards of environment as those buying into the new estate?
Emily quinnt				No road necessary. Do you want people and animals to get run over?
Francine Kenny				Yes to Country Park Yes to houses yes to road

hich would be destroyed by a road cannot es on the farm land which will not be r agricultural chemicals which increases it's described as by the Council, it rather n maps which provide aerial views open public space on Bluebell Beck valley Mandale will wipe out endangered wildlife I some cannot be replicated by man because nt for endangered wildlife. Zero carbon, eadow land. Building a road through Is on rich meadow land is more ecocide. Do ne. Sustainable water, SuDs on Mandale to Hemlington lake, on the new estate/old , damaging Mandale meadow will not djacent to the meadow or travel in from t be mitigated by planting 30cm whips. sidents from accessing the meadow due to mely unhappy and have a negative impact and used meadow from Ayresome ward m benefit for the local economy

incil's wider aspirations to meet projected

oad.

elopments on the site as well as others on

ions like Wynyard and Leven Road in Yarm.

ed for the current residents who will be bout.

Name	Organisation (where applicable)	Agent	Organisation	Please provide any comments you may have on Chapter 1.0 Introduction
Geoffrey Payne				All maps seem to reflect that the road access will open out to the mini roundabout on the A1130. Option 1 on the 2085-34 • Stainsby Link Road • Initial Option Assessment Report 25 January 2021 • Version 1.1 • Issue seems the best route to prevent adding to the congestion already faced or A19. Levick Crescent and Mandale Road are also school routes for pedestrians with no controlled road crossings
Gill Bradley				There isn't any information on the map sent to the public. It's outrageous that yet again the council are trying to thoroughfare. I and my neighbours haven't recieved any such information and it's a terrible sly way of trying to us. We already live with the Parkway duel carriageway running adjacent to this area. There would be a massive detrimental effect to local wildlife, already in decline due to tarmaced driveways and destruction to all our native wildlife this century? Its appalling.
Gill Mollard				This housing allocation is not necessary and should stop. Any 'country park elements' should remain within the site already under construction and NOT damage the area Meadow or the connecting green spaces by the addition of landscaping features, footpaths, cycle paths, play ec
Gillian Robins				This would be the preferred option.
Glen Instone				Is there really a shortage of high quality residential properties in the area? I don't believe so. Pg6: Part of the red outlined proposal is incorrectly included in the plan ie the existing paddock is not a propose pictures of this and show as a large expanse of green belt? You are clearly misleading people with this.
				<ul> <li>What are you suggesting with the septic tank that serves the Stainsby Grange residents? This is within your Cou</li> <li>Pg12: You are proposing a strategic pedestrian/cycle route all the way to the side of my property! I am pretty su</li> <li>1) Reduced privacy</li> <li>2) Reduced property value.</li> </ul>
Graeme Brooks				My query is regarding who will be responsible for the upkeep of all the is new green area? Will it be the council flowers and cuts the bushes and be paid for through council tax? Or will it be through a service charge that the well as their council tax? If it is through a service charge will this be explained to the residents that their service charge could increase ex limits as to what they can charge?

l on Levick Crescent, Mandale Road and the ngs.

g to appropruate public Greenland for a to steal away the only local greenlands from

and hedges being torn out. Must we be on a

area on Mandale Meadow, Newfield equipment or 'desire lines'.

osed part of this so why do you include

Country Park!

y sure this will have several effects:

ncil who will cut the grass, tend to the he new house owners will have to pay as

exponentially as there are currently no

Name	Organisation (where applicable)	Agent	Organisation	Please provide any comments you may have on Chapter 1.0 Introduction
Graham Hadfield				Page 9 states that a requirement is that the housing development "Is accessed from both the B1380 and A1130 development.".
				This is another indication that , far from the position being "there's no plan to put a road in", a road through N any forthcoming plan.
				Page 9 states that a requirement is that the housing development "Provides any necessary off-site improvement that traffic generated by the development does not have a detrimental impact on the highway network.". A Ell admitted that the traffic data on which the plan relied was flawed. In addition it was shown that diverting thou access the A19 at Mandale junction rather than at the A174 junction would only shift the problem of congestic A19/A66 pinch point) further north.
				Page 9 states that it is a requirement of the housing development that "Where crossings over the becks are red rather than culverting." The revised route of the road as shown on Page 13 follows the route of Bluebell Beck a over the meadow. That can not be achieved without culverting an extensive section of Bluebell Beck.
				Page 9 states that it is a requirement that the housing development "Enhances the Local Wildlife Site in the no provision for any loss of habitat required for highway access.". The revised route of the road as shown on Page destruction of thousands of trees and shrubs (many of them decades old) and the destruction of land where rabutterflies and moths grow.
				On page 11 there is a statement "Zero Carbon- The design although on the edge of the Middlesbrough Conurb car usage". Far from reducing car usage in the area, the mere fact that some 1670 dwellings are envisaged will over 5000 as families mature, will be imported to the area. On top of that, if the road runs through Mandale N of thousands of commuter vehicle journeys a day. Those factors will hardly "ensure adequate reduction in car
				Page 11 suggests the use of SUDS to minimise flooding issues on site. Existing SUDS fail to provide the drainage occurring on the gravel path between the beck and A19 from Acklam Meadow to Mandale Road? That is not a path but it would be with a road of the type proposed. It is unbelievable that SUDS are suggested as an appropriate when real life experience demonstrates that they are not.
				Page 11 suggests that the design will provide further Bluebell Beck Improvements in water quality and natural Impacts. The proposed route of the road would involve culverting the northern end of the beck and destroying which are home to rare orchids and food plants for rare butterflies. That will destroy, not improve, natural half from impacts.
				The final four paragraphs on page 11 discuss the benefits of a country park to the newly developed housing est far from bringing benefit, the proposed road route through the publicly owned land to the north of the developed benefit.
				<ul> <li>Page 12 shows "New tree planting" next to the A9 Mandale junction. That area already contains mature trees a food plants for rare butterflies and moths grow.</li> <li>Page 12 explicitly states "Bluebell Beck in culvert where Stainton Way crosses. This directly contradicts the concrossings over the becks are required this shall be by clear span crossings rather than culverting."</li> <li>Page 12 shows Stainton Way as a "Primary Route". The policy of Middlesbrough Council for the last several year residential roads (including estate access roads) is 20 mph. What is the justification for breaching that policy by thousands of commuter journeys per day, through a country park where children are playing and wildlife will live risks of causing road accidents by doing so?</li> </ul>

30 creating a link road through the

Mandale Meadow is a REQUIREMENT of

ents to transport infrastructure to ensure EIR response sent out on 21 February 2019 busands of commuter journeys per day to ion (of which the major cause is the

equired this shall be by clear span crossings at its northern end, before turning east

north of the site and provides compensatory ge 13 would necessarily mean the rare orchids and food plants for rare

rbation will ensure adequate reduction in ill mean that around 3350 cars, rising to Meadow it will provide a rat run for the use ir usage".

ge necessary to prevent significant pooling a problem given the current nature of the opriate solution to minimise flooding issues

I habitats and protection of the Beck from ng mature woodland and areas of land abitats and destroy, not protect, the beck

state. They completely ignore the fact that, opment would bring destruction, not

& shrubs and land where rare orchids and

mmitment made on page 9 that "Where

ears has been that the speed limit on by building a 30 mph link road, attracting live? What analysis has been made of the

•	Organisation (where applicable)	Agent	Organisation	Please provide any comments you may have on Chapter 1.0 Introduction
Graham Hadfield	<u></u>			This is an addendum to my comments submitted on 5 February, 8 February and 22 February. Please ensure that each of the contradictory/inconsistent points in the "Masterplan" which are listed below are fully resolved in the final consultation report.
				Commitment: "Where crossings over the becks are required this shall be by clear span crossings rather than culverting." Reality: The revised route of the road can not be achieved without culverting an extensive section of Bluebell Beck. Page 12 explicitly states "Bluebell Beck in culvert where Stainton Way crosses.
				Commitment: "Enhances the Local Wildlife Site in the north of the site and provides compensatory provision for any loss of habitat required for highway access.".
				Reality: The revised route of the road would necessarily mean the destruction of thousands of trees and shrubs (many of them decades old) and the destruction of land where rare orchids and food plants for rare butterflies and moths grow.
				Commitment "Zero Carbon- The design although on the edge of the Middlesbrough Conurbation will ensure adequate reduction in car usage". Reality: The number of vehicles connected to 1670 dwellings plus the creation of a rat run for the use of thousands of commuter vehicle journeys a day will hardly "ensure adequate reduction in car usage".
				Commitment: The design will provide further Bluebell Beck Improvements in water quality and natural habitats and protection of the Beck from Impacts
				Reality: See comments re culverting and destruction of trees and land above. Commitment: "New tree planting" next to the A19 Mandale junction. Reality: See comments re culverting and destruction of trees and land above.
Helen McGregor				Stakeholders will of course be interested in this site due to the possibility of financial gain. However, Middlesbrough will only be a vibrant place to live in if there are opportunities for people to de-stress and unwind, and I consider that the meadow and woods in its present state is the best way as there is a lot more wild life which has been proved to enable well-being. A manicured and manufactured park will not provide the same result.
Hilary Morley		Hilary Morley	Resident	The area you are planning on destroying is used by many local residents. We do not need a country Park it is fine the way it is and we definitely do not need a polluting road building
lan Etherington				I agree with the need for more and better quality housing. Also there should be an emphasis on active travel whilst discouraging car use.
lan Marron				Under section 1.4 Housing local plan policy H21 section e, please amend to read suitable access roads to B1380 in two places.
lan Rogers				<ul> <li>1.3.2 The country park appears, in the main to be on land that cannot be built on, due to the major pipes running beneath the site. I am concerned about 'enhancements to Blue Bell Beck, the water vole population dropped following the use of the beck valley, by construction traffic to access Acklam Grange when it was rebuilt.</li> <li>To think that more construction is planned close to the beck, I fear will possibly wipe out the remaining population of an endangered species, that we</li> </ul>
				should be protecting. The 'country park' appears to be a way of placating residents, for the destruction of greenspace that they already enjoy, with a sterile space on land that
				is unsuitable for development! 1.4 In view of the continued threat of global warming and our destruction of mature habitats, them 2014 plan must be revisited. Middlesbrough is a densely populated area, that should be cherishing its mature meadows, not building on them! Well used greenspaces are parks, which are pretty sterile places and no replacement for a mature habitat, the protected species that this development will destroy cannot be replaced.
Jacqueline				Very pleased with the overall proposal and the additional open space and landscaping

Name	Organisation (where applicable)	Agent	Organisation	Please provide any comments you may have on Chapter 1.0 Introduction
jamie barber				frankly, none of this should go ahead. you're planning to destroy natural green space and animal habitats that a
Janet Johnson				I like the plan - just not the need for the spine road to destroy what is already a safe haven for many in order to
janice slater				In my original submission i requested that the SWWE remain a loop road:entry and exit at Jack Simon Way .
				the following comments are an addendum to my original.
Jean Franklin				Page 11 One planet living, zero carbon. 'The design will ensure adequate reduction in car usage' The proposed link road from Jack Simon Way to Mandale Road the Stainton Way western extension contradicts through traffic, causing increased noise and pollution. Estimated traffic levels I understand are up to 12000 vehicles per day.
Jennifer A Alderson				Mentioned in the introduction section is grassland and woodlands. Does this relate to existing grasslands and w If this is in relation to existing areas, is being done to protect existing grasslands and woodland and the species If it is a new plan what guarantee can MBC give to protect the species that are inhabiting Mandale Meadow.
				In relation to the new amenities such as the primary school, where is this being sited on the plan? And will thos part of the catchment area. As someone who plans to have a young family in Middlesbrough it would be nice to available for all in the area or those just solely living on the housing estate.
Jenny McCullagh				1.3.2 - How can this be a country park, with a highway through the middle of it? It is not creating setting and ch already there.

## t are at a premium in Middlesbrough.

to complete it

icts this as it will carry huge amounts of

d wooded areas or new areas? ies of wildlife that inhabit the areas already?

nose that live in existing estates of Acklam be e to know if this Primary school would be

character. It is destroying the character

Name	Organisation (where applicable)	Agent	Organisation	Please provide any comments you may have on Chapter 1.0 Introduction
Jill Hadfield				Page 9 states that a requirement is that the housing development "Is accessed from both the B1380 and A1130
				development.". This is another indication that , far from the position being "there's no plan to put a road in", a road through M any forthcoming plan.
				Page 9 states that a requirement is that the housing development "Provides any necessary off-site improvement that traffic generated by the development does not have a detrimental impact on the highway network.". A EIR admitted that the traffic data on which the plan relied was flawed. In addition it was shown that diverting thous access the A19 at Mandale junction rather than at the A174 junction would only shift the problem of congestion A19/A66 pinch point) further north.
				Page 9 states that it is a requirement of the housing development that "Where crossings over the becks are req rather than culverting." The revised route of the road as shown on Page 13 follows the route of Bluebell Beck at over the meadow. That can not be achieved without culverting an extensive section of Bluebell Beck.
				Page 9 states that it is a requirement that the housing development "Enhances the Local Wildlife Site in the nor provision for any loss of habitat required for highway access.". The revised route of the road as shown on Page destruction of thousands of trees and shrubs (many of them decades old) and the destruction of land where rar butterflies and moths grow.
				On page 11 there is a statement "Zero Carbon- The design although on the edge of the Middlesbrough Conurba car usage". Far from reducing car usage in the area, the mere fact that some 1670 dwellings are envisaged will over 5000 as families mature, will be imported to the area. On top of that, if the road runs through Mandale Me of thousands of commuter vehicle journeys a day. Those factors will hardly "ensure adequate reduction in car u
				Page 11 suggests the use of SUDS to minimise flooding issues on site. Existing SUDS fail to provide the drainage occurring on the gravel path between the beck and A19 from Acklam Meadow to Mandale Road? That is not a path but it would be with a road of the type proposed. It is unbelievable that SUDS are suggested as an appropriate when real life experience demonstrates that they are not.
				Page 11 suggests that the design will provide further Bluebell Beck Improvements in water quality and natural h Impacts. The proposed route of the road would involve culverting the northern end of the beck and destroying which are home to rare orchids and food plants for rare butterflies. That will destroy, not improve, natural hab from impacts.
				The final four paragraphs on page 11 discuss the benefits of a country park to the newly developed housing esta far from bringing benefit, the proposed road route through the publicly owned land to the north of the develop benefit.
				Page 12 shows "New tree planting" next to the A9 Mandale junction. That area already contains mature trees & food plants for rare butterflies and moths grow. Page 12 explicitly states "Bluebell Beck in culvert where Stainton Way crosses. This directly contradicts the come crossings over the becks are required this shall be by clear span crossings rather than culverting." Page 12 shows Stainton Way as a "Primary Route". The policy of Middlesbrough Council for the last several year residential roads (including estate access roads) is 20 mph. What is the justification for breaching that policy by thousands of commuter journeys per day, through a country park where children are playing and wildlife will live risks of causing road accidents by doing so?

30 creating a link road through the

Mandale Meadow is a REQUIREMENT of

ents to transport infrastructure to ensure IR response sent out on 21 February 2019 pusands of commuter journeys per day to ion (of which the major cause is the

equired this shall be by clear span crossings at its northern end, before turning east

orth of the site and provides compensatory e 13 would necessarily mean the rare orchids and food plants for rare

bation will ensure adequate reduction in Il mean that around 3350 cars, rising to Meadow it will provide a rat run for the use r usage".

ge necessary to prevent significant pooling a problem given the current nature of the priate solution to minimise flooding issues

I habitats and protection of the Beck from g mature woodland and areas of land abitats and destroy, not protect, the beck

state. They completely ignore the fact that, opment would bring destruction, not

& shrubs and land where rare orchids and

mmitment made on page 9 that "Where

ears has been that the speed limit on by building a 30 mph link road, attracting live? What analysis has been made of the

Name	Organisation (where applicable)	Agent	Organisation	Please provide any comments you may have on Chapter 1.0 Introduction
Joanne Mitchell				The A19 has already been widened at some cost in terms of physical and mental health and the general well be require resolution regarding noise and air pollution and ought not to be made worse still by this imposition. The road would destroy the meadow. These sad plans they have to ruin one of the most beautiful parts of Middlesbrough not to mention the habitat meadow. Greenspaces are very precious and need to be kept as they are. Years of conservation and preservatio close to the meadow being given to understand it is protected, a greenbelt where no building or any developme have been a designated greenbelt but it was the subject of a Deed of Covenant, the land having been gifted to t perpetuity. A road is being planned through the meadow to service a housing estate. At the end of the day destroying a pristine meadow which is rich in biodiversity and has never been 'treated' wi short of ecocide and vandalism and makes a laughing stock of the council's One Planet Living and green strategi There was always another option, the 'developers' could create an estate loop road similar to the one at Trimdd The council has stated they won't veven pay local residents a penny in compensation for taking our public ameni air and noise pollution, damaging our health. the disruption, destruction, the irreparable damage, and the blatant disregard for people who have lived here i years in the care and preservation, and who will have their lives destroyed, just beggars belief. Residents alread noiseand the pollution inflicted upon them. To think that there are those with the power who lack the empatic onsideration for people who use the meadow and hose who live close by is unbejiovable. The residents in the Ayresome ward would no longer be able to access Mandale meadow from Mandale Road.!! Ayresome ward, including those of us who live a 2 minute walk from the current entrance to Mandale Road.!! Ayresome ward, including those of us houliding process while destroying a pristine meadow which is genetable which prevents us from T
John Baines				I fully support he idea of a country park but without a new spine road as it will destroy the much needed green congestion on Mandale road.

## peing of residents. Issues exist which

at of wildlife that will disappear without the tion work has been invested. People moved ment may ever take place. It may never the people of Middlesbrough in

with pesticides and herbicides, is nothing egies.

don.

enity from us and subjecting us to increased

e and who have been involved during many ady suffer the constant excessive traffic athy and the understanding, or thought and

I.It will impossible for people in the w is because it would involve walking meadow is the issue. All this nonsense m accessing OUR green space.

: "To create a diverse ecosystem" etc when cosystem" on land which has been polluted genuinely a diverse ecosystem containing nap and the legend were included in the

l be destroyed.

w can it possibly be considered in any way

e the proposed road being routed even I and physical health. .. These of course can

Aeadow at the top of the 'plan'. The notice t forgetting the so called Relief Road, to ' ndale Meadow which would discharge ed, actually at the foot of their gardens.

Name	Organisation (where applicable)	Agent	Organisation	Please provide any comments you may have on Chapter 1.0 Introduction
John David Duffy				As the development of housing is solely going ahead on private land, I believe that the masterplan is an exceller an above the local plan to hold developers to account and to ensure the Middlesbrough public are left with a land developers maximising its profits and leaving the people of the town with whats left over
				I fully understand the purpose of the document and support it.
				Need to ensure the One planet principles are adhered to and not a token for this documents.
Judith Harbron				No development
Judith	Friends of			P7, 1.3. The vision for the allocated housing site at Stainsby
Maunder	Mandale,			is a sustainable, mixed and balanced community set
	Greenstuff,			within an outstanding and engaging landscape.
	resident very			The above statement is untrue. There will not be a balanced community as only 5% of the development will com
	local to			remaining 10% to be delivered off site.
	Mandale			Nor is the 'country park' representative of the semi wild natural green space which exists within the existing operation of the semi wild natural green space which exists within the existing operation.
	Meadow			Furthermore, describing Mandale Meadow as a 'mown field' is deliberately misleading as it is well established the
				and contains habitats specific to the requirements of some Red listed endangered fauna not found elsewhere o
				'country park' totally misleading. what you intend creating is a town park much like Albert Park, not a natural c
				P9, 1.3.2, The 'country park' does not enhance the existing open public space, it DESTROYS it by building on we
				requiring further useless, life destroying SuDs and removing vital habitats such as existing woodland and richly of
				array of fauna. It is also likely that flooding will be caused in the gardens of residents of Heythrop and Farley wl p9,1.4 'Is accessed from both the B1380 and A1130
				creating a link road through the development.' There should be no road exiting onto the A1130 which already tailbacks on Mandale Road, Croft Avenue, Levick Crescent and all the local roads which feed into them. The tra
				and Acklam Road causing massive amounts of toxic air pollution on Mandale Road. It cannot take in excess of 1 seriously damaging to the health of residents.
				p10,1.4 'a) relate well to the surrounding geography and
				history of the land, and contribute to the wider
				environmental benefits for the town' This outrageous plan causes major environmental damage for the town a
				natural open public space removed from them and covered in a toxin producing road, no ability to use their ow
				susceptible to toxic traffic pollution, it will cause asthma for a number of local residents. The noise pollution fro
				will be increased exponentially by another road at the bottom of residents gardens. Causing them to suffer grea
				Any plan which kills existing flora and fauna, including mammals such as water voles, newts, hedgehogs and dee
				who is greenwashing his policies while causing environmental destruction.
				p10, 1.4, 'd) respect and exploit already established
				important local and strategic views and vistas' This can't be achieved by destroying Mandale meadow with a ro
				path and numerous other paths and dumping excavated spoil on Mandale meadow.
				p10.1.4, 'i) create a site with identity' the existing BBB valley already has 'identity'. Leave it alone.
				p10, 1.4 'a) creating or redefining a clear hierarchy of routes, streets and spaces'. fine in the new development but leave Mandale meadow alone.
				p10, 1.4 'h) incorporating memorable public art at landmark
				locations'. Fine at the new development but leave our natural space at BBB valley alone. a couple of benches
				p11.1.4 the principle of One Planet Living have been completely ignored when it comes to causing misery to the
				committing ecocide on Mandale meadow. I think MBC have forgotten to read their own greenwashed propaga
				ZERO CARBON emissions!!!! how does bringing an extra 12,000 + vehicles onto a small residential roundabout

llent idea. Their needs to be something over landscape led development, rather than

comprise of affordable housing. The

open public space at Blue Bell Beck Valley. I that Mandale Meadow is richly biodiverse on the BBB valley. I find the description of I countryside retreat.

vet meadow land, causing flooding y diverse meadow which attracts a vast whose gardens back onto the meadow.

dy suffers from traffic congestion causing raffic is stationary between the roundabout f 12,000 more vehicles at rush hour, it is

n as local residents will have their own own covenanted green space if they are from the A19 is already considerable and reatly from both noise and air pollution. deer is ecocide and not worthy of a Mayor

road and a 14ft 9" wide cycle/pedestrian

es on Mandale would be sufficient. the residents of Ayresome ward and aganda. ut create zero carbon? It massively

Name	Organisation (where applicable)	Agent	Organisation	Please provide any comments you may have on Chapter 1.0 Introduction
				increases it. It has been demonstrated that less than 50% of vehicles will be EVs by 2040 which means that MBC stand to be heavily fined by the government for breaching carbon emissions in the Ayresome ward as the new target is 2030 NOT 2050. THINK again and make an estate loop road not a rat run through Mandale meadow. Also, all the construction will create carbon emissions and chopping down trees and destroying meadowland releases all the stored carbon they have absorbed. No road through Mandale. "Zero Waste- The creation of the country park will ensure that on site cut and fill could be reused'by dumping it as 'land forms' on Mandale, disgusting as it kills existing flora and fauna on a pristine meadow. "Sustainable Water- SuDs will be employed in a number of ways and as part of the wider development in order to create low run off rates minimising flooding issues on site.' SuDs are death to wild life. They overflow in wet months, wildlife breeds in them, then dry weather arrives and the wildlife dies - think of tadpoles and invertebrates. They are an ecological disaster. 'Land use and wildlife'. Is that meant to be a sick joke??? you intend to build on a richly biodiverse site yet dare to talk about wildlife? Another sick joke? 'Culture and Community and also improve wellbeing with access to high quality open space. Stopping people from accessing Mandale because of the busy road, air pollution does the opposite of improving wellbeing. Your plan is causing me nightmares and depression because you intend to take away my only accessible greenspace. I have chronic asthma and bronchicetasis so I will be prevented from going to my safe space if you build a road on the meadow. A meadow which was covenanted to the people in perpetuity to improve their health and wellbeing will be destroyed by a road. Another sick joke running counter to the principles of One Planet Living: 'Health and Happiness' will NOT be created by destroying a meadow with a road and creating excessive air and noise pollution and traffic congesti
Julia Povey				We can't control what happens on privately owned land but there should be NO ROAD THROUGH MANDALE MEADOW/WOODS.
Julie Riley				NO ROAD THROUGH MANDALE MEADOW
Kabaser Ajaib	Retailing	Kabaser Ajaib	Retailing	No through road
Kate Bowe			0	Please take the views of the local residents into account. They got this current council elected and will not easily forgive being lied to.
Keith Russell				No road through Mandale Meadow
Keith Young				No road through Mandale, you can do what you like on the private land

Name	Organisation (where applicable)	Agent	Organisation	Please provide any comments you may have on Chapter 1.0 Introduction
Lauren Teate				Page 6 - Introduction, Chapter 1.1, paragraph 1 - Foreword: We do not need more "high quality housing". We n that only 15% of these houses are even affordable. How is this helpful to Middlesbrough? Paragraph 2: We are NOT a city and nobody wants us to become a city. Paragraph 4: The "country park is being created, not for people or wildlife but so that the houses are worth mu is unacceptable. A country park is not what the existing locals want or need and the people already living here a of more council tax. As always wildlife and the environment has come last in your "vision for the future". Chapter 1.4 page 11 - One Planet Living Creating more housing, more roads and encouraging more cars on the proposal. Surely instead of putting a road in, it would make more sense to only put in a cycle route. People will unless the cycle routes are quicker and easier than using a car. A direct cycle route would make it much more a cars and therefore more people will use it. "Sustainable Materials- Although largely controlled by other regulations it is likely that builders using standard house types will use a degree of sustainable materials." - Does this mean that you do not know for certain what materials are being used? If not, then shoul materials obtained? Are they imported? Are they created here in the U.K? These are questions that must be an Nothing is mentioned about how the housing will mitigate the impact on the wildlife in the area. Nothing is me accessible to hedgehogs, for example, by creating a hedgehog highway. Neither are nest boxes or "bricks" mort nest on after all the hedgerows are pulled up and concreted over. It says that the green spaces will benef biodiversity that is already found along Bluebell Beck. How does this plan mitigate the influx of visitors? An incr will have a negative effect on the flora and fauna found here, some of which are extremely sensitive to disturba "Health and Happiness- Improve the natural and urban environment to create healthy and sustainable opportunities to improve econ
Leah Davey				This housing allocation is not necessary and should stop. Any 'country park elements' should remain within the site already under construction and NOT damage the are Meadow or the connecting green spaces by the addition of landscaping features, footpaths, cycle paths, play ed

e need social housing and you have stated more and are more likely to be bought. This re are being completely ignored for the sake the road is going directly against that vill always choose to use a car over cycling, e attractive than battling traffic and lights in puldn't this be followed up? How are answered.

nentioned about making the gardens entioned for birds and bats to roost and d for mental health and recreational nefit the ecosystem or support the ncrease is people and dogs using this areas rbance.

s? How can an extra 3000+ cars on the d by roads is not a healthy or happy place to Park" with a road running through it is not a

area on Mandale Meadow, Newfield equipment or 'desire lines'.

Name	Organisation (where applicable)	Agent	Organisation	Please provide any comments you may have on Chapter 1.0 Introduction
Leigh Martin Sayers				I wanted to comment mainly about the road. But the introduction is so full of consultant-speak it insults the inter- create a vision enhances the natural environment"??? "Creating a unique quality of place"? That is what Ac have now and you are proposing to destroy. "M'bro to be continued to be moulded as a vibrant, modern and m "Competing against the NE"? Most Middlesbrough residents are proud to live in the North East but the only we also says that population growth has been achieved to the south of Middlesbrough - presumably that is because Middlesbrough is a tiny borough. QUESTION: How long can population growth be sustained in Middlesbrough b houses and roads? "Stabilising the population is essential if Middlesbrough is to consolidate its status as the citr Valley isn't a city so it doesn't have a city centre. If we had an elected authority for the Tees Valley we could dec have no idea how this proposal to build a few houses and roads on one of the few remaining green spaces in Mi status as a city.
Liam Harris				Please see sheet 1
Linda Barker				This housing allocation is not necessary and should stop. Any 'country park elements' should remain within the site already under construction and NOT damage the area Meadow or the connecting green spaces by the addition of landscaping features, footpaths, cycle paths, play eq This site allocation will cause SIGNIFICANT detrimental impacts to the existing wildlife site at this location.
Linda Jowers				No road through Mandale medow, i dont see why the need for a country park, the trees and wild life are all we any alterations
Lynn Blagg				Leave site as it is to enable residents and others to use it in its natural state for exercise and pleasure and avoid ageing flora and fauna and avoid excess traffic in the area.

ntelligence. Examples: "Opportunity to Acklam residents are trying to tell you they I modern city"? - It is not a city ...

ve way we want to compete is at football. It use it is where you have built the houses! In before we run out of green space to build city centre of the Tees Valley"?? The Tees lecide where the main centre would be. I Middlesbrough can somehow enhance our

rea on Mandale Meadow, Newfield equipment or 'desire lines'.

well established, its a beautiful area without

id destruction of wildlife habitats and

Name	Organisation (where applicable)	Agent	Organisation	Please provide any comments you may have on Chapter 1.0 Introduction
M. E. Bailey	- abbuenes			The masterplan still shows a spine road running through Mandale meadow which residents protested strongly a devastating impact a spine road would have on the varied habitats on Mandale meadow and on the red and or in very specific habitats on the meadow. The council have failed to take into account how much life has chang pandemic. Many people will not return to working from business premises which will reduce the volume of rus making the Spine Road an unnecessary piece of destruction of habitats on a richly biodiverse meadow. Building a road through Mandale meadow and destroying habitats runs counter to the 'Climate Change' and the
				council has adopted The vision for the 'country park' at Stainsby includes far more houses than Middlesbrough is required to build required as Middlesbrough's population has remained relatively stable over the decades. ONS population figu approximately 1000 people over the next ten years. This population reduction could become even greater if pe dissatisfaction over effectively losing Mandale meadow and the open agricultural views currently enjoyed. The utilised over the lockdowns that the grass was actually worn out, proving how vital this semi wild natural area i
				Data shows Middlesbrough has an aging population and bungalows will be needed more than 3,4 or 5 bedroom balanced community as only 5% of the housing is allocated for affordable housing which, as a deprived industri greatest needs along with bungalows for the elderly. The landscaping strategies in the current masterplan coul development of brownfield sites, providing people with quality houses in natural green spaces to enjoy and as t the town it will make them more attractive to both the young and the elderly. *p6, 1.1 the proposed development at Stainsby will not create a balanced community as 95% of the houses will be bungalows for the ageing population. *p6, 'Middlesbrough Council, Housing Developers, Ward members and local people alike have contributed to the
				have consistently said 'No Road Through Mandale Meadow'. *p7, 1.2 Desk top assessments are not reliable indicators of the wildlife or specific habitats on Mandale meado highlighted rare and endangered flora and fauna. *p8, the Bluebell Beck valley should remain as it is, you cannot 'enhance' natural beauty which has taken decad
				<ul> <li>has.</li> <li>*p8, 1.3.1 'standard' builds are not what is required in 2021 going forwards. All new builds should be designed something which was pointed out in 2018. In 2025 gas heating will be banned in new homes so all new builds a either air source heat pumps or ground source heat pumps installed or other green energy which is available. A will be going much faster and that is untenable in a 'country park'.</li> <li>*p8, 1.3.2, the 'jewel in the crown' is the existing open public space on the Bluebell Beck valley which should re</li> </ul>
				*p9, 1.3.2, The vision of a 'country park' does not enhance the existing open public space, it actively destroys it is currently much valued and appreciated open agricultural land seen from Mandale meadow. The construction existing habitats containing red and orange listed endangered species and goes against the Council's commitme Planet Living'. We need to start protecting nature before it is too late. There is very good documented evidence butterflies and moths on Mandale, all of which are under serious threat if this unnecessary spine road goes ahe as some of the habitats provide the specific needs of certain flora and fauna. Desktop software such as MAGIC
				<ul> <li>site. There is next to no chance of the Council facing legal challenges if it drops the spine road from the LP as of direction is justified.</li> <li>*p9, 1.4 'Enhances the Local Wildlife Site in the north of the site and provides compensatory provision for any la access' this is nonsense, building a spine road on Mandale meadow will destroy local wildlife sites, you can't contain endangered species. There is a name for that - ecocide.</li> </ul>
				All the described benefits of a 'country park' can be achieved without damaging or building on Mandale meado the Bluebell Beck Valley *p10,1.4, The 'country park' does not relate well to the surrounding geography and history of the land if a road

y against in 2018 because of the brange listed endangered species which live nged since 2014 because of the covid 19 ush hour traffic when lockdown ends

he 'One Planet Living' principles which the

d by the government and more than is gures indicate there will be a reduction of people start to move outwards due to e Bluebell Beck valley was so heavily a is to residents mental and physical health.

omed houses. The new estate will not be a crial town, is one of Middlesbrough's uld be used very successfully in the s these brown field sites will be closer to

vill be unaffordable nor is it clear if any will

the future vision for the site' local people

ow, if they were they would have

ades, if not centuries, to mature the way it

ed to be green and energy efficient. This is at the proposed country park should have A speed limit of only 30mph means drivers

remain in pristine condition.

it by the encroachment of houses on what on of a road will destroy a variety of nents to 'Climate Emergency' and 'One nce of newts, water voles, rare birds, nead, they don't and can't "just move on" IC has clearly failed to assess the wildlife on as it has enough evidence to prove a change

r loss of habitat required for highway compensate for wiping out Red listed

low or the existing open public space on

ad goes through Mandale or if excessive

Name	Organisation (where applicable)	Agent	Organisation	Please provide any comments you may have on Chapter 1.0 Introduction
				house building ruins the open agricultural aspect currently enjoyed by residents. The habitats on Mandale whic be replicated in the Stainsby development as they take decades to develop and there will be chemical residues conducive to quickly forming new habitats. Mandale meadow has not been subjected to pesticides and other a value in terms of a place where nature can flourish. Mandale meadow is far from the 'mown field' it has been d proves that site visits with knowledgeable locals as guides is more beneficial to understanding a location than n *p11, 1.4 The Ten One Living Planet principles. The spine road and unnecessary 'development' of the existing o immediately goes against some of the principles adopted by MBC. Land use and wildlife, building a road on MX which have specific habitat requirements which are not replicated elsewhere on the Bluebell Beck Valley and so of complex soil fungi which nurtures specific plants in specific habitats which produce the correct environment ' MBC will significantly raise carbon emissions by releasing stored carbon from felling trees and churning up mear Mandale will raise carbon emissions in the Ayreome ward. Zero Waste, using excavated spoil to form mounds c it on the proposed new estate/country park by all means but leave the Bluebell beck valley and Mandale alone. have not been successful so careful consideration needs to go into developing new SuDs, a large lake, similar to farmland might be a way forward to prevent flooding issues towards Stainsby North. Culture and Community, d create wellbeing for Ayresome ward residents, or the many people from other wards/areas who either live adja other wards, it will actually cause the opposite with more air and noise pollution close to homes which cannot t Indeed, the pursuit of greater council tax harvesting will make residents lives miserable and prevent some resid traffic pollution. Health and happiness, as above, this scheme to damage Mandale will make residents extreme on both physical and mental health. Equity and local
Malcolm Chilvers				Like many people I have neither the time nor inclination to be able to read and absorb the information containe who are being paid to do it, however the second paragraph contains a glaring error - Middlesbrough is not a City call it a city, it has not been granted City status.

nich would be destroyed by a road cannot es on the farm land which will not be r agricultural chemicals which increases it's described as by the Council, it rather n maps which provide aerial views open public space on Bluebell Beck valley Vandale will wipe out endangered wildlife some cannot be replicated by man because nt for endangered wildlife. Zero carbon, eadow land. Building a road through s on rich meadow land is more ecocide. Do e. Sustainable water, SuDs on Mandale to Hemlington lake, on the new estate/old , damaging Mandale meadow will not ljacent to the meadow or travel in from t be mitigated by planting 30cm whips. idents from accessing the meadow due to nely unhappy and have a negative impact and used meadow from Ayresome ward benefit for the local economy.

ned in all these chapters unlike yourselves City. It does not matter how many times you

Name	Organisation (where applicable)	Agent	Organisation	Please provide any comments you may have on Chapter 1.0 Introduction
Margaret Jackson				Page 9 "Provides any necessary off-site improvements to transport infrastructure to ensure that traffic generated by t detrimental impact on the highway network." This solution to access for the new housing development will certainly have a detrimental impact on A1130 whi
				congested at peek times.
				"Enhances the Local Wildlife Site in the north of the site and provides compensatory provision for any loss of ha Unfortunately, though this may be the aim, the "Local Wildlife Site" will not be enhanced by any man-made dev beauty of the meadow and woodland will see, and nothing can compensate for "any loss of habitat" which once
				Page 11
				"Zero Carbon- The design although on the edge of the Middlesbrough Conurbation will ensure adequate reduct It is difficult to imagine how building more houses on the edge of town can result in a reduction in car usage. If be no need to expand the road system. Athough, " A key consideration will be a cycling commuter route throughout the development to allow quicker access to the town centre.", there is already res down Linthorpe Road.
				Page 13 "To do this a series of Site analysis and desktop studies have been undertaken to inform a naturalised approach studies and parameters then inform a framework to define a series of Urban principles in response creating hie enhance local identity and placemaking. "
				For whom is this written? It is difficult to understand what is being explained in this paragraph. What are "lands document open for public scrutiny it should be written in a way that is accessible. (Probably not considered a re nevertheless, I feel, a valid observation.)
Martin Allen				Document attached regarding comments on the Stainsby Masterplan. Overall – inspirational and pioneering regarding the integral use of species-rich grassland combined with SuDs, a cannot stay as planned without reputation loss to council and design consultants, and I think you need to rearra adjacent car-park at the northern end for health and safety reasons. Apologies I've been last minute sending this but it's been difficult to fit in timewise. I've tried to produce positiv
				criticised or to compliment the ideas in the plan (rather than the international concepts shown in the plan) and positive things within the design, but do ask if you need further information from me or if parts of my notes dor
Martin deacy				I would vote for this option
Martin deacy				There is no need for this road just because it was promised in 2014 it can still be stopped if there is a political w
Matthew Shippey				Don't want this. I walk in mandale meadow. Middlesbrough is lacking in green space and you want to build a ro Middlesbrough Council you are a disgrace.

the development does not have a
hich is already busy and can become
habitat required for highway access." evelopment, as anyone visiting the natural nce destroyed will be gone forever.
ction in car usage" If this were the case there would definitely
esistance to having defined cycle lanes
ch to the landscape driven elements. These ierarchies and features to define and
dscape driven elements"? If this is a reason to object to the scheme but
s, abysmal ideas on tree planting that rrange the position of the primary road and
tive existing local examples where I have ad I haven't had time to praise many of the on't make sense.
will

a road through to facilitate new housing.

Name	Organisation (where applicable)	Agent	Organisation	Please provide any comments you may have on Chapter 1.0 Introduction
Michael Lowe				Adopt option 1. The loop road through the stainsbt estate
Michael Miller	Natural England			Please see general comments under chapter 8 responses.
Michael Starford				1.9 The proposed road and cycleway route is obtrusive and bisects the Meadow and woodlands. A screened off road will deter the practice of off-road joy riding.
Michelle Hedger				The loop road option. No road through Mandale Meadow. Use the loop road option. If a road needs to be there make it a narrower ron near the huge 30mph road planned. They can play now in the meadow. They will be hit by a car in this 'country
Mike Conyard				Do not build on this land. This is much needed green space. There are no parks in this area and nowhere for peo- live their lives. I find it disgusting that you propose to build on this beautiful piece of land. Also, who wants to live be worth literally nothing The land is also a buffer zone from the A19 to the residents of Heythrop Drive and be
Miller Homes and Avant Homes	Miller Homes and Avant Homes	Mr Neil Morton	Savills	We welcome the recognition in the foreword of the major opportunity which the Stainsby site allocation provid confirm their commitment towards the timely delivery of the next major phase of the site's delivery in respect of land. In this regard their intention is to work up a planning application in dialogue with the Council with a view to This will be preceded by a formal pre-application enquiry which will be submitted shortly.
				We note the final paragraph at para 1.1/p.6 that future planning applications will be tested against its high stan objections to the masterplan setting a strong vision and design principles, and our Clients are committed to delid development, the masterplan represents design guidance and it should not overly restrict other forms of develor standards and accords with Policy H21 even if this raises some conflict with the more detailed guidance set out Clients' general comments on the document (see later), which have also been made during previous consultation beyond the level of detail that is required of design guidance and appear overly prescriptive. Policy H21 and its policy for the site and any "intentionally high bar" or prescriptiveness which the masterplan sets which exceeds justified.
				We return to the Updated Masterplan itself in our response on Chapter 8, but we are generally supportive of th relates to the remaining southern ownership land. We welcome the inclusion of the Residential Zone on the nor the playing fields and feel that the broad disposition of land uses across the allocated site is now about right.
MrsBarbara Postlethwaite				Don't carry this out.
Nichola Davey				This housing allocation is not necessary and should stop. Any 'country park elements' should remain within the site already under construction and NOT damage the area Meadow or the connecting green spaces by the addition of landscaping features, footpaths, cycle paths, play ec

road of 20mph. My children cannot play ry park'.

people to walk, kids to play and people to b live right next to the A19? These house will d beyond.

vides for Middlesbrough. Our clients ct of the remaining southern ownership w to submission in mid-2021 if not sooner.

andards. Whilst we clearly have no lelivering a high quality, well designed elopment which also achieve high ut in the masterplan. This is noting our tions, that the later chapters generally go ts criteria represents the development plan eds that required by the plan would not be

the masterplan shown on p.13 insofar as it northward side of the link road and south of

rea on Mandale Meadow, Newfield equipment or 'desire lines'.

Name	Organisation (where applicable)	Agent	Organisation	Please provide any comments you may have on Chapter 1.0 Introduction
Nicola Smith				We DO NOT WANT IT!!!! WHY can't you build on areas where you have flatted hundreds of houses but not rebuilt? Keith Road or Marton space we have in Acklam and hundereds of residents rely on this being walking distance. Pre covid the traffic or Cresent is bad enough at peak times without further traffic. You have Acklam Grange Secondary school round t students that also use these roads. This is already a very busy junction without diverting more traffic to it. What health?? Has the past year taught you nothing?? I think having a open greenspace with all the wildlife and plent needed fresh air and been an absolute saviour to hundereds of local residents. This project has not considered there will be very little green left and it will be surrounding a road and housing estate. Absolutely nothing like w FROM ANYONE I KNOW WHO LIVES IN ACKLAM COCO
Nicolas Mitchell				In 1.4 j you recommend a clear span crossing rather than culverting. Why is this? It would less damaging to m happens in Low Lane, Malvern Drive, Trimdon Avenue. How in K. will the local wildlife site be enhanced by driving a road through the middle of it?
Peter Davey				This housing allocation is not necessary and should stop. Any 'country park elements' should remain within the site already under construction and NOT damage the are Meadow or the connecting green spaces by the addition of landscaping features, footpaths, cycle paths, play ec

ton Burn Road??? This is the only green c on mandale Road, Acklam Rd and levick d the corner from the meadow with 1200+ 'hat about adults and children's mental enty of room to exercise and get much ed anything but money. Looking at the plans e we have now. This is NOT ACCEPTABLE

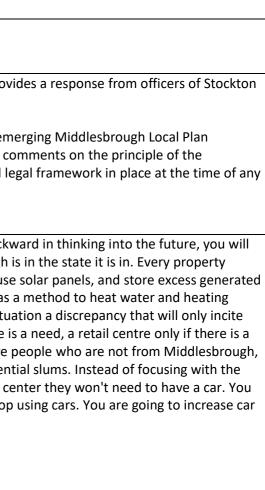
maybe use culverting over the beck, as

area on Mandale Meadow, Newfield equipment or 'desire lines'.

Name	Organisation (where applicable)	Agent	Organisation	Please provide any comments you may have on Chapter 1.0 Introduction
Poppy Bowyer				The name of Saphwood Beck has been spelled Saffwood Beck.
Dowyer				What clientele is this site and houses designed for?
				This road was also supposed to relieve traffic build up? This doesn't seem to address this here.
				How do you feel that this development will work for the surrounding area?
				Will it improve the natural and urban environment directly?
				Have the locals been consulted and have confirmed that these ideas in particular are what would improve their
				Is the development of habitat areas (glades, wetlands, meadows, drainage etc) going to be lead and overseen be employees, Flood mitigation specialists?
				Will these specialists be on site to make sure promises around elimination of harmful runoff and sedimentation throughout the building and development of the project?
				What is the plan for long term grounds maintenance of the "Country Park"?
				Will the local residents be given training and instruction on how to manage an orchard?
				Has there been results from a local survey informing the council that a new school and sports facilities are nece is this idea based off?
				How does this development create more public space than there is now?
		The plan details that the housing development will take approximately 8/9 years alone, how may this impact the roads to and from the A19?		
				If only 5% of the housing on-site is to be affordable, where is the other 10% affordable housing going to be loca
				What is the structural landscaping described to screen the A19?
				How will this project manage to 'Enhance the local wildlife', over leaving more of the area to naturally regenerate
				Who will audit the project and make sure the execution is finished to the standard that is promised?
Rob Atkin				No road through Mandale.
Robert Teate				<ul> <li>1.3) In the intruduction, you call the site a country park and refer to the</li> <li>The vision for the allocated housing site at Stainsby is a sustainable, mixed and balanced community set within</li> <li>Having driven to the housing estate at the Brookfield end the estate is anything but a country park, resembling country park.</li> </ul>
Sean Marshall				Brilliant idea for the local community and the town

eir environment? by Ecologists, Canal and River Trust ion into the water system is adhered to ecessary and needed within the area? What t traffic management of multiple access ocated? erate in the North site? in an outstanding and engaging landscape. ng Ingleby Barwick,s concrete jungle than a

Name	Organisation (where applicable)	Agent	Organisation	Please provide any comments you may have on Chapter 1.0 Introduction
Simon Grundy	Stockton on Tees Borough Council			Thank you for consulting this Council on the 'Stainsby Country Park and Masterplan' document. This email provi on Tees Borough Council.
				It is noted that the site has been allocated in the existing Local Plan (2014) and that the latest version of the em- intended for this allocation to be retained. Given the existing Local Plan designation, officers do not have any co development and trust that any subsequent development proposals will be considered against the policy and le application.
Sofia Torre				You want Middlesbrough to be the same as other town in modern aspect living, but you all seem to be so backw allow developers decide what they use to build the properties. You just can't see it, no wonder Middlesbrough i should recycle its rainwater and use minimal from Northumbrian with underground tanks, each house must use energy to be used in the evening, the only cars on site are electric with electric charge points, use air pumps as systems mandatory. Social housing small houses not your 4 to 5 bedrooms, you are creating a them and us situal rather than create communities. You do not expect small children because you will only build a school if there is need. This is so not for those who earn £32,000 to £38000 a year this is for people who are earning a lot more p for southerners to buy and rent out, and potentially have the properties trashed and then a derelict site, potent properties we have in Middlesbrough. Re-cyling those properties and with new developments close t the city ce set out bus links, how about improving the service for existing residents, that run frequently so people can stop usage and don't care for the existing residents.
Sonia Bowler				The road design shows it coming out at a small roundabout on the A1130 which already suffers from a lot of tra Heythrop Drive extremely difficult, particularly at the exit nearest the A19. This will only be exacerbated by the mins at this junction to get out and get to work on a morning.
				All this building and concrete will have detrimental effects to the surrounding becks and their flora and fauna.
				No road through Mandale Meadow!
Stacey baillie		Stacey.baillie @icloud.com		What are you introducing, there is no details
Stephanie				No road through public greenspace. Mandale meadow was gifted to the town under a deed of covenant in perg
Atkin				greater than it has ever been and yet it is being stamped all over?
				The vision for a country park sounds sterile, contrived, idealised to the point of lunacy. Where are the cars in the other country parks have such a central feature? This is purely and simply the loss of semi-mature woodland for matter) of sapling whips along a stretch of concrete.
Stephen Connors				Thoughts previously mentioned.

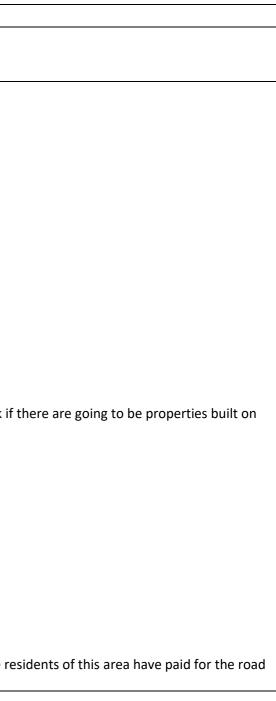


traffic congestion that makes getting out of ne new road. I can already wait up to 10

erpetuity. The need for this protection is

the glossy images? 12,000 a day? Which for 'any number' ( for it really doesn't

Name	Organisation (where applicable)	Agent	Organisation	Please provide any comments you may have on Chapter 1.0 Introduction
Steven				Page 10 Middlesbrough Urban Design Guide
Brown				Sections d) respect and exploit already established
				important local and strategic views and vistas;
				Five foot wooden fence between my property and the new builds
				e) relate to the scale (height and massing) of the
				surrounding buildings;
				Large 5 bedroom houses being built next to my single storey property.
				g) consider the current building line;
				Large 5 bedroom houses being built next to my single storey property.
				h) ensure satisfactory measures are incorporated
				in the design and location of the development
				to minimise the effects of noise from any
				existing or potential sources nearby;
				Major road proposed to pass near my property
				The residents have a sceptic tank that discharges into Weightman land, how do we continue to use our tank if
				the discharge area
		Legibility, clear definition of public/private realm		
			Buildings and the spaces between them should work	
				together to create key recognisable events and
				places that are easy to navigate through. Spaces are
				most successful when it is easy to identify who is
				meant to use them.
				k) forming easily recognisable and clear
				delineation between private and public land
				through the use of boundary treatments where
				appropriate.
				How will the access be gained to the new development with respect to residents of Stainsby Hall Farm . The res
				upkeep
stewart jones	s			Super



Name	Organisation (where applicable)	Agent	Organisation	Please provide any comments you may have on Chapter 1.0 Introduction
Thomas Maunder				Residents raised serious concerns in 2018 over the devastating impact a spine road would have on the red- and live in very specific habitats on Mandale Meadow. The council have failed to take into account how much life ham uch greater level of working from home will persist after lockdown, rendering the spine road an unnecessary meadow.
				This approach will contribute to climate change and contradicts the council's 'One Planet Living' principles.
		The vision for the 'country park' at Stainsby includes far more houses than Middlesbrough is required to build b required; ONS population figures indicate that Middlesbrough's population will decrease over the next ten year loved communal space may in fact increase this population loss. These semi-wild natural areas have been used residents mental and physical health.		
				Data shows Middlesbrough has an ageing population and bungalows will be needed more than 3,4 or 5 bedroo balanced community as only 5% of the housing is allocated for affordable housing which, as a deprived industri greatest needs along with bungalows for the elderly. The landscaping strategies in the current masterplan could development of brownfield sites, providing people with quality houses in natural green spaces to enjoy and as the town it will make them more attractive to both the young and the elderly.
				*p6, 1.1 the proposed development at Stainsby will not create a balanced community as 95% of the houses will be bungalows for the ageing population.
			*p6, 'Middlesbrough Council, Housing Developers, Ward members and local people alike have contributed to the have consistently said 'No Road Through Mandale Meadow'.	
			*p7, 1.2 Desk top assessments are not reliable indicators of the wildlife or specific habitats on Mandale meador highlighted rare and endangered flora and fauna.	
		*p8, the Bluebell Beck valley should remain as it is, you cannot 'enhance' natural beauty which has taken decad has.		
				*p8, 1.3.1 'standard' builds are not what is required in 2021 going forwards. All new builds should be designed to something which was pointed out in 2018. In 2025 gas heating will be banned in new homes so all new builds a either air source heat pumps or ground source heat pumps installed or other green energy which is available. A will be going much faster and that is untenable in a 'country park'.
				*p8, 1.3.2, the 'jewel in the crown' is the existing open public space on the Bluebell Beck valley which should re
				*p9, 1.3.2, The vision of a 'country park' does not enhance the existing open public space, it actively destroys it is currently much valued and appreciated open agricultural land seen from Mandale meadow. The construction habitats containing red and orange listed endangered species and goes against the Council's commitments to 'C Living'. We need to start protecting nature before it is too late. There is very good documented evidence of new and moths on Mandale, all of which are under serious threat if this unnecessary spine road goes ahead, they do the habitats provide the specific needs of certain flora and fauna. Desktop software such as MAGIC has clearly f is next to no chance of the Council facing legal challenges if it drops the spine road from the LP as it has enough is justified.
				*p9, 1.4 'Enhances the Local Wildlife Site in the north of the site and provides compensatory provision for any le

nd orange-listed endangered species which has changed since 2014 due to COVID-19. A y destructive force on a richly biodiverse

by the government and more than is ars. Destroying the environment of a muchd heavily over lockdown and are critical to

oomed houses. The new estate will not be a crial town, is one of Middlesbrough's uld be used very successfully in the s these brown field sites will be closer to

vill be unaffordable nor is it clear if any will

the future vision for the site' local people

ow, if they were they would have

ades, if not centuries, to mature the way it

d to be green and energy efficient. This is at the proposed country park should have A speed limit of only 30mph means drivers

remain in pristine condition.

it by the encroachment of houses on what on of a road will destroy a variety of existing 'Climate Emergency' and 'One Planet ewts, water voles, rare birds, butterflies don't and can't "just move on" as some of y failed to assess the wildlife on site. There gh evidence to prove a change of direction

loss of habitat required for highway

Name	Organisation (where applicable)	Agent	Organisation	Please provide any comments you may have on Chapter 1.0 Introduction
				access' this is nonsense, building a spine road on Mandale meadow will destroy local wildlife sites, you can't cor endangered species. There is a name for that - ecocide.
				All the described benefits of a 'country park' can be achieved without damaging or building on Mandale meador the Bluebell Beck Valley
				*p10,1.4, The 'country park' does not relate well to the surrounding geography and history of the land if a road house building ruins the open agricultural aspect currently enjoyed by residents. The habitats on Mandale whic be replicated in the Stainsby development as they take decades to develop and there will be chemical residues conducive to quickly forming new habitats. Mandale meadow has not been subjected to pesticides and other a value in terms of a place where nature can flourish. Mandale meadow is far from the 'mown field' it has been d proves that site visits with knowledgeable locals as guides is more beneficial to understanding a location than n
				*p11, 1.4 The Ten One Living Planet principles. The spine road and unnecessary 'development' of the existing of immediately goes against some of the principles adopted by MBC. Land use and wildlife, building a road on Mar which have specific habitat requirements which are not replicated elsewhere on the Bluebell Beck Valley and so of complex soil fungi which nurtures specific plants in specific habitats which produce the correct environment MBC will significantly raise carbon emissions by releasing stored carbon from felling trees and churning up mea Mandale will raise carbon emissions in the Ayreome ward. Zero Waste, using excavated spoil to form mounds of it on the proposed new estate/country park by all means but leave the Bluebell beck valley and Mandale alone. have not been successful so careful consideration needs to go into developing new SuDs, a large lake, similar to farmland might be a way forward to prevent flooding issues towards Stainsby North. Culture and Community, of create wellbeing for Ayresome ward residents, or the many people from other wards/areas who either live adja other wards, it will actually cause the opposite with more air and noise pollution close to homes which cannot be Indeed, the pursuit of greater council tax harvesting will make residents lives miserable and prevent some reside traffic pollution. Health and happiness, as above, this scheme to damage Mandale will make residents extremed both physical and mental health. Equity and local economy, there is no equity in taking away a much loved and residents in order to give more land to new estate home owners. The impact of building only has a short term b
Tony slater	MJBON/A			Second paragraph of the introduction, when did Middlesbrough become a city?
				The last time I looked at this now updated report there have been significant changes, trends that appeared to
				Where did these figures come from? Have the concerns regarding atmospheric pollution suddenly disappeared and it is now safe to breath the increative final chapters are not clear enough but strongly suggest that a large road is going to be added to the roundad dual carriageway?What will its speed limit be?How close is it to the rear gardens facing the road?This report is a from the previous master plan.Its worth repeating,many people didn't want a through road to be associated wir response would be to have the road conclude at the park.This would reduce the amount of vehicular traffic sign instead of increasing them.
Trevor King				We can't control what happens on privately owned land but we want NO ROAD THROUGH MANDALE MEADOW/WOODS.

compensate for wiping out Red listed

low or the existing open public space on

ad goes through Mandale or if excessive ich would be destroyed by a road cannot es on the farm land which will not be agricultural chemicals which increases it's described as by the Council, it rather maps which provide aerial views

open public space on Bluebell Beck valley landale will wipe out endangered wildlife some cannot be replicated by man because at for endangered wildlife. Zero carbon, eadow land. Building a road through on rich meadow land is more ecocide. Do e. Sustainable water, SuDs on Mandale to Hemlington lake, on the new estate/old damaging Mandale meadow will not djacent to the meadow or travel in from t be mitigated by planting 30cm whips. Sidents from accessing the meadow due to hely unhappy and have a negative impact on ad used meadow from Ayresome ward to benefit for the local economy.

o be going down are now going up.

reased exhaust gases. The maps situated at dabout located at Mandale. Is this road a s simply duplicating concerns evidenced with the country park. An alternative gnificantly affecting the levels of pollution

-	de any comments y	-	-	
Name	Organisation (where applicable)	Agent	Organisation	Please provide any comments you may have on Chapter 1.0 Introduction
Val Young				No road through the meadow.
Vanessa collett				You skirt around the subject, your selling an ideal but failing to make clear the number of houses on the site. The designs showing the green space but not where the houses are. I feel you are trying to blindside us in to thinking to provide leisure space for the community when in fact your building almost 2000 homes, a major road throug the pressure on the transport system. To try and flower it you talk about adding a community orchard which will the site.
	ML Retail Ltd	Matthew Sobic	Savills UK LTD	The Vision included at Section 1.3 of the Masterplan confirms that: 'The vision for the allocated housing site at Stainsby is a sustainable, mixed and balanced community set within that includes the creation of a new country park, providing over 1500 new homes. This iteration of the masterpl greater detail and clarity around these themes.' It is important to note that the Masterplan area for Stainsby does not include all of the land either within the Br The Masterplan covers the section outlined in red in Figure 1 below, and not the residential development that h section of the defined Brookfield allocation, which has provided 343 homes under Permission Reference M/FP/0

The headline of stainsby country park with king this is the development of green space ough the middle that isn't going to relieve will be the odd fruit tree dotted through

in an outstanding and engaging landscape, rplan seeks to flesh these out and provide

Brookfield allocation as defined by the HLP. t has been delivered at the south east P/0572/11/P.

# Question 3 – Please provide any comments you may have on Chapter 2.0 Site Analysis

Name	Organisation (where applicable)	Agent	Organisation	Please provide any comments you may have on Chapter 2.0 Site Analysis
Alexander Henegan				Attention is rightly given to bio-diversity and wildlife. Risk of flooding is also mentioned. In January a to Mandale Road has been very wet and marshy. Air quality will be a major consideration given the and noise from major roads will be hard to exclude from areas where people are living and taking ex
Aji Varghese		Aji Varghese		Good
Alan Liddle	Stainton and Thornton Parish Council			One omission from the site analysis is the fact that the development NEEDS to be connected via foor development OVER the A174 to link up with the footpaths to Stainton Low Wood footpath MID011 a
Alan Turley				<ul> <li>Environmental Impact: The Masterplan document states "The character of the development will be importance of nature. It will enhance and extend existing habitats" What evidence have the council currently utilised as farm land serves to provide a natural habitat for a variety of species including de suspicious of humans and avoid contact wherever possible. To suggest that they will happily co exist inaccurate. They will be displaced from the last remaining natural habitat. Local reports already indisighted in urban areas in the neighbouring Borough. Deer alongside a road with a high volume of tra and motorists.</li> <li>The existing hedgerows that provide and have provided a home for other animals for over a hundrer already been on the existing phases.</li> <li>The building of houses in place of farm land will never alter the carbon footprint of the town for the needed natural drainage which will be lost should the development go ahead. It's also safe to assur one car and will be drawing resources such as gas and electricity. How does any of that equate to m targets.</li> <li>Historical Impact: The existing land has been farmed for over a hundred years and is the last remain the Acklam area. The council has already permitted building on other previously farm land in the tow Hambleton to Thornaby. To allow this development to take place will rob future generations of the and the nature that co exists within the land.</li> </ul>
Amanda Stevenson				The proposed road through Mandale Meadow will have a devastating impact on the wildlife and hal enjoyment of the public who currently use it.
Amy Lord				2.4 site views states that Mandale meadow is mown grass - this is not the case. This meadow and th with the grass cut once or twice a year. They are wild meadows, not maintained parkland. On page 2 within Bluebell Beck." I live beside the beck and we have seen bats in the area.

y and February of this year the area nearest ne proximity of the A19 to the development exercise.

ootpath and cycle-way from the L1 and Low Lane.

be defined by the landscape setting and the cil got that this is achievable ? The land g deer and foxes. Both species are naturally kist alongside this development is clearly ndicate that deer have been displaced and traffic is a recipe for disaster for both them

red years will be wiped out as they have

he better. The current fields provide much ume that each house built will have at least meeting the councils reduced carbon

aining example of the agricultural heritage of town stretching from the borders of ne opportunity to see the land being worked

habitat and will prohibit wellbeing and

the surrounding fields are usually left wild, ge 21, you note 'bat species are expected

Name	Organisation (where applicable)	Agent	Organisation	Please provide any comments you may have on Chapter 2.0 Site Analysis
Andrea Spooner				Site analysis is never objective when trying to promote something that you are trying to sell it all about from another angle-currently, we have a wide open unspoilt wildlife habitat space used by many low wellbeing but looking at the site analysis we lose a vast area of this area of natural beauty.
angela barber				AS a resident of this area, I fear my house value will lower so close to this new road. There will be No where to walk my dog There would be Little or no space for children to play safety in area An area to exercise my self and enjoy picnics with the family Local wild life will loose there home and endangered species plants and animals will loose there env Why should be suffer ill health because of further pollution We pay council tax for green space- will our council tax lower-expect not Increased noise during the day and night- lack of sleep and depression result All you want to do is provide new access road to the estate- why cannot they come around down do always has happened. I feel the new road will increase traffic into Middlesbrough through our area. I do not want or need the road as I do not drive- I doubt it will be included on the bus route, so it do In fact everything about it is BAD
Angela O'Byrne				Hands off our meadow!
Barbara Keville				2.0 Site Analysis. Fig 8 Species As a bird serious watcher who has spent a great deal of time during Lockdown walking around the p seen a multitude of species not listed to name just a fewSiskin, tree creeper, bullfinch, chaffinch, sparrow hawk, buzzard, jay, blackcap, chiffchaff and white throat. You mention redshank and I dout habitat suitable to support a wader species.
Barry pinkney				Country park no
bernard smith				where all the water going
Beverley cooper				Cant access plan
Carol Newmarch				I object to the whole plan
Carolyn Dodds				2.10. Noise pollution is a cause of great concern and mitigation needs to be scrutinised.

## about the income generation. Look at it / local residents for exercise and mental

nvironment

downside and Acklam road instead as ea. does me no good.

e proposed housing developments I have ch, sparrow, great spotted woodpecker, oubt very much that there will ever be

Name	Organisation (where applicable)	Agent	Organisation	Please provide any comments you may have on Chapter 2.0 Site Analysis
Catherine Howell (Boyle)				<ul> <li>2.3 The MBC owned land was under covenant to be kept as green open space for the people of Mide without adequate public consultation at the time.</li> <li>2.5 The MBC owned land is frequently flooded and impassible. Use of heavy machinery will compace problems.</li> <li>2.6 Site access - the access car park to the north is currently used as an informal 'park and ride' facili Additionally, pedestrians use this route to move between Middlesbrough and Thornaby for commut would this be accommodated? The route is currently very unsafe due to the number and speed of v Cycling across the Mandale Roundabout is very dangerous.</li> <li>2.8 "Retain trees where possible" - arbitrary. MBC is undergoing a programme of extensive tree plan mature trees given the climate emergency already acknowledged by MBC and this is not compatible or the OPL framework.</li> <li>2.9 The traffic noise and air pollution from the A19 and A174 are already unacceptable to local resid make it impossible to walk or cycle comfortably. The traffic noise can be heard from my residence a The easiest, cheapest and most effective mitigation for these issues is to not develop the space at al 2.10 "Site is not in a conservation area" but it is a site of high conservation value.</li> <li>p20 "Low site biodiversity." Sightings of (amongst others) dingy skipper butterflies, newts and bee compared to the space at al 2.10 "Low site biodiversity." Sightings of (amongst others) dingy skipper butterflies, newts and bee compared to the space at al 2.10 "Low site biodiversity."</li> </ul>
Charlotte McAdam				2.6 - page 17 - you state that the North access onto Mandale roundabout "has the potential to be ere entrance to the proposed Country Park. It already serves as access to the green space for dog walker retained and enhanced in its function." This suggests that the access point is not necessary, and that Way would be sufficient. The idea that this space would be retained and enhanced in its function is I area would render it almost useless in its purpose as an area for dog walkers. It would make it unsafe speed restrictions put in place. It would devalue the area for local residents. The diagram below show on Low Lane, with two divergences. A loop could be created there for the new houses, leaving the N

ddlesbrough. This covenant was lifted

act the earth and cause greater flooding

ility too. How will this be accommodated? uting and to access shopping facilities. How f vehicles using the dual roundabouts.

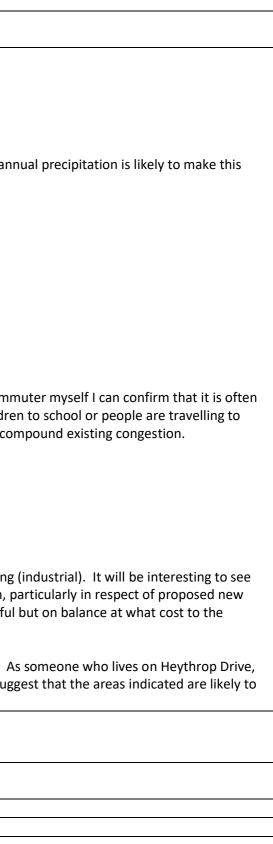
lanting. It is not acceptable to remove any le with either the proposed Green Strategy

idents. The fumes on Mandale Roundabout at all times (approx .5 miles from the A19). all.

orchids are noted locally.

enhanced to serve as an additional ters and the local community and will be at the singular access point on Jack Simon s laughable; a road running through the afe for dogs and wildlife, regardless of the nows one access road onto the roundabout Meadow as it is.

Name	Organisation (where applicable)	Agent	Organisation	Please provide any comments you may have on Chapter 2.0 Site Analysis
Chris King				'There is a small area of the site that has been
				identified as a flood risk zone, predominantly along
				the course of Blue Bell Beck and particularly just
				before it is culverted under the A19; at the highest
				point of the tidal reach.'
				Anticipated sea level change as a result of global warming, coupled with an expected increase in and area of potential flooding increase significantly in time.
				'North Access
				The northern access point is from the existing Mandale
				roundabout where there is already an access to a small
				car park. This car park has the potential to be enhanced to
				serve as an additional entrance to the proposed Country
				Park. It already serves as access to the green space for dog
				walkers and the local community and will be retained and
				enhanced in its function. '
				As mentioned above, the proposed access point is already over burdened with traffic and as a comm
				very busy and challenging to negotiate particularly at times such as when parents bring their childre work. Adding a further entrance with yet more traffic is clearly a very poor solution and likely to con
				2.9 Air Quality and Easements
				' The most significant issues regarding air quality is
				anticipated to be traffic noise from the surrounding
				roads. The A19 & A174 both have high volumes of traffic.'
				The quality of the air in the Acklam area is often filled with noxious odours and the smell of burning how the new development will prevent any further contribution to current atmospheric pollution, p industrial units. Providing new areas of woodland as part of the development will clearly be helpful existing woodland areas.
				I notice with interest the limited area that has been identified as being subject to noise pollution. A we are well aware of the present roar of traffic from the A19 and I would therefore respectfully sug
				be much, much greater.
Christine King				We can't control what happens on privately owned land but we want NO ROAD THROUGH MANDALE MEADOW/WOODS.
Claire Boyd				We can't control what happens on privately owned land but there should be NO ROAD THROUGH MANDALE MEADOW/WOODS.
Claire Di Cicco				No to a road.
CLAIRE KANE		+		The road will destroy a meadow the a19 is in close proximity to use
				The road will destroy a meadow the ars is in close proximity to use



Name	Organisation (where applicable)	Agent	Organisation	Please provide any comments you may have on Chapter 2.0 Site Analysis
Claire Wilks				<ul> <li>2.8 Accessing the site to construct a road will result in heavy machinery destroying natural habitats of Although the trees are not perceived as being 'mature' they are very old with an abundance of wildl discovered.</li> <li>2.11 As mentioned with the map from 1853, the landscape has thankfully not changed. Imagine the flora would be destroyed by changing this area. Sadly, the ancient woodland on the Middlesbrough and roundabout running through it already and is now disconnected from the site.</li> <li>2.5 The building could also cause more flooding along the existing *no figure 10 to see 'development of peripheral areas' pg21</li> <li>Species: there are many species of birds such as the 'tree creeper' which I saw recently, that will not the road do ahead. There are so many species that are unknown across the whole area.</li> </ul>
Colin and Morag Bailey				<ul> <li>*p15, 2.3 Farmer Pearson should not be forced into selling the farm he loves through compulsory priviews over his agricultural land enhance the green wedge which we have.</li> <li>*p16, 2.4. it is deliberately misleading to refer to Mandale meadow as "a mown field". It is a meador hay harvesting.</li> <li>*p18, 2.5. Flood risk is raised at the lower reaches of the beck even more as agricultural land is built</li> <li>*p18, 2.6 For the reasons mentioned in the response to the Introduction there is no necessity for a and exit onto the A1130, a loop road for the estate is entirely sufficient due to changes in lifestyle sin</li> <li>*p18, 2.7, some of the undocumented PROWs through Mandale meadow are highly prized by reside not surfaced and bring you closer to nature with good views of a variety of insects, one is so enchant residents. This path cannot be seen on aerial maps. There is a gravel path from Mandale to Newfiel community. Any path building on the existing open public space will degrade the site.</li> <li>*p19, 2.8. The ribbon of trees starting from Mandale may only be semi mature but it has taken 30 to growth. Felling any of them is unacceptable for a number of reasons, a) you can't replace semi matur which will die) as they cannot soak up water, absorb carbon, emit oxygen or provide easement for n</li> <li>*19,2.9 The trees which provide easement on the Northern sections, i.e. Farley Copse and Mandale is and residents already find it too intrusive. Building a road through Mandale meadow will massivel more so if you fell the trees which provide a small degree of easement. A road even closer to reside for them.</li> <li>*p19, 2.10 Mandale meadow should be awarded Conservation status because of the endangered space of the endangered space</li></ul>
				p3
				<ul> <li>*p20, 2.11, Fig 2, It isn't true that most of the existing woodland would remain if a road is ploughed twould be lost.</li> <li>Fig 5, it is totally untrue to say there is low biodiversity on the northern section as Mandal are of the whole of the Bluebell beck valley as can be seen from the greenstuff response to the 2018 Fig 8, this proves how inadequate a desktop survey is. It is only showing tree sparrow and the wildlife maps and keys on Greenstuff file section.</li> </ul>
Dennis Mccabe				My only problem is the location of the road onto Mandale Rd.
Emily quinnt				No road necessary. Do you want people and animals to get run over?

ts for many wildlife across the open spaces. Idlife that may not have yet been
ne amount of habitats for wildlife, trees and gh side has already been built in as the A19
not remain if machinery and development of
y purchase, it's just plain wrong and the
adow and the photo (view 1) was taken at
uilt on. or a road to go through Mandale meadow since the covid pandemic idents precisely because they are narrow, anting it is named 'the fairy path' by field which adequately serves the local O to 40 years for them to achieve that ature trees with small whips (many of r noise and air pollution from the A19. le woodland don't ease the traffic noise as it vely increase the noise pollution and even dents properties will make life intolerable
ed through Mandale meadow as much of it
dale meadow is the most richly biodiverse 118 consultation. nd lapwing on Mandale meadow. Please see

Name	Organisation (where applicable)	Agent	Organisation	Please provide any comments you may have on Chapter 2.0 Site Analysis
Geoffrey Payne				Page 18 2.6 Site Access: No mention is made of the congestion problems on the A1130, it merely concentrates on the car page
Gill Mollard				This housing allocation is not necessary and should stop. Any 'country park elements' should remain within the site already under construction and NOT dam Newfield Meadow or the connecting green spaces by the addition of landscaping features, footpath lines'.
Glen Instone				Pg 17: View 5 is not part of the plan so why is it shown? This is a privately owned paddock.
				Pg 24: 2.17 Retained views for who exactly? Are you suggesting any additional tree planting to at lea
Graham Hadfield				On page 15 it is stated "Due to bordering the A19 and A174 the site itself is isolated from the neight inaccessible to public access." That is patently untrue as there is daily public access by the public, ta beauty of a real (as opposed to manufactured) country park. The blatant falseness of the statement "Middlesbrough Council own the public accessible land to the East which incorporates the Green Op Beck.". Further confirmation is provided by the statement on page 18 "Within the council owned Pu of footpaths that are well used by the local community". Page 18 states "There is a small area of the site that has been identified as a flood risk zone, predom and particularly just before it is culverted under the A19; at the highest point of the tidal reach.". It meadows become saturated and marshy following the regular periods of prolonged wet weather th a feature of the wider landscape including the Acklam Grange School field and the lower lying area of the north of Mandale Road. How can it be claimed that flood risk has been properly considered whe Page 18 states that "There are only two potential access points to the site.", one of which is via Jack A1044). That is patently untrue as it ignores the existing farm access roads which exit the site via a b the A19 and via a bridge over the A174 to the B1380 alongside the Sporting Lodge. Those exits are c site as they already exist and fulfil that function. For example, the single track road bridges could eit be light controlled (as are many other bridges in England). Page 18 states that the existing car park at the north end of the site will be retained. It completely fn has recently (since the publication of the 2018 Masterplan) had wooden fences replaced by metal o installed was the use of the meadows by drug couriers using off road motorcycles and quad bikes w years because of poor maintenance of fencing at Mandale car park. That lack of maintenance was ta 2019, which caused distress to residents and other users of the meadows and expense to the counc mess. Tho
				<ul> <li>Page 19 claims that "Although there are the occasional mature trees much of the woodland is relatively Mandale Meadow may not be hundreds of years old it is many decades old so it is totally misleading whether relatively or not. What is certain is that it would take many years for new planting to reach existing trees to be destroyed by driving a road through the existing woodland.</li> <li>Page 19 claims that the proposals will mitigate noise pollution. No provable evidence to support that shows that the same sorts of measures along the A19 both north and south of Mandale Road do not properties in Downside Road, Heythrop Drive and surrounding roads.</li> <li>Page 19 states that "Two large sewer pipes pass under the site and no development can be built with the same sorts of measures along the site and no development can be built with the same sorts of measures places and surrounding roads.</li> </ul>

bark.

mage the area on Mandale Meadow, ths, cycle paths, play equipment or 'desire

#### east keep some privacy?

hbouring green field land and is currently taking exercise and enjoying the existing nt is confirmed by the statement alongside Open Spaces, Woodland and Blue Bell Public Open Space land there are a number

ominantly along the course of Blue Bell Beck It makes no mention of the fact that the that occur. It makes no mention that this is a of the public field bordering the A19 to hen those factors are not even mentioned? ck Simon Way (which connects to the bridge over the A19 to the A1130 west of obviously potential access points to the either be replaced by wider bridges or could

fails to address the fact that the car park ones. One reason that the fences were which the beck valley was plagued with for taken advantage of by travellers in August ncil to fund the clearing up of the resultant

itnessed trying to gain access as recently as and Downside Road. Building a road which attendant expense and damage to the new be built from the site of the current car

tively new". Whilst the woodland bordering ng to describe it in any way as "new", th the same level of maturity were the

hat claim is provided. Real life experience not prevent road noise disturbance to

vithin their easements.". Note that the

Name	Organisation (where applicable)	Agent	Organisation	Please provide any comments you may have on Chapter 2.0 Site Analysis
				<ul> <li>statement "no development" is not qualified and building of a road is obviously development. It is a "Easement around sewer pipe throughout the site will restrict certain uses and landscaping approach shown on Page 12 would involve it being built over both pipes, obviously within their easements and and marshy following the regular periods of prolonged wet weather that occur.</li> <li>Page 20 states, without qualification, "Existing woodland will be retained and enhanced". That comproposed route of the road will destroy mature trees at the north of the site.</li> <li>Page 20 states "Bluebell Beck however has the potential to deliver significant environmental benefit including woodland, wetlands, grassland and riparian habitats and has a high priority." Bluebell Beck destruction of the existing habitats hardly enhances the potential to deliver significant environmentation.</li> <li>The note on species on page 21 mentions a mere fraction of the wildlife species which currently inhat that insufficient work has been done within the exercise undertaken by Gradon Architecture and Val approximate and accurate inventeor of avieting wildlife species (as annotate by Gradon Architecture and Val approximate and accurate inventeor of avieting wildlife species (as annotate by Gradon Architecture and Val approximate and accurate inventeor of avieting wildlife species (as annotate by Gradon Architecture and Val approximate and accurate inventeor of avieting wildlife species (as annotate by Gradon Architecture and Val approximate and accurate inventeor of avieting wildlife species (as annotate by Gradon Architecture and Val approximate and accurate inventeor of avieting wildlife species (as annotate by Gradon Architecture and Val approximate and accurate inventeor of avieting wildlife species (as annotate by Gradon Architecture and Val approximate and accurate inventeor of avieting wildlife species (as annotate by Gradon Architecture and Val approximate and accurate inventeor of avieting wildlife species (as annotate b</li></ul>
				complete and accurate inventory of existing wildlife species (as opposed to those which just happen MAGIC website)? Page 24 claims that the plan "highlights potential conflicts and opportunities to be resolved by furthe illustrate that the highlighting is lacking in many respects (including, apparently, the initial specificati Valley Environmental) and can not be relied on as a solid foundation for further design without signif shortcomings.

admitted on the same page that aches.". The revised route of the road as nd on ground which becomes saturated

mmitment can not be achieved when the

fits in the form a of a wide range of habitats ock already incorporates such habitats. The ntal benefits.

habit the publicly owned land. It is obvious /alley Environmental to establish a en to have been recorded on the DEFRA

ther design.". The various points above ation given to Gradon Architecture and mificant revision to remedy its

Name	Organisation (where applicable)	Agent	Organisation	Please provide any comments you may have on Chapter 2.0 Site Analysis
Graham Hadfield				This is an addendum to my comments submitted on 5 February, 8 February and 22 February. Please contradictory/inconsistent points in the "Masterplan" which are listed below are fully resolved in the
				Statement: "Due to bordering the A19 and A174 the site itself is isolated from the neighbouring greated to public access."
				Reality: There is daily public access by the public, taking exercise and enjoying the existing beauty of country park. This is confirmed by the statement alongside "Middlesbrough Council own the public incorporates the Green Open Spaces, Woodland and Blue Bell Beck." and the statement on page 18 Space land there are a number of footpaths that are well used by the local community".
				Statement: "There is a small area of the site that has been identified as a flood risk zone, predomina and particularly just before it is culverted under the A19; at the highest point of the tidal reach.". Reality: As current ground conditions demonstrate, the the meadows become saturated and marshy prolonged wet weather that occur. There is no mention that this is a feature of the wider landscape and the lower lying area of the public field bordering the A19 to the north of Mandale Road.
				Statement: "There are only two potential access points to the site.", one of which is via Jack Simon N Reality: The Stainsby Link Road Initial Option Assessment Report shows more than two access point the B1380 alongside the Sporting Lodge.
				Statement: "Although there are the occasional mature trees much of the woodland is relatively new Reality: Whilst the woodland bordering Mandale Meadow may not be hundreds of years old it is may to describe it in any way as "new", whether relatively or not.
				Statement: Page 19 claims that the proposals will mitigate noise pollution. Reality: People in existing houses to the east of the A19 suffer noise pollution already. Statement: "Two large sewer pipes pass under the site and no development can be built within thei Reality: Building of a road across the route of the sewer pipes (which is obviously development) is p
				Commitment: "Existing woodland will be retained and enhanced". Reality : The proposed route of the road will destroy mature trees at the north of the site.
				Statement: "Bluebell Beck however has the potential to deliver significant environmental benefits in including woodland, wetlands, grassland and riparian habitats and has a high priority." Reality: Bluebell Beck already incorporates such habitats which will be destroyed by culverting.
				Statement: The plan "highlights potential conflicts and opportunities to be resolved by further desig Reality: That statement, in itself, highlights the fact that the current design is based on drastically in
Helen McGregor				<ul> <li>While the fields have relatively low biodiversity, a road through the back area would be detrimental there.</li> <li>Drainage into the beck would also be reduced as the lower lying end of the meadow and woods are the ponds were built.</li> </ul>

se ensure that each of the the final consultation report. reen field land and is currently inaccessible of a real (as opposed to manufactured) ic accessible land to the East which 18 "Within the council owned Public Open nantly along the course of Blue Bell Beck shy following the regular periods of pe including the Acklam Grange School field Way (which connects to the A1044). nts and ignores the access over the A174 to ew". many decades old so it is totally misleading eir easements.". proposed. s in the form a of a wide range of habitats ign.". insufficient evidence.

tal to the much higher level of biodiversity

re predominently water-holding, hence why

Name	Organisation	Agent	Organisation	Please provide any comments you may have on Chapter 2.0 Site Analysis
Henry Cumbers	(where applicable) Historic England			The Scheduling of Stainsby Medieval Village and open field system, includes the deserted remains of the medieval village of Stainsby and part
				of its surviving open field system, situated on the east bank of the Stainsby Beck
				The earliest known reference to a settlement in the area is contained in the Doomsday Book of 1086 when it is recorded as `three carucates at Steinesbi'. The village survives as a series of earthworks and buried remains in the fields south and east of Stainsby Grange Farm. At present there is no consideration of how development of Stainsby Park would impact on the setting of Stainsby Medieval Village this asset within the draft masterplan. Paragraph 193 of the NPPF states that
				"when considering the impact of a proposed development on the significance of a designated heritage asset, great weight should be given to the asset's conservation (and the more important the asset, the greater the weight should be). This is irrespective of whether any potential harm amounts to substantial harm, total loss or less than substantial harm to its significance."
				Paragraph 194 states that "any harm to, or loss of, the significance of a designated heritage asset (from its alteration or destruction, or from development within its setting), should require clear and convincing justification." It will be necessary for the Council to determine the level of harm (if any) that may arise form development of the site on the Scheduled Monument, and act accordance with paragraphs 195 and 196 of the NPPF.
				On site non-designated archaeological interest Whilst there are no designated heritage assets on the site, the potential for unknown buried assets of archaeological interest should not be disregarded. Indeed the local area has a range of sites of high archaeological importance, including the already mentioned Stainsby Medieval village but also other archaeological sites within the local area, some of which include: • Roman villa site at Ingleby Barwick (3.25km west as the crow flies)
				<ul> <li>Larchfield Farm where evidence of an Iron Age or Roman-British farmstead was found (3.2km to the south east)</li> <li>Acklam Hall and Scheduled medieval fishponds (ID 1018944) and the undesignated but potentially nationally important moated site (1.25km to the north east)</li> </ul>
				Stainsby Park is a large greenfield site which may be of high archaeological importance. Through evaluation the site may be found to be linked to the deserted medieval village of Stainsby but also offer the potential for Prehistoric and Roman settlement. Footnote 63 of the NPPF to paragraph 194 states that "non-designated heritage assets of archaeological interest, which are demonstrably of equivalent significance to scheduled monuments, should be considered subject to the policies for designated heritage assets."
				We therefore consider that it is important that prior to finalising any masterplan that an appropriate level of assessment is undertaken to determine potential for archaeological interest. This may in turn influence deliverability of parts of the site.
				Finally, we should like to stress that this opinion is based on the information provided by the Council in its consultation. To avoid any doubt, this does not affect our obligation to provide further advice and, potentially, object to specific proposals, which may subsequently arise where we consider that these would have an adverse effect upon the historic environment.
Hilary Morley		Hilary Morley	Resident	I don't think this information is reader friendly but I will refer back to my previous comments. In chapter 1.0
lan Marron				In section 2.4 include a new view (6) of the Bridge over the A174 adjacent the Stainsby hall farm to Stainsby vale farm link road. In Section 2.6 as an alternative route include the second option of a South link road onto B1380 and remove the North link road to Mandale roundabout. With the green cycle route remaining through to link up with Mandale interchange.
lan Rogers				2.9 Air Quality - How will building a spine road for up to 12,000 vehicles per day through a meadow, adjacent to the A19 help improve air quality? You will effectively be moving more vehicles closer to peoples homes, particularly around the proposed junction with Mandale Road. Mandale interchange is already very busy, to add thousands of cars to this junction at peak times is madness. It will increase congestion on Acklam Road, possibly delay traffic exiting Trimdon Avenue, as it backs up and will undoubtedly increase noise and air pollution for many Acklam residents.
Jacqueline Jones				I can see no ecological report and the negative effect on the local wild life site

Name	comments you may have Organisation	Agent	Organisation	Please provide any comments you may have on Chapter 2.0 Site Analysis
Jacqueline Young	(where applicable)			What proof is available that this analysis has been carried out. Please include these reports
jamie barber				frankly, none of this should go ahead. you're planning to destroy natural green space and animal hab
				Middlesbrough.
Jamie Killington				Option 1 or Option 4 would be best for traffic control.
janice slater				2.3 site ownership
				Middlesbrough Council own the public accessible
				land to the East which incorporates the Green Open
				Spaces, Woodland and Blue Bell Beck.
				Report of: Executive Director for Growth and Place: Kevin Parkes
				Executive Member for Economic Development and Infrastructure:
				Councillor Lewis Young
				Submitted to: Single Member Executive, 23rd January 2019
				Subject: Stainsby Draft Master plan and Next Steps
				Summary
				Proposed decision(s)
				That the Executive Member approves:
				a) the draft master plan of the Stainsby scheme;
				<ul> <li>b) the re-advertisement of the appropriation of land from open space to planning purposes to demonstrate the changes to proposed developable land and road</li> </ul>
				corridor at Stainsby North;
				c) the re-advertisement of the disposal of land held as public open space to
				demonstrate the changes to proposed developable land and road corridor at
				Stainsby North;
				d) the development of a detailed master plan;
				e) the completion of all the required site investigations; and,
				f) the submission of a Planning Application for the Stainton Way Western Extension.
				in this reportthe following point was made
				39.The proposed disposal and appropriation area originally showed the whole red line area for Stains for planning and development. There is a material change in the area to be disposed of and the first inaccurate. Whilst members of the public have been able to put their opinions forward on the draft r opportunity to put forward their views or objections on the actual area of Public Open Space to be d re-advertise.
				This fact was mentioned by many in the responses at consultation level to the Stainsby plan As the Mandale Meadows " was attempted during the Newfield housing fight. When it was discovered the Mandale in their fight too, and no local advertising for this change of use was forthcoming.
				in the following meeting Report of: Richard Horniman - Director of Regeneration and Culture Councillor Ashley Waters - Executive Member for Regeneration Submitted to: Executive - 22 December 2020 Subject: Stainsby Country Park (formally known as Stainsby/Stainsby Detailed
				Master plan) 51 & 52 Public Consultation

### nabitats that are at a premium in

ainsby North as being sold and appropriated rst notices are therefore ft master plan they won't be given the e disposed of if the Council don't

the" appropriation and change of use for he residents included the protection of

Name	Organisation (where applicable)	Agent	Organisation	Please provide any comments you may have on Chapter 2.0 Site Analysis
	(where applicable)			Impact of Recommended decisions Legal51.The Public Open Space Disposal and Land Appropriation process previously conducted for the Council land at Stainsby North was not formally implemented after advertisement and the land remains held as statutory open space under the Open Spaces Act 1906.52.To facilitate the development of the SWWE, the Council owned public open space required 
				formally request details of any present or future advertisement of POS under S122(1) and (2A) appe at Mandale meadows which is still held by the council as Statutory Open Space under the OSA 1906 Any attempts for change of use or sale or appropriation of any of the land held by MBC in this area s gazette but also by as many media sites as possible because of the implications that have already be consultations.
Jean Franklin				<ul> <li>Page 18</li> <li>Blue Bell is a flood risk zone just before it is culverted under the A19.</li> <li>Creating a road in this area is going to increase the risk of flooding particularly as there is concern of Page 19</li> <li>'Traffic noises it quality and noise pollution from the A19 and A174 will need to be mitigated.'</li> <li>From our garden on Hesleden Avenue the noise level from the A19 is already very loud and intrusive couple of years. Adding in an extra road will greatly exasperate this problem bringing the noise and using outdoor space a stressful experience</li> <li>Page 20</li> <li>Only a desk top analysis of the habitat and diversity of the site has been done.</li> <li>This area currently has a rich diversity of wild life and species, these will be driven out by this new d</li> </ul>
Jenny McCullagh				The privately owned land is a large enough site without destroying the beck and meadow areas as v land in Middlesbrough without ruining one of the only nice public spaces we have left.

ns on such recommendations I wish to vertaining to the SWWE road and / or land
6. should be advertised not only in a local
been uncovered during previous
over rising sea levels and this area is tidal.
ve. It has increased greatly in the last d pollution nearer to residents. This makes
development
well. There are so many areas of derelict

Name	Organisation (where applicable)	Agent	Organisation	Please provide any comments you may have on Chapter 2.0 Site Analysis
Jill Hadfield	(where applicable)			<ul> <li>On page 15 it is stated "Due to bordering the A19 and A174 the site itself is isolated from the neight inaccessible to public access." That is patently untrue as there is daily public access by the public, tal beauty of a real (as opposed to manufactured) country park. The blatant falseness of the statement "Middlesbrough Council own the public accessible land to the East which incorporates the Green Op Beck.". Further confirmation is provided by the statement on page 18 "Within the council owned Pu of footpaths that are well used by the local community".</li> <li>Page 18 states "There is a small area of the site that has been identified as a flood risk zone, predom and particularly just before it is culverted under the A19; at the highest point of the tidal reach.". It meadows become saturated and marshy following the regular periods of prolonged wet weather th a feature of the wider landscape including the Acklam Grange School field and the lower lying area of the north of Mandale Road. How can it be claimed that flood risk has been properly considered whee Page 18 states that "There are only two potential access points to the site.", one of which is via Jack A1044). That is patently untrue as it ignores the existing farm access roads which exit the site via a b the A19 and via a bridge over the A174 to the B1380 alongside the Sporting Lodge. Those exits are o site as they already exist and fulfil that function. For example, the single track road bridges could eit be light controlled (as are many other bridges in England).</li> <li>Page 18 states that the existing car park at the north end of the site will be retained. It completely fa has recently (since the publication of the 2018 Masterplan) had wooden fences replaced by metal o installed was the use of the meadows by drug couriers using off road motorcycles and quad bikes w years because of poor maintenance of fencing at Mandale car park. That lack of maintenance</li> </ul>
				<ul><li>2019, which caused distress to residents and other users of the meadows and expense to the council mess. Those problems have subsequently been overcome by the erection of the metal fences.</li><li>It would be a mistake to think that the problems have gone away though as a motor cyclist was with 2 November 2020, having come from the north along the path through the field between the A19 ar exits Mandale Meadow at the Levick Crescent roundabout would enable further such incursions, att country park. No account appears to have been taken of these factors in proposing that the road be park.</li></ul>
				Page 19 claims that "Although there are the occasional mature trees much of the woodland is relative Mandale Meadow may not be hundreds of years old it is many decades old so it is totally misleading whether relatively or not. What is certain is that it would take many years for new planting to reach existing trees to be destroyed by driving a road through the existing woodland. Page 19 claims that the proposals will mitigate noise pollution. No provable evidence to support that shows that the same sorts of measures along the A19 both north and south of Mandale Road do not properties in Downside Road, Heythrop Drive and surrounding roads.
				Page 19 states that "Two large sewer pipes pass under the site and no development can be built with statement "no development" is not qualified and building of a road is obviously development. It is a "Easement around sewer pipe throughout the site will restrict certain uses and landscaping approac shown on Page 12 would involve it being built over both pipes, obviously within their easements and and marshy following the regular periods of prolonged wet weather that occur.
				Page 20 states, without qualification, "Existing woodland will be retained and enhanced". That comproposed route of the road will destroy mature trees at the north of the site. Page 20 states "Bluebell Beck however has the potential to deliver significant environmental benefit

hbouring green field land and is currently taking exercise and enjoying the existing int is confirmed by the statement alongside Open Spaces, Woodland and Blue Bell Public Open Space land there are a number

ominantly along the course of Blue Bell Beck It makes no mention of the fact that the that occur. It makes no mention that this is a of the public field bordering the A19 to hen those factors are not even mentioned?

ck Simon Way (which connects to the bridge over the A19 to the A1130 west of obviously potential access points to the either be replaced by wider bridges or could

fails to address the fact that the car park ones. One reason that the fences were which the beck valley was plagued with for taken advantage of by travellers in August ncil to fund the clearing up of the resultant

itnessed trying to gain access as recently as and Downside Road. Building a road which attendant expense and damage to the new be built from the site of the current car

tively new". Whilst the woodland bordering ng to describe it in any way as "new", ch the same level of maturity were the

that claim is provided. Real life experience not prevent road noise disturbance to

vithin their easements.". Note that the s admitted on the same page that aches.". The revised route of the road as nd on ground which becomes saturated

mmitment can not be achieved when the

fits in the form a of a wide range of habitats

Name	any comments you may have Organisation (where applicable)	Agent	Organisation	Please provide any comments you may have on Chapter 2.0 Site Analysis
				including woodland, wetlands, grassland and riparian habitats and has a high priority." Bluebell Beck destruction of the existing habitats hardly enhances the potential to deliver significant environmentation of the existing habitats hardly enhances the potential to deliver significant environmentation of the existing habitats hardly enhances the potential to deliver significant environmentation of the existing habitats hardly enhances the potential to deliver significant environmentation of the existing habitats hardly enhances the potential to deliver significant environmentation of the existing habitats hardly enhances the potential to deliver significant environmentation of the existing habitats hardly enhances the potential to deliver significant environmentation of the existing habitats hardly enhances the potential to deliver significant environmentation of the existing habitats hardly enhances the potential to deliver significant environmentation of the existing habitats hardly enhances the potential to deliver significant environmentation of the existing habitats hardly enhances the potential to deliver significant environmentation of the existing habitats hardly enhances the potential to deliver significant environmentation of the existing habitats hardly enhances the potential to deliver significant environmentation of the existing habitats are environmentation.
				The note on species on page 21 mentions a mere fraction of the wildlife species which currently inhat that insufficient work has been done within the exercise undertaken by Gradon Architecture and Val complete and accurate inventory of existing wildlife species (as opposed to those which just happen MAGIC website)?
				Page 24 claims that the plan "highlights potential conflicts and opportunities to be resolved by further illustrate that the highlighting is lacking in many respects (including, apparently, the initial specification Valley Environmental) and can not be relied on as a solid foundation for further design without signing shortcomings.

eck already incorporates such habitats. The ental benefits.

habit the publicly owned land. It is obvious Valley Environmental to establish a en to have been recorded on the DEFRA

rther design.". The various points above cation given to Gradon Architecture and gnificant revision to remedy its

Name	Organisation (where applicable)	Agent	Organisation	Please provide any comments you may have on Chapter 2.0 Site Analysis
Joanne Mitchell				The A19 has already been widened at some cost in terms of physical and mental health and the gene
				which require resolution regarding noise and air pollution and ought not to be made worse still by the
				The road would destroy the meadow.
				These sad plans they have to ruin one of the most beautiful parts of Middlesbrough not to mention
				without the meadow. Greenspaces are very precious and need to be kept as they are. Years of conse
				invested. People moved close to the meadow being given to understand it is protected, a greenbelt
				may ever take place. It may never have been a designated greenbelt but it was the subject of a Deed
				to the people of Middlesbrough in perpetuity. A road is being planned through the meadow to servi
				At the end of the day destroying a pristine meadow which is rich in biodiversity and has never been
				nothing short of ecocide and vandalism and makes a laughing stock of the council's One Planet Livin
				There was always another option, the 'developers' could create an estate loop road similar to the or
				The council has stated they won't even pay local residents a penny in compensation for taking our p
				to increased air and noise pollution, damaging our health.
				the disruption, destruction, the irreparable damage, and the blatant disregard for people who have
				during many years in the care and preservation, and who will have their lives destroyed, just beggar
				constant excessive traffic noiseand the pollution inflicted upon them. To think that there are those
				and the understanding, or thought and consideration for people who use the meadow and those who
				The residents in the Ayresome ward would no longer be able to access Mandale meadow from Man
				the Ayresome ward, including those of us who live a 2 minute walk from the current entrance to Ma
				involve walking straight across two lanes of the proposed roundabout. The road on OUR meadow st issue. All this nonsense about "you are getting extra greenspace" is an insult when you are planning
				accessing OUR green space.
				The remarkable thing about this is some of the language used in the document to describe the prop
				ecosystem" etc when one already exists that will be destroyed by the building of so many houses. The
				on land which has been polluted by herbicides, pesticides and pollution from the building process w
				is genuinely a diverse ecosystem containing Red and Orange endangered species marked on this ma
				because the map and the legend were included in the Greenstuff response to the 2018 LP.
				The area is home to rare species flora and fauna, which have taken decades to fully establish, all of t
				The faux manufactured country park, cannot, and will never, as if by magic, replace this.
				Mandale Meadow is well used and loved by many, an accessible place in which we are able to walk
				Residents currently suffer excessive noise and air pollution levels 24/7 owing to the proximity of the
				in any way acceptable to bring yet another road even closer to homes.
				When the A19 was widened residents received compensation for the loss in value of their homesbu
				routed even closer we are told we would not receive any such award for all of our lossesthe loss of
				health These of course can never be compensated for. It is not what we want.
				The notice delivered to each resident shows a basic outline of the area concerned, part of which is N
				The notice gives the impression that the entire area will be Country Park, along with which would co
				called Relief Road, to ' relieve' congestion on the A19 and serve the 1700 new homes. The plan actu
				Meadow which would discharge traffic onto Mandale Road, at a junction adjacent to residents hom
				situated, actually at the foot of their gardens.
John David Duffy				I am no expert to really consider this section, but from what I can see it looks to cover all the relevan
				If I am correct the level of surveys the facebook groups are asking for will be provided when the dev
				applications. i.e. air and noise surveys etc.
				I have no futher comments and will look to ensure I read future survey information.
Judith Harbron		1		No development

eneral well being of residents. Issues exist this imposition.

n the habitat of wildlife that will disappear nservation and preservation work has been It where no building or any development red of Covenant, the land having been gifted rvice a housing estate.

n 'treated' with pesticides and herbicides, is ing and green strategies.

one at Trimdon.

public amenity from us and subjecting us

ve lived here and who have been involved ars belief. Residents already suffer the ose with the power who lack the empathy who live close by is unbelievable. andale Road.It will impossible for people in Aandale meadow is because it would stopping us accessing OUR meadow is the

ng something which prevents us from

oposed plan: "To create a diverse The plan to create this "diverse ecosystem" while destroying a pristine meadow which map of Mandale meadow. They know this

f this would be destroyed.

k and relax. ne A19...how can it possibly be considered

but despite the proposed road being s of peace, and of mental and physical

Mandale Meadow at the top of the 'plan'. come 1700 houses, not forgetting the so tually shows the road through Mandale mes where the current car park is now

ant areas to pull this type of document.

evelopers look to submit planning

Name	Organisation (where applicable)	Agent	Organisation	Please provide any comments you may have on Chapter 2.0 Site Analysis
Judith Maunder	Friends of Mandale, Greenstuff, resident very local to Mandale Meadow			<ul> <li>p15,2.6 site access. The road for the new estate can be a loop road, it does not need to exit at Manor roundabout on Mandale road which already suffers from heavy traffic congestion during rush hour site new estate.</li> <li>2.8 and 2.9 ALL the trees along the Blue Bell Beck should be retained a) for aesthetic purposes, b) be complex root systems contain fungi which aids the growth of other flora thereby benefiting the faunt their stored carbon, d) because it will take another 30 to 50 years for saplings to become viable storf mature and semi mature trees take up gallons of water per day per tree. Axing them will increase fl p19, 2.5 flood risk. Building on farm land means less land for rain water to soak away and it runs dow Mandale meadow which is frequently so water logged and boggy with lying water building a road wi proved to be ineffective and death traps for wildlife when they dry up. Diverting any of the water in serious flood issues.</li> <li>p19, 2.8 although the existing Mandale woodland is described as relatively young it has taken 30 to status it has. This cannot be replicated by introducing 30cm saplings, many of which will die and mo already been witnessed. The woodland on Mandale needs to remain intact. It is a rich habitat and prare bee orchid as well as two banks on which the Red listed dingy Skiper and Brown Argus can be I species. Birds of prey rely on the rich habitat Mandale provides and buzzards, kestrels, sparrowhaw seen on Mandale. The fact that a wildlife survey has not yet been carried out means MBC are quite rather kill wildlife and rare habitiats in order to procure the maximum amount of council tax.</li> <li>2.9 EASEMENT the current woodland on Mandale and Farley copse do not ease traffic noise pollution residents as it is, building a road past people's back gardens will increase the traffic noise pollution sp20, Mandale meadow is already richly biodiverse so it doen't have the 'potential' to form a wide rai officers bothered to visit the site and accept a knowledgable loc</li></ul>
Julia Povey				We can't control what happens on privately owned land but there should be NO ROAD THROUGH MANDALE MEADOW/WOODS.
Julie Riley				NO ROAD THROUGH MANDALE MEADOW
Kabaser Ajaib	Retailing	Kabaser Ajaib	Retailing	No through road
Keith Russell				No road through Mandale Meadow
Keith Young				No road through Mandale, you can do what you like on the private land

ndale meadow and the residential r so is not a suitable access/exit point for

because they give out oxygen and their una, c) chopping them down releases all orers of carbon and emit oxygen, e) because flooding in the Blue Bell Beck Valley ownhill on the gravel path and towards will cause more flooding and SuDs have into the beck is not viable as it will cause

o 40 years to achieve the semi mature nost will be subjected to vandalism as has d provides the unique requirements of the e found as well as a range of other orchid wks, red kites and goshawks have all been the happy to commit ecocide as they would

ion at all. It is a constant nuisance to so considerably that it will be intolerable. range of habitats, it already has them and if d see that what they have said is utter habitat overnight - it takes decades. he area. Any local resident could tell you , water voles, hedgehogs, deer, a wide d endangered species which you are happy ting ecocide.

nd the idea of digging SuDs on a pristine

Name	Organisation (where applicable)	Agent	Organisation	Please provide any comments you may have on Chapter 2.0 Site Analysis
Lauren Teate				Page 16, Site analysis - Site Views: 2.4 - The area of land seen from the carpark is NOT flat, mown grapicture was deliberately taken after the meadow was harvested and this description is a downright Page 18, Chapter 2.8. The trees there at least 25/30 years old and are not "relatively new". It will take trees that are felled to make way for the busy road. Planting trees does not mitigate the felling of detthan "the occasional" mature tree. This is hardly an accurate depiction of the site.
				Page 19 -2.9 - "The most significant issues regarding air quality is
				anticipated to be traffic noise from the surrounding
				roads. The A19 & A174 both have high volumes of traffic." Air quality and noise pollution are completely different problems. Is this a mistake? Air qual
				nothing being done to prevent further air pollution? Bearing in mind that this estate is designed to a
				and is currently already surrounded by very busy roads. The noise pollution from the A19 and A174
				not to mention the existing estates and not enough is being done to mitigate this. Have any studies
				and noise pollution? I believe Middlesbrough has a significant problem with air quality that has simple
				https://www.itv.com/news/tyne-tees/2019-12-05/middlesbrough-s-air-pollution-worst-in-the-nort cigarettes-a-year
				2.11 page 20 - Fig 4- Why have the wildflower meadows not been mentioned in this section? These
				other habitats that have been described.
				"Fig 5: Biodiversity.
				Fig 5 helps to highlight the relatively low site
				biodiversity and reflects the sites use as intensive
				arable farmland. Bluebell Beck however has the
				potential to deliver significant environmental benefits
				in the form a of a wide range of habitats including
				woodland, wetlands, grassland and riparian habitats and
				has a high priority." - Bluebell beck and Mandale meadow have an extremely high level of biodivers the Butterfly Conservation Society for rare species of butterflies and population density.
				Page 21 - "Fig 8: Species
				Notable species identified within MAGIC include
				Lapwing and Tree Sparrow to the north of the site as
				well as Grassland assemblages, Farmland Birds and
				potentially Redshank. Bat species are expected within
				Bluebell Beck and are likely to use this area as well as
				linear hedge features for foraging." - Why has nothing been mentioned of the butterflies, especially
				this site? Dingy Skippers are red listed species and the proposed road will flatten their only breeding
				Conservation Society are aware of this site. There is also no mention of the water voles that use Blu
				sensitive to pollution. The Teesside Wildlife Trust are aware of this population of water voles, which
				by the temporary road that was put in for the building of the new Acklam Grange School site.
Leah Davey				This housing allocation is not necessary and should stop.
				Any 'country park elements' should remain within the site already under construction and NOT dam Newfield Meadow or the connecting green spaces by the addition of landscaping features, footpath lines'.
Liam Harris				Please see sheet 1

grass but a vibrant wildflower meadow. This nt lie. take another 25/30 years to replace the decades old trees. There are also a lot more ality directly effects our physical health. Is attract young families with young children 74 is already extremely high in the estate, es been on the area to measure air quality mply been ignored by the council. orth-east-and-equivalent-to-smoking-90se are more significant than most of the rsity and this site is significant according to lly the Dingy Skipper that live and breed on ing site in the area. The Butterfly luebell Beck are one of the species very ch have already been significantly effected mage the area on Mandale Meadow, ths, cycle paths, play equipment or 'desire

Name	Organisation (where applicable)	Agent	Organisation	Please provide any comments you may have on Chapter 2.0 Site Analysis
Linda Barker	(			This housing allocation is not necessary and should stop. Any 'country park elements' should remain within the site already under construction and NOT damage the area on Mandale Meadow, Newfield Meadow or the connecting green spaces by the addition of landscaping features, footpaths, cycle paths, play equipment or 'desire lines'. This site allocation will cause SIGNIFICANT detrimental impacts to the existing wildlife site at this location.
Lynn Blagg				Leave site as it is to enable residents and others to use it in its natural state for exercise and pleasure and avoid destruction of wildlife habitats and ageing flora and fauna and avoid excess traffic in the area.
M. E. Bailey				<ul> <li>*p15, 2.3 Farmer Pearson should not be forced into selling the farm he loves through compulsory purchase, it's just plain wrong and the views over his agricultural land enhance the green wedge which we have.</li> <li>*p16, 2.4. it is deliberately misleading to refer to Mandale meadow as "a mown field". It is a meadow and the photo (view 1) was taken at hay harvesting.</li> <li>*p18, 2.5. Flood risk is raised at the lower reaches of the beck even more as agricultural land is built on.</li> <li>*p18, 2.6 For the reasons mentioned in the response to the Introduction there is no necessity for a road to go through Mandale meadow and exit onto the A1130, a loop road for the estate is entirely sufficient due to changes in lifestyle since the covid pandemic</li> <li>*p18, 2.7, some of the undocumented PROWs through Mandale meadow are highly prized by residents precisely because they are narrow, not surfaced and bring you closer to nature with good views of a variety of insects, one is so enchanting it is named 'the fairy path' by residents. This path cannot be seen on aerial maps. There is a gravel path from Mandale to Newfield which adequately serves the local community. Any path building on the existing open public space will degrade the site.</li> <li>*p19, 2.8. The ribbon of trees starting from Mandale may only be semi mature but it has taken 30 to 40 years for them to achieve that growth. Felling any of them is unacceptable for a number of reasons, a) you can't replace semi mature trees with small whips ( many of which will die) as they cannot soak up water, absorb carbon, emit oxygen or provide easement for noise and air pollution from the A19.</li> <li>*19,2.9. The trees which provide easement on the Northern sections, i.e. Farley Copse and Mandale woodland don't ease the traffic noise as it is and residents already find it too intrusive. Building a road through Mandale meadow will massively increase the noise pollution and even more so if you fell the trees which provide a small degree of easement. A</li></ul>
				p3
				<ul> <li>*p20, 2.11, Fig 2, It isn't true that most of the existing woodland would remain if a road is ploughed through Mandale meadow as much of it would be lost.</li> <li>Fig 5, it is totally untrue to say there is low biodiversity on the northern section as Mandale meadow is the most richly biodiverse are of the whole of the Bluebell beck valley as can be seen from the greenstuff response to the 2018 consultation.</li> <li>Fig 8, this proves how inadequate a desktop survey is. It is only showing tree sparrow and lapwing on Mandale meadow. Please see the wildlife maps and keys on Greenstuff file section.</li> </ul>
Malcolm Chilvers				Like many people I have neither the time nor inclination to be able to read and absorb the information contained in all these chapters unlike yourselves who are being paid to do it.

Name	Organisation (where applicable)	Agent	Organisation	Please provide any comments you may have on Chapter 2.0 Site Analysis
Margaret Elliot				<ul> <li>I object to the site having access from the north due to the following reasons.</li> <li>1. Traffic congestion.</li> <li>It is already very difficult to emerge from Heythrope Drive on to Mandale Road during peak periods returning to the Acklam area from the north on the A19, the slip road also gets very congested to th running lanes. Much better infrastructure is already desperately needed and simply won't cope with come if a spine road is built.</li> </ul>
				2. Air pollution
				3. Noise pollution.
				4. Adverse effects on wildlife / increased roadkill.
Margaret Jackson				Page 2 The grass may be mown in the photograph. This is done once a year when the meadow grass is mow meadow, not farmland which has been sown with grass-seed for a crop. These meadow lands are be they provide a habitat for a wide range of wild-life. This is not compatible with have a road built thre description of the current wild space it obviously downplays the diversity of wildlife to be found and development. This is gives a misleading impression for anyone who hasn't actually visited the site.
Matthew Shippey				Don't want this. I walk in mandale meadow. Middlesbrough is lacking in green space and you want housing. Middlesbrough Council you are a disgrace.
Michael Starford				2.9 (air quality) natural screening of roads absorbs some dust and fuel pollution. Though in the lifeti vehicles to be introduced as part of a government green policy.
Michelle Hedger				The loop road option. No road through Mandale Meadow. Use the loop road option. If a road needs to be there make it a cannot play near the huge 30mph road planned. They can play now in the meadow. They will be hit
Mike Conyard				Do not build on this land. This is much needed green space. There are no parks in this area and now people to live their lives. I find it disgusting that you propose to build on this beautiful piece of land. A19? These house will be worth literally nothing The land is also a buffer zone from the A19 to the
Miller Homes and Avant Homes	Miller Homes and Avant Homes	Mr Neil Morton	Savills	We have reviewed the site analysis section and this appears to be largely factual and predominantly a planning application for the remaining southern ownership land, our clients has instructed a full su assessments which will in turn inform the application proposals. This will provide additional layers o the site and its constraints and opportunities to inform the design process. Clearly this process could design solutions and principles to those set out in the masterplan, however these matters, should the consideration of the planning application process.

## ds due to severe congestion. When the point it slows / stops traffic on its *i*th the immense increase of traffic that will

own for hay. It is an ancient natural becoming rare but it is now recognised that hrough the middle. Having read the nd implies that this will be improved by the

nt to build a road through to facilitate new

etime of a new road we expect non-pulluting

a narrower road of 20mph. My children hit by a car in this 'country park'.

where for people to walk, kids to play and nd. Also, who wants to live right next to the he residents of Heythrop Drive and beyond.

Itly based upon desk-top analysis. As part of I suite of technical and environmental s of detail in terms of the understanding of fuld have the potential to result in different d they arise, can be examined as part of the

Name	Organisation (where applicable)	Agent	Organisation	Please provide any comments you may have on Chapter 2.0 Site Analysis
Nichola Davey				This housing allocation is not necessary and should stop. Any 'country park elements' should remain within the site already under construction and NOT dam Newfield Meadow or the connecting green spaces by the addition of landscaping features, footpath lines'.
Nicola Smith				We DO NOT WANT IT!!!!! WHY can't you build on areas where you have flatted hundreds of houses but not rebuilt? Keith Roa green space we have in Acklam and hundereds of residents rely on this being walking distance. Pre of Rd and levick Cresent is bad enough at peak times without further traffic. You have Acklam Grange S the meadow with 1200+ students that also use these roads. This is already a very busy junction with about adults and children's mental health?? Has the past year taught you nothing?? I think having a plenty of room to exercise and get much needed fresh air and been an absolute saviour to hundered considered anything but money. Looking at the plans there will be very little green left and it will be Absolutely nothing like we have now. This is NOT ACCEPTABLE FROM ANYONE I KNOW WHO LIVES I
Peter Davey				This housing allocation is not necessary and should stop. Any 'country park elements' should remain within the site already under construction and NOT dam Newfield Meadow or the connecting green spaces by the addition of landscaping features, footpath lines'.
Poppy Bowyer				How was the number of houses being developed decided? What was the aim and objectives of the was decided upon?
				The areas chosen for housing and recreational buildings is old arable farm land, this is not good for b possible limitation here?
				What is being put in place for future flood mitigation or subsidence? And is there any worries conce term damage to the landscape and habitats?
				In an already highly populated area, how will the number of new houses, people and cars, impact th
				What ideas are behind the retentions and new planting schemes? Is there a formal plan?
				What plans will be put into place to ensure as little disturbance as possible befalls the population of Lapwings, Redshanks and Bat species and habitats etc?
				Some of these species need large open spaces to nest and hunt, which means with so much space to this site. Has this been a consideration at all?
Rob Atkin				No road through Mandale.

amage the area on Mandale Meadow, hths, cycle paths, play equipment or 'desire

oad or Marton Burn Road??? This is the only re covid the traffic on mandale Road, Acklam re Secondary school round the corner from without diverting more traffic to it. What g a open greenspace with all the wildlife and reds of local residents. This project has not be surrounding a road and housing estate. S IN ACKLAM COCOCOCOCOCO

image the area on Mandale Meadow, ths, cycle paths, play equipment or 'desire

e build that meant this amount of houses

r building on, has this been considered as a

cerning costs of erosion, compaction or long

the traffic issues already faced here?

of wildlife already found on the site i.e. the

e taken up these species may be lost from

Name	Organisation (where applicable)	Agent	Organisation	Please provide any comments you may have on Chapter 2.0 Site Analysis
Robert Teate				2.15 Topography and Flooding & Surface Water. I understand that the flood zone was changed from recent years, when the temp haul road was built to gain access to the rebuilding of Acklam Grange s plastic pipe buried underground to aid the removal of surface water. The pipe was never removed. In view of climate change we should not be building huge estates but rewilding areas such as Stainsl fig 5: Biodiversity. You name two or three bird species such as Tree Sparrow and Lapwing but the plabirds and mammals, building a so called highly managed country park will no more ease pressure or planned to be built on. There are many rare and endangered species in the Blue Bell Beck area and a very negative effect.
Scott Elliot				Site access. I have been objecting to the spine road since 2014 on the following grounds.
				<ol> <li>Traffic congestion.</li> <li>Traffic already backs up as far as Acklam Road on both Mandale Road and Levick Crescent at certain extremely difficult to emerge from either end of Heythrope Drive.</li> <li>Also, when returning to the Acklam area from A19 north, the slip road gets backed up on to the runn worse if the spine road is built, effectively closing at least one lane of the A19 during busy periods. N place first.</li> </ol>
				2. Air pollution.
				<ul><li>3. Noise pollution</li><li>4. Adverse effects on wildlife.</li></ul>
Sean Marshall				Grate location
Sofia Torre				How do you sleep at night when you see the views that you will be destroying those green areas esp you will destroy their views and put up buildings that will destroy this beautiful area, how greedy an
Sonia Bowler				The issue with a potential flood zone along the course of Blue Bell Beck, particularly near the A19 me the 2 large sewer pipes underneath the site restricting building mentioned on page 19 suggest to me be a loop road that avoids that area, does not cross Mandale Meadow, does not interfere with the e Middlesbrough Council and does not come out at the already badly congested small roundabout on
				No road through Mandale Meadow!
Stephanie Atkin				No road through Mandale Meadow.
				I disagree with the analysis of this site as a 'field of mown grass'. Who's purposes are served by dese way? I wonder
Stephen Connors				Thoughts previously mentioned.

m non development to development in
school the Mandale Meadow had a huge

nsby area.

planned building will impact on hundreds of on the wild life than the farm land it in d adding more bricks and concrete will have

ain times of the day. During these times it is

unning lanes of the A19. This will only get . Much better infrastructure needs to be in

especially for those who have lived for years and thought less you are

mentioned on Page 18 and the issue with me that a more preferential layout would e existing green space owned by on the A1130!

#### escribing a wildflower meadow in such a

Name	Organisation (where applicable)	Agent	Organisation	Please provide any comments you may have on Chapter 2.0 Site Analysis
Steven Brown				2.7 Rights of Way & Connections
				There is one Public Right of Way to the South of the
				site. The route is along the site boundary next to the
				A19 and A174. The PROW crosses the A19 and A174
				on single track road bridges. The crossing point of the
				A19 and A174 are important connections to retain as
				there are very limited crossing points on these roads
				for pedestrians, cycles or horses.
				Within the council owned Public Open Space land
				there are a number of footpaths that are well used by
				the local community, although they are not formally
				recognised as PROWs. Some of these routes are
				permanent features with tarmac paths, other are
				more informal routes across the public open spaces
				that have been created by people using the space
				How will this affect the residents of Stainsby Hall Farm.
				The residents of this area have paid for the road upkeep
				I personally have lived here since the onset of Stainsby Hall Farm development by Mandale propert
				disturbance. I believe that with this development the situation will change. What are the plans for a
				respect to the occupants of Stainsby Hall Farm and their privacy.
				2.13 Views from Public Rights of Way
				There is a high point to the south of the site, on the bridge that the footpath crosses, that
				provides good views across the site; To the North across Stockton and Middlesbrough and distant vi
				Roseberry Topping.
				Before the Miller properties where built I had the views as stated but have now been taken away by
stewart jones				Mandale has not been fully analysed in fact no land assessment has taken place and no SA carried o

erties and have never had with anti social or access to and from the development with

t views East toward the Cleveland Hills and

y by the development

d out apart from that super

Name	Organisation (where applicable)	Agent	Organisation	Please provide any comments you may have on Chapter 2.0 Site Analysis
Thomas Maunder				*p15, 2.3 Farmer Pearson should not be forced into selling the farm he loves through compulsory purchase, it's just plain wrong and the views over his agricultural land enhance the green wedge which we have.
				*p16, 2.4. It is deliberately misleading to refer to Mandale Meadow as "a mown field". It is a meadow and the photo (view 1) was taken at hay harvesting.
				*p18, 2.5. Flood risk is raised at the lower reaches of the beck even more as agricultural land is built on.
				*p18, . 2.6 For the reasons mentioned in the response to the Introduction there is no necessity for a road to go through Mandale meadow and exit onto the A1130, a loop road for the estate is entirely sufficient due to changes in lifestyle since the covid pandemic
				*p18, 2.7, some of the undocumented PROWs through Mandale meadow are highly prized by residents precisely because they are narrow, not surfaced and bring you closer to nature with good views of a variety of insects, one is so enchanting it is named 'the fairy path' by residents. This path cannot be seen on aerial maps. There is a gravel path from Mandale to Newfield which adequately serves the local community. Any path building on the existing open public space will degrade the site.
				*p19, 2.8. The ribbon of trees starting from Mandale may only be semi mature but it has taken 30 to 40 years for them to achieve that growth. Felling any of them is unacceptable for a number of reasons, a) you can't replace semi mature trees with small whips (many of which will die) as they cannot soak up water, absorb carbon, emit oxygen or provide easement for noise and air pollution from the A19.
				*19,2.9 The trees which provide easement on the Northern sections, i.e. Farley Copse and Mandale woodland don't ease the traffic noise as it is and residents already find it too intrusive. Building a road through Mandale meadow will massively increase the noise pollution and even more so if you fell the trees
				which provide a small degree of easement. A road even closer to residents properties will make life intolerable for them.
				*p19, 2.10 Mandale meadow should be awarded Conservation status because of the endangered species on it.
				*p20, 2.11, Fig 2, It isn't true that most of the existing woodland would remain if a road is ploughed through Mandale meadow as much of it would be lost.
				Fig 5, it is totally untrue to say there is low biodiversity on the northern section as Mandale meadow is the most richly biodiverse are of the whole of the Bluebell beck valley as can be seen from the greenstuff response to the 2018 consultation.
				Fig 8, this proves how inadequate a desktop survey is. It is only showing tree sparrow and lapwing on Mandale meadow. Please see the wildlife maps and keys on Greenstuff file section.
Trevor King				We can't control what happens on privately owned land but we want NO ROAD THROUGH MANDALE MEADOW/WOODS.
Val Young				No road through the meafow

### Question 4 – Please provide any comments you may have on Chapter 3.0 Design Development

Name	Organisation (where applicable)	Agent	Organisation	Please provide any comments you may have on Chapter 3.0 Design Development
Alexander Henegan				It is surprising that junction capacity studies have not been carried out considering the volum junctions. What are referred to as "roundabout situations" from development areas to the Provide the state of the total site will be retained as green space.
Aiden Woodward				I think the layout of the primary and secondary roads are sensible, and like that some green s housing.
				The central hub is in a good location, I think it should be considered however that needs for a needed before all houses are done. The timeline is vague, but there are currently minimal sh those further into the existing development.
Aji Varghese		Aji Varghese		Good
Alan Liddle	Stainton and Thornton Parish Council			Once again, there appears to be no connectivity to existing footpaths and cycle-ways to the s
Amanda Stevenson				3.1 states that the design of the primary road has emerged following three consecutive roun say what the outcomes of community consultations actually were, are people in favour of or 3.1 also states that the design of the road is subject to junction capacity studies yet to be und conjunction with detailed applications - what does this mean? Is there a possibility that the r Mandale Medow than has been indicated in the Masterplan.
Amy Lord				Section 3.1 states a junction capacity study has not been carried out. This would seem a mas Trimdon Avenue along Mandale Road onto the A19. It will often take 20 minutes to complete with Mandale roundabout being a particular bottleneck. Adding another major junction ther Acklam, causing traffic to back up, increasing journey times and pollution. I would hope that normal traffic volumes and not the reduced volumes we have seen during the pandemic. Ine amounts of stationery traffic as people wait to get out onto the roundabout, leading to pollu homes.
Andrea Spooner				Design development - currently natural habitat but trying to sell us a commercialised plan wh Trimdon avenue play park which is virtually unusable due to lack of maintenance and surveill here, youths from Whinney banks and surrounding areas will use it as a hangout with anti so estate that nobody will want to live in, a country park that becomes another go area in the to look very idyllic but get real and learn from the past instead of blundering into yet another di Know your area, listen to your residents and value their opinions instead of getting. Don't get my doorstep but not one that is basically a housing project and commercialised. Build a prop night with park rangers, create jobs and memories not more cheap housing.

ume of vehicles that will be using the Primary Road will be extremely busy. It is

n space is being kept between clusters of

or at least the shopping part of it is likely shops in a convenient walking distance from

e south of the development.

unds of community consultation - it does not or opposed to the new road? Indertaken and will need to be developed in e road could be built on even more of

assive oversight. I regularly commute from ete this section of the journey at peak times, ere will have a knock on effect throughout at any study will be carried out to consider nevitably, the new spine road will see large llution in the meadow and surrounding

which will not be maintained similar to the eillance. this is exactly what will happen social behaviour to follow leaving it as an e town and the local habitat destroyed. Plans disaster. Is there going to be security? get me wrong I would love a country park on oper country park with gates that close on

Name	Organisation (where applicable)	Agent	Organisation	Please provide any comments you may have on Chapter 3.0 Design Development
angela barber				AS a resident of this area, I fear my house value will lower so close to this new road. There will be No where to walk my dog There would be Little or no space for children to play safety in area An area to exercise my self and enjoy picnics with the family Local wild life will loose there home and endangered species plants and animals will loose th Why should be suffer ill health because of further pollution We pay council tax for green space- will our council tax lower-expect not Increased noise during the day and night- lack of sleep and depression result All you want to do is provide new access road to the estate- why cannot they come around d as always has happened. I feel the new road will increase traffic into Middlesbrough through I do not want or need the road as I do not drive- I doubt it will be included on the bus route, In fact everything about it is BAD
Angela O'Byrne				Hands off our meadow!
Anthony O'Malley				It seemsa shame that the current planting plan (especially the tree lined roads) appears to or and will only start at the future building locations. It would better 'tie' the area together if th current beck crossing where adequate space has been left for it.
Barbara Keville				3.1, 3.4, 3.5, and 3.6. Building roads whether primary or secondary and making formal cycle tracks and footpaths in that already exists.
Barry pinkney				Country park no
Barry, Ann and Craig Pearson	Stainsby Hill Farm	Michael Mealing	Michael Mealing Planning	A particular constraint that should have been included in the evolution of the Masterplan is t farm vehicles and machinery from the Stainsby Hill Farm farmstead to the A19 bridge to the access from the farm complex to my clients' land located to the west of the A19 and to the so Open Field System Scheduled Ancient Monument. The need to accommodate a route for such access is included in Policy 21(m) of the Housing farm vehicles from the farmstead at Stainsby Hill Farm to farmland south of Stainsby Grange Provision was made in the earlier Masterplan but seems to have been omitted from the curro Masterplan. This omission should be remedied by reserving land between the proposed Coun track. This will naturally have implications for the land-take of the Country Park.

there environment

d down downside and Acklam road instead gh our area. e, so it does me no good.

omit the current "phase 1" development, this was implemented from the start of the

s is only going to destroy the eco system

is the provision of an independent access for ne south. This must be provided to facilitate e south of the Stainsby Medieval Village and

ng Local Plan – "maintain an access route for ge Equestrian Centre."

Irrent draft of the Stainsby Country Park and Duntry Park and the A19 for the necessary

Name	Organisation (where applicable)	Agent	Organisation	Please provide any comments you may have on Chapter 3.0 Design Development
Barry, Ann and Craig Pearson		Michael Mealing	Michael Mealing (Planning)	A particular constraint that should have been included in the evolution of the Masterplan is the provision of an independent access for farm vehicles and machinery from the Stainsby Hill Farm farmstead to the A19 bridge to the south. This must be provided to facilitate access from the farm complex to my clients' land located to the west of the A19 and to the south of the Stainsby Medieval Village and Open Field System Scheduled Ancient Monument. The need to accommodate a route for such access is included in Policy 21(m) of the Housing Local Plan – "maintain an access route for farm vehicles from the farmstead at Stainsby Hill Farm to farmland south of Stainsby Grange Equestrian Centre." Provision was made in the earlier Masterplan but seems to have been omitted from the current draft of the Stainsby Country Park and Masterplan. The necessary track will naturally have implications for the land-take of the Country Park.
Brad Raistrick				Through road and bus route are the worst plans for the estate! Taxi / general cut through traffic is going to ruin a nice quiet estate!
Carol Newmarch				I object to the whole plan
Carolyn Dodds				Will Planning and Development Department scrutinise each section of the development to ensure the developers keep to plan.
Catherine Howell (Boyle)				<ul> <li>3.1 The road is considered essential to provide adequate transport capacities to service the allocated development site. If the site is not developed, the road is not required. If the site is developed, the most appropriate option is to loop the road through the housing development. Creating a spine road will divert massive amounts of traffic across an existing green space to avoid congestion on the A19/A174.</li> <li>3.5 Strategic cycle route - This will not drive local connectivity as the cycle network beyond the development is not safe, well planned or well maintained.</li> <li>3.8 Again, 53% green space is equivalent to a loss of 47% current green space.</li> </ul>
Charlotte McAdam				3.6 - page 30 - the number of paths proposed on Mandale Meadow is unnecessary and would make the area much less green, and take away the country element of this "country park". There are already well-worn paths in the Meadow, and so adding permanent, fixed concrete paths is entirely unnecessary.
Chris King				The design of the road is subject to junction capacity studies yet to be undertaken and will need to be developed in conjunction with detailed applications.'
				May I respectfully suggest this such as study is vital to the whole development. Clearly we will need to await post-Covid levels of traffic before such a study is undertaken.
Christine King				We can't control what happens on privately owned land but we want NO ROAD THROUGH MANDALE MEADOW/WOODS.

Name	Organisation (where applicable)	Agent	Organisation	Please provide any comments you may have on Chapter 3.0 Design Development
Christopher Bieda				In the current version of the plan, specific mention is given to the fact that the main through road without parking or green boundary in between. As per the below Photo 6770, you can c that a number of houses face directly onto the road.
				In light of the above, and also as mentioned in the current plan, On street parking would not clearly see this is false and clearly needs to be considered.
				In light of the above the width of the road would be limited due to vehicles parked at the hou
				The current plan states the location of the proposed Roundabouts that will help control vehic to the the Low Lane roundabout, the distance is too far to the next proposed roundabout (ov users to speed at dangerous levels in a highly residential area.
christopher Eddon				no more houses please, in your 2014 housing plan it says that the majority of people who wo afield so you might want to address that question first. are they just travelling through the bo
				estates for work. why dont you do an employee survey and ask everyone where they are com like to see a mini version of a centre parks centre built there for the communty as we have no from where i live and this could include eco friendly offices, cafes and a community hub servi a footpath to mandale park and ride not a road
Claire Boyd				We can't control what happens on privately owned land but there should be NO ROAD THROUGH MANDALE MEADOW/WOODS.
Claire Di Cicco				No to a road.
CLAIRE KANE				The pictures are misleading it will be a black tarmac road for people to speed up and down de already have foxes owls and bats around the area that are walking and flying around our 40 + their habitats destroyed by the new houses on Jack Simon Way estate
Claire Wilks				No road as mentioned in above points: habitat and wildlife species loss especially through the and woodland'. A large area will be built over to access further into the fields. The roads and remaining woodland that exists. 3.6 Paths take away the natural element of the area. They create a constraint and less opport

h road will not have properties facing the clearly see that this is not accurate and

ot feature. As per photo 6771 you can

ousing.

nicle speeds. My concern is that in relation over 1.5miles) and this will encourage road

vork in the boro commute from further boro to get to the surrounding industrial oming from and take it from there. i would no swimming baths in walking distance rving the surrounding park land and include

destroying the habitats and wildlife - we ) + year old estate because they have had

the MBC owned area of 'green open spaces nd paths will will only destroy the little

ortunity for discovery and freedom.

Name	Organisation (where applicable)	Agent	Organisation	Please provide any comments you may have on Chapter 3.0 Design Development
Colin and Morag Bailey				<ul> <li>*p26, 3.1. the design for the primary road system is not fixed, the spine road can be cancell only. No weight can be attributed to the new LP in the planning process in accordance with current LP is being based on now outdated LPs which take no account of the changes in lifes forever. The planning is still at a very early stage and can be altered. With the government's emergency and even more recent murmurings about protecting nature I very much doubt th challenge if they dropped the plan for a road through Mandale meadow, or, indeed, if they or Pearson's land. This would mean fewer houses but the council is planning in excess of 1000 extra amount of housing could be built on landscaped brown field sites which are on the cout *p27, 3.2. SuDs and water channels need careful consideration. A large lake planted with be reduce the need for numerous SuDs which may be less effective although the idea of some s is attractive.</li> <li>*p29, 3.4. There will be traffic congestion at various points if such a large number of houses the A1130 if a road exits at the Mandale Road roundabout which is already a considerable p *p30, 3.5 and 3.6. and 3.7 A dedicated, separate cycle path, rather than a mixed use one is a problems, or the many cyclists who fail to ring their bell, are a danger to pedestrians. People to move out of the way in time to avoid being seriously hurt. I think the option of one single, a good idea but not a 4.5m wide one. 1.8 m is more than wide enough and most cycle commornings and early evenings. The series of multiple paths shown through the existing open happen, they will destroy the feeling of being in the countryside - the very thing local resider road through Mandale, just one single, narrow dedicated cycle track.</li> <li>*p 32, 3.8. The green areas around new housing clusters is an excellent idea but leave the examy houses needed in the new development. Much more of the land between housing cluan dive a real sense of being in the country rather than a sterile country park. No developm lan</li></ul>
				Public consultation 1: p17, 'Officers were able to tackle misinformation that the Stainton Wa carriageway.' Greenstuff admin asked the Chief Planning Officer at a meeting held with him would not become a dual carriageway because it would be dependent on how much house I and East Cleveland. Certainly such a mixed use path next to the projected spine road raises to a dual carriageway at some point.
				<ul> <li>'Concept of country park overall positively received' this only related to green spaces being estate. While a percentage of people would welcome a cycle path on the Bluebell Beck Valle general destruction of habitat on our existing open public land was not welcome. Only a loo acceptable. NO road through Mandale meadow.</li> <li>Other negatives from the public consultation included the fact that only 5% of the housing w unacceptable in a deprived post industrial town. Mandale Meadow, gifted to the people of perpetuity'' should not have had it's covenant changed by MBC and certainly not without the was intended for.</li> <li>* 53% of the 179 respondents did not contribute towards what facilities would be welcome w housing, road or Country Park''. So the majority view is being ignored again. There also over stating no building of any kind on Mandale meadow was acceptable. Council officers must a</li> </ul>
				wishes of the people. *public consultation event no 2. 'Large percentage of people opposed a road through existing Mandale roundabout' In 2021 this view is held even more strongly as life has changed because to look the same in coming years. A road through Mandale will also bring a return of the druct residents have fought so hard over many years to stop. Only after Travellers arriving on the

Iled and the new estate have a loop road a the guidance set out in the NPPF. The styles since the covid pandemic altered life 's commitments to tackling climate that the council would face any legal did not pursue the purchase of farmer o more houses than needed and even the

ouncil's register. oog plants and marginals at it's edges will smaller SuDs with pond dipping platforms

es are built but it will be particularly bad on pinch point.

a good idea as those with hearing ble with mobility issues may find it difficult e, dedicated cycle track through Mandale is muters will be cycling in the same direction n public space at BB Valley should not ents love about the Bluebell Beck Valley. No

existing open public land alone. Nor are so usters should be green to protect nature ment should happen on Farmer Pearson's

/ay Western Extension would be a dual n that he could NOT guarantee the road building went on in Middlesbrough South the possibility the road could be changed

g provided on the proposed new housing lley the concept of the road, buildings and op road on the new housing estate is

will be designated as affordable. This is of the area to enjoy for leisure "in ne knowledge and consent of the public it

within the Local Centre and stated "no er 900 written submissions to the council accept they were elected to carry out the

ng public open space and connecting at ause of the Covid pandemic and is unlikely rug runners on off road bikes which e meadow the day before a planned free

Name	Organisation (where applicable)	Agent	Organisation	Please provide any comments you may have on Chapter 3.0 Design Development
				event for families was something done - a metal fence was erected after the Travellers were seen knocking down a section of the wooden fence to gain entry.
				p10. A loop road through the new estate will be perfectly adequate, an exit point on the A1130 is not needed. The quantity of housing needs to be reduced as the LP provides 1,342 dwellings over expected needs and most of these can be delivered on brown field sites.
				p10. Flood risk will be increased by too much building on farm land which currently acts as a soakaway for rainfall. p11, site access - A road is not needed at Mandale to exit onto the A1130, there should be a loop road only as was promised to the first purchasers of homes at Brookfield.
				p12. PROW and informal paths. The informal paths around Mandale meadow are greatly prized by locals because of their wildness and closeness to nature giving the opportunity to see flora and fauna up close. One such prized, ungravelled path, so enchanting, is known as 'the fairy path'. It cannot be seen on aerial maps.
				<ul> <li>p13, trees and hedges. While it is laudable and desirable to plant more hedges and trees it is ridiculous to axe the existing woodland on Mandale meadow as doing so releases all their stored carbon, as is the case if the meadow land is churned up during construction. Furthermore, the trees on Mandale have taken 30 to 40 years to reach their current height and are now capable of absorbing gallons of water each per day as well as producing oxygen. Again, a chainsaw massacre of the Mandale woodland goes entirely against the Council's declaration to become carbon neutral and it isn't possible to replace semi mature trees with 30cm whips as they won't be capable of storing carbon, emit oxygen, act as an easement for traffic air and noise pollution or soak up gallons of water.</li> <li>p14. The existing woodland at Farley Copse ( the semi mature woodland which runs across the back of the gardens on Farley Road) does not provide easement of traffic noise pollution and adding another road so close to residents back gardens will increase both noise and air pollution. If the Mandale woodland is axed down that would also create an increase in traffic air and noise pollution making residents lives intolerable.</li> <li>p14 sewerage system. has it been calculated whether the system could cope with 1670+ more houses?</li> <li>p15, summary. Mandale meadow should be designated a Conservation Area or even an SSSI because of the endangered wildlife which can be found there. Doing a full and proper wildlife survey after the plans are passed is too late.</li> </ul>
Darren Middleton				Also because the 100 houses on the meadow have been denied, it's as if everything is all rosy!!! Alot of questions but it all seems to point towards that the country park is a smoke screen to get the development pushed through?

Name	Organisation (where applicable)	Agent	Organisation	Please provide any comments you may have on Chapter 3.0 Design Development
Dave McGuire	Sport England			I refer to the above document and your recent consultation with Sport England. Thank you for
				Sport England is a recommended consultee on major residential developments (300 or more two distinct outcomes: Firstly we seek to ensure that the local sporting infrastructure keeps highlighting what demand the new development would generate.
				Secondly we recognise the form of new development can have a direct impact on resident's amendments to try and encourage residents to be more active. This is called Active Design.
				In respect of the first matter, we have a number of planning tools to help local authorities es that might arise from new developments. The Playing Pitch Calculator uses known team gene football, cricket, rugby and hockey and, applying them to the assumed population level of the many pitches would be needed in respect of each sport on site, or what it would cost to prov
				Similarly the Sports Facility Calculator uses known use parameters for swimming pools, and assumed population level of the proposed development identifies how many pools, and spo it would cost to provide those facilities off-site.
				To give a worked example we have assumed the average occupancy rate for the new develop resulting in an assumed population of 3600 and run each report on this basis (both attached) development is not big enough to warrant on site provision as 37sq.m of waterspace is not a a sports hall of 1 badminton court size, and if the main hall of the proposed school was this s demand could be addressed within the development itself.
				The playing pitch calculator suggests the provision of particular pitch types – some are worka pitches, and as with the sports hall example above, this could be met by provision within the constructed with sufficient capacity and they were accessible for managed community use. types is fractions of a pitch which suggests that provision would be better made by enhancin locality.
				We would suggest that you will find these figures a useful benchmark to be compared to the shows that the local pools, halls, AGPs, and grass pitches have capacity to absorb the demand then the need for additional provision or capacity enhancements falls away. If however the caports infrastructure that it does not have the capacity to absorb then we would suggest that as to what form additional provision or capacity enhancement might take and what planning developer to achieve this.
				Turning to the second matter, Sport England has identified ten principles which we consider development encourages people to be more active, and they are set out in our guidance doc at the following location on our website; https://sportengland-production-files.s3.eu-west-2 active-design-published-october-2015-high-quality-for-web-2.pdf?uCz_r6UyApzAZlaiEVaNt6
				If you wish to embed the relevant Active Design principles into the masterplan there is a chemasterplan against. It can be found at; https://sportengland-production-files.s3.eu-west-2.au checklist-oct-2015.pdf?az73PYXRmKYaXMfLu8BCxgXSByeiAQ1d

for seeking our views on this matter.

re units) and we this opportunity to seek as pace with local housing growth by

's physical activity levels, and we seek

estimate the demand for sports facilities eneration rates in the local authority area for the proposed development identifies how ovide those pitches off-site.

Id sports halls and, applying them to the ports halls would be needed on site, or what

lopment to be 2.4 people per dwelling ed). It can be seen that the population of the t a practical proposition. The model suggests s size (and capable of community use) this

rkable units such as mini and youth football he proposed school if the pitches were e. The demand generated for other pitch sing the capacity of that pitch type in the

he local sports facility network. If your data and that the new development will generate e development will place strains on local nat the respective reports give an indication ng contributions might be sought from the

er are important elements in ensuring that ocument 'Active Design' which can be found -2.amazonaws.com/s3fs-public/spe003t69DAaOCmklQ

necklist that can be used to review the draft .amazonaws.com/s3fs-public/active-design-

Please provide a	any comments you	u may have on Chapter 3	.0 Design Development	
Name	Organisation (where applicable)	Agent	Organisation	Please provide any comments you may have on Chapter 3.0 Design Development
				I would be happy to provide further advice and guidance on the matters raised in this response, but trust you will our comments your fullest consideration.
Dennis Mccabe				This is a great and fresh way of building new homes for the town and it has plenty of green space. A lot better than any other housing development in the area
Dr Enoch Akowuah				The strategic cycling route should be extended so that its contiguous with the current development on the site and should link with the new development on strait lane and with Stainton village
Edna Reddy				""The design of the road is subject to junction capacity studies yet to be undertaken and will need to be developed in conjunction with detailed applications." This suggests the road through the meadow has not yet been properly assessed. Are we expected to accept whatever might be decided in future, after the consultation process has ended?
Emily quinnt				No road necessary. Do you want people and animals to get run over?
Francine Kenny				Yes to Country Park Yes to houses yes to road

Name	Organisation	Agent	Organisation	Please provide any comments you may have on Chapter 3.0 Design Development
	(where applicable)			
Geoffrey Payne				Page 26 3.1 I note that congestion studies need to be undertaken, these must be carried out post lockdo Option 1 on the 2085-34 • Stainsby Link Road • Initial Option Assessment Report 25 January 2021 • Version 1.1 • Issue seems the best route to prevent adding to the congesti Mandale Road and the A19. Levick Crescent and Mandale Road are also school routes for pe crossings.
Gill Mollard				This housing allocation is not necessary and should stop. Any 'country park elements' should remain within the site already under construction and N Newfield Meadow or the connecting green spaces by the addition of landscaping features, fo 'desire lines'.
Glen Instone				Pg 29: Secondary road links extremely close to my property with obvious noise and emission carbon neutral?
				Pg 30: Strategic cycle path and walkways adjacent to my property - great! I am pretty sure th 1) Reduced privacy 2) Reduced property value.
				The cycle and walkways then stop at the boundary. Am sure people will continue to walk part
Graham Hadfield				See above – various points invalidate the assumptions on which the Design Development is b
Graham Loughborough				The country park design is an excellent idea, for the estate and wider region. Creating much
Helen McGregor				While 53% of the current area is proposed to be retained as 'green', the road will neverthele meadows. That is why I am asking you to consider a loop road which does not interfere with
lan Etherington				Happy with the layout, but woul like to see more footway access to the existing este over the following the main relief road.
lan Marron				In section 3.1 Remove the reference to a road to Mandale roundabout. Stating the primary r Middlesbrough council boundary at Foxwood and a second link road from the proposed rour adjacent Stainsby Hall farm or upgrading the secondary road shown on the diagram on page the alternative South link road.
lan Rogers				Page 30 - The image shows the spine road, for up to 12,000 cars per day, cutting through ma protected butterflies and plants. It also shows many pathways cutting through this habitat, b by a busy road? Unlike the A19 which is out of site, this road will be in full view, ruining this w reason that many of us chose to live here.
Jacqueline Young				What experience and qualifications have the designers got to be able to provide this data. F site
jamie barber				frankly, none of this should go ahead. you're planning to destroy natural green space and an Middlesbrough.

downs and during school term time.

stion already faced on Levick Crescent, bedestrians with no controlled road

NOT damage the area on Mandale Meadow, footpaths, cycle paths, play equipment or

on pollution. What will be done to make this

this will have several effects:

bast the Stainsby Hall properties.

s based.

h needed family space.

eless cut through ecosensitive woods and ith this.

he beck. Also there should be a cycle lane

y road would end at the boundary with the bundabout shown in the figure on page 27 ge 29. Upgrade the figure in page 31 to show

nature meadow, destroying the habitat of , but who wants to spend their leisure time s wonderful open space, which is part of the

Please include this information on the MBC

animal habitats that are at a premium in

Name	Organisation (where applicable)	Agent	Organisation	Please provide any comments you may have on Chapter 3.0 Design Development
janice slater				<ul> <li>design development 3.1 primary road and sewer easement</li> <li>as an existing sewer easement exists within the site of the Bluebell Beck running almost Nort undevelopable.</li> <li>A large road crossing these pipes is a development is it not??</li> <li>Should not these comments relate also to this easement of sewer pipes which will now be co builds.</li> <li>I request that satisfactory strategies are in place to ensure that these pipes are not load bear should a problem occur that they are not accessible. I would be grateful for details of such strengthere affects of this problem area prior to the acceptance of this plan.</li> </ul>
Jean Franklin				Page 26 'Design of the road is subject to junction capacity yet to be undertaken' Already the area is gridlocked at peak times, Acklam road, Mandale Road the Middlesbrough the A19, the A19 and A174. Adding in An extra 12000 cars from the Stainton Way western ex- stoppage with the accompanying pollution and noise. Page 30 Network of paths Whilst I applaud making all areas accessible to everyone, creating 3.5m compacted gravel pat- green belt will encourage cycling creating danger for pedestrians and children. There is alread cycling and made paths has the potential to increase this problem. It also increases access for
Jennifer A Alderson				Are MBC going to keep existing boundaries in place? My property boarders the site to the No if paths of the park are going to run alongside my property.
Jenny McCullagh				This road design is making me emotional to look at. It is going to make the lives miserable of here. At every stage of this planning more and more houses in this area get put up for sale. N they can't wait to get out before you turn their gardens into another Ingleby Barwick.
Jill Hadfield				See above – various points invalidate the assumptions on which the Design Development is b

orth & South. This establishes an area that is
containing the extra sewage from the new
aring nor are they in such a position that strategies and welcome any reports that
gh side and Mandale road from Thornaby to extension is going to cause a complete
baths throughout the areas of the current eady an ongoing issue with off road motor for anti social behaviour such as fly tipping.
North and would like to maintain my privacy
of the thousands of people who live along Not because it's a lovely idea, but because
based.

Name	Organisation (where applicable)	Agent	Organisation	Please provide any comments you may have on Chapter 3.0 Design Development
Joanne Mitchell				The A19 has already been widened at some cost in terms of physical and mental health and t
				exist which require resolution regarding noise and air pollution and ought not to be made we
				The road would destroy the meadow.
				These sad plans they have to ruin one of the most beautiful parts of Middlesbrough not to n
				disappear without the meadow. Greenspaces are very precious and need to be kept as they
				preservation work has been invested. People moved close to the meadow being given to un
				no building or any development may ever take place. It may never have been a designated g
				of Covenant, the land having been gifted to the people of Middlesbrough in perpetuity. A ro
				to service a housing estate.
				At the end of the day destroying a pristine meadow which is rich in biodiversity and has never both is done is not him about of accordence of wordships and wordships and wordships at the source of the accord
				herbicides, is nothing short of ecocide and vandalism and makes a laughing stock of the cour
				strategies. There was always another option, the 'developers' could create an estate loop road similar t
				The council has stated they won't even pay local residents a penny in compensation for takin
				subjecting us to increased air and noise pollution, damaging our health.
				the disruption, destruction, the irreparable damage, and the blatant disregard for people w
				involved during many years in the care and preservation, and who will have their lives destro
				suffer the constant excessive traffic noiseand the pollution inflicted upon them. To think the
				lack the empathy and the understanding, or thought and consideration for people who use t
				unbelievable.
				The residents in the Ayresome ward would no longer be able to access Mandale meadow fro
				people in the Ayresome ward, including those of us who live a 2 minute walk from the curre
				because it would involve walking straight across two lanes of the proposed roundabout. The
				accessing OUR meadow is the issue. All this nonsense about "you are getting extra greenspa
				something which prevents us from accessing OUR green space.
				The remarkable thing about this is some of the language used in the document to describe t
				ecosystem" etc when one already exists that will be destroyed by the building of so many ho
				ecosystem" on land which has been polluted by herbicides, pesticides and pollution from the
				pristine meadow which is genuinely a diverse ecosystem containing Red and Orange endang
				Mandale meadow. They know this because the map and the legend were included in the Gro
				The area is home to rare species flora and fauna, which have taken decades to fully establish
				The faux manufactured country park, cannot, and will never, as if by magic, replace this.
				Mandale Meadow is well used and loved by many, an accessible place in which we are able t
				Residents currently suffer excessive noise and air pollution levels 24/7 owing to the proximit
				considered in any way acceptable to bring yet another road even closer to homes.
				When the A19 was widened residents received compensation for the loss in value of their here routed even closer we are told we would not receive any such award for all of our lossesth
				physical health These of course can never be compensated for. It is not what we want.
				provide meanin mese of course can never be compensated for. It is not what we wallt.
				The notice delivered to each resident shows a basic outline of the area concerned, part of w
				'plan'. The notice gives the impression that the entire area will be Country Park, along with v
				forgetting the so called Relief Road, to ' relieve' congestion on the A19 and serve the 1700 n
				road through Mandale Meadow which would discharge traffic onto Mandale Road, at a junc
				the current car park is now situated, actually at the foot of their gardens.

d the general well being of residents. Issues worse still by this imposition.

mention the habitat of wildlife that will y are. Years of conservation and nderstand it is protected, a greenbelt where greenbelt but it was the subject of a Deed oad is being planned through the meadow

ver been 'treated' with pesticides and uncil's One Planet Living and green

to the one at Trimdon. King our public amenity from us and

who have lived here and who have been croyed, just beggars belief. Residents already that there are those with the power who the meadow and those who live close by is

rom Mandale Road.It will impossible for rent entrance to Mandale meadow is ne road on OUR meadow stopping us pace" is an insult when you are planning

the proposed plan: "To create a diverse nouses. The plan to create this "diverse he building process while destroying a ngered species marked on this map of Greenstuff response to the 2018 LP. sh, all of this would be destroyed.

e to walk and relax. hity of the A19...how can it possibly be

nomes..but despite the proposed road being the loss of peace, and of mental and

which is Mandale Meadow at the top of the which would come 1700 houses, not new homes. The plan actually shows the action adjacent to residents homes where

Please provide a	nv comments vou	may have on Chapte	er 3.0 Design Development	
Name	Organisation (where applicable)	Agent	Organisation	Please provide any comments you may have on Chapter 3.0 Design Development
John and Janet				Strategic Cycle Route, p29 Masterplan
Roebuck				<ul> <li>Based on the information provided, the Strategic Cycle route does not start at the entrance to Jack Simon Way. As such, cyclists will not be segregated from traffic, entering into Jack Simon Way, for around ¼ mile or more.</li> <li>Why hasn't the strategic cycle route commenced from the start of Jack Simon Way?</li> <li>What is being proposed for cyclists on the initial access into Jack Simon Way?</li> <li>It is described as a commuting superhighway into Middlesbrough? What is the cycling route through Stainsby connected to, to access Middlesbrough?</li> </ul>
John David Duffy				I see a lot of comments about the road cutting through a Country Park. From what I can see only a small percentage of the road will interact with the country park and I have also seen that the document considers boundary treatement.
				It sometimes looks like a small space when looking at this on a map. To me, the scheme looks to create further open space for people to enjoy.
				We have to acknowledge that housing will be built here. What we need to do is make sure the green space is the best it can be and I think the document looks to provide this.
				Who doesn't want better footpaths so more people can enjoy the area. Who doesn't want 53% of the total site is to be retained as green space. Who doesn't want to support the strategic cycle route.
				Without this document, we wont have these things. If we do it will not be to the standard Middlesbrough needs to compensate for losses elsewhere in the town.
				Small losses at mandale, but we are gaining much much more.
Jonathan Hills				How will the creation of the park affect the residents currently living in the boundary?
				Will they still be dependent on private landscaping companies or green area maintenance?
Judith Harbron				No development
Judith Maunder	Friends of Mandale, Greenstuff, resident very local to Mandale Meadow			<ul> <li>p29, 3.4.1 Secondary road links. secondary road links will not alleviate traffic congestion during rush hour, they are more likely to lead to stationary traffic. a loop road through the estate is a much better plan.</li> <li>p26, 3.1. a road is not needed through Mandale meadow. an estate loop road is the best plan.</li> <li>p30, map. the sheer number of wide paths all over Mandale meadow is an outrage, it is as if the Mayor, deputy mayor and planning officers are attempting to inflict as much damage as possible on the meadow.</li> <li>p32, 3.8 increasing green space around the new development is laudable BUT leave Mandale and the rest of the existing public green space at BBB alone.</li> </ul>
Julia Povey				We can't control what happens on privately owned land but there should be NO ROAD THROUGH MANDALE MEADOW/WOODS.
Julie Riley				NO ROAD THROUGH MANDALE MEADOW
Kabaser Ajaib	Retailing	Kabaser Ajaib	Retailing	No through road
Keith Russell		-	Ť	No road through Mandale Meadow
Keith Young				No road through Mandale, you can do what you like on the private land

Name	Organisation (where applicable)	Agent	Organisation	Please provide any comments you may have on Chapter 3.0 Design Development
Kirk Trainor				Contest further housing development
Lauren Teate				<ul> <li>Page 26. Chapter 3.1 - "This entrance arrangement will be carefully considered to minimise any impact on to the Green Open space and creating a gateway to the site." What has been considered exactly? T is already in such short supply and completely destroys the dingy skipper breeding sites.</li> <li>Page 30. Chapter 3.6 - Network of paths. How exactly is this in keeping with the natural land: right across the wildflower meadows and will all but demolish this significant habitat. The rearregard by the local population is because it has no paths and it feels like a slice of wilderness this beauty spot into another Albert Park with absolutely no biodiversity whatsoever. This is Concrete paths cutting through and obliterating the wildflowers and the meadows is absolut paths right through the scrubland and wooded area to the back of Farley Drive and thus right privacy that the woodland and scrub provides. Where is nature in this plan exactly? How can paving over the significant habitats that make up this area? Have any conservation or wildlife input on how to increase biodiversity? That is what was promised in the introduction section Countrypark will increase biodiversity and preserve the habitats that already exist. By all meat trodden paths that skirts around the meadowland if that is what is needed, however, this cut and will be challenged as such.</li> <li>Page 32. Chapter 3.8 - This part claims that the site will be 53% greenspace. how much of the wildlife? What exactly will be on these greenspaces? Greenspace is an extremely loose term that has greenery for use of aesthetic or recreational purposes. These places could simply ind trees along the streets.</li> </ul>
Leah Davey				This housing allocation is not necessary and should stop. Any 'country park elements' should remain within the site already under construction and NO Newfield Meadow or the connecting green spaces by the addition of landscaping features, fo 'desire lines'.
Linda Barker				This housing allocation is not necessary and should stop. Any 'country park elements' should remain within the site already under construction and NO Newfield Meadow or the connecting green spaces by the addition of landscaping features, fo 'desire lines'. This site allocation will cause SIGNIFICANT detrimental impacts to the existing wildlife site at
Lynn Blagg				Leave site as it is to enable residents and others to use it in its natural state for exercise and phabitats and ageing flora and fauna and avoid excess traffic in the area.

This is a big impact on the greenspace that

ndscape of the area? The paths are cutting reason this "greenspace" is held in such ss. Dozens and dozens of pathways will turn is just as bad as developing the site. utely appalling. I notice there will even be ght past the gardens here that enjoy the an you possibly increase biodiversity by life organisations been contacted for their on - that this development of the neans put in a path that follows the already current design is nothing short of ecocide

this will actually be useable for people and m and could be applied to almost anywhere indicate grass verges alongside roads or

NOT damage the area on Mandale Meadow, footpaths, cycle paths, play equipment or

NOT damage the area on Mandale Meadow, footpaths, cycle paths, play equipment or

at this location.

pleasure and avoid destruction of wildlife

Name	Organisation (where applicable)	Agent	Organisation	Please provide any comments you may have on Chapter 3.0 Design Development
M. E. Bailey				<ul> <li>*p26, 3.1. the design for the primary road system is not fixed, the spine road can be cance only. No weight can be attributed to the new LP in the planning process in accordance with current LP is being based on now outdated LPs which take no account of the changes in life forever. The planning is still at a very early stage and can be altered. With the government emergency and even more recent murmurings about protecting nature I very much doubt t challenge if they dropped the plan for a road through Mandale meadow, or, indeed, if they Pearson's land. This would mean fewer houses but the council is planning in excess of 1000 extra amount of housing could be built on landscaped brown field sites which are on the co *p27, 3.2. SuDs and water channels need careful consideration. A large lake planted with b reduce the need for numerous SuDs which may be less effective although the idea of some is attractive.</li> <li>*p29, 3.4. There will be traffic congestion at various points if such a large number of house the A1130 if a road exits at the Mandale Road roundabout which is already a considerable p *p30, 3.5 and 3.6. and 3.7 A dedicated, separate cycle path, rather than a mixed use one is problems, or the many cyclists who fail to ring their bell, are a danger to pedestrians. Peop to move out of the way in time to avoid being seriously hurt. I think the option of one single a good idea but not a 4.5m wide one. 1.8 m is more than wide enough and most cycle commornings and early evenings. The series of multiple paths shown through the existing open happen, they will destroy the feeling of being in the countryside - the very thing local reside road through Mandale, just one single, narrow dedicated cycle track.</li> <li>* p 32, 3.8. The green areas around new housing clusters is an excellent idea but leave the emany houses needed in the new development. Much more of the land between housing cland.</li> </ul>
				Chapter 3 Design Development Public consultation 1: p17, 'Officers were able to tackle misinformation that the Stainton W carriageway.' Greenstuff admin asked the Chief Planning Officer at a meeting held with him would not become a dual carriageway because it would be dependent on how much house and East Cleveland. Certainly such a mixed use path next to the projected spine road raises to a dual carriageway at some point.
				<ul> <li>'Concept of country park overall positively received' this only related to green spaces being estate. While a percentage of people would welcome a cycle path on the Bluebell Beck Vall general destruction of habitat on our existing open public land was not welcome. Only a log acceptable. NO road through Mandale meadow.</li> <li>Other negatives from the public consultation included the fact that only 5% of the housing unacceptable in a deprived post industrial town. Mandale Meadow, gifted to the people of perpetuity'' should not have had it's covenant changed by MBC and certainly not without the was intended for.</li> <li>* 53% of the 179 respondents did not contribute towards what facilities would be welcome housing, road or Country Park''. So the majority view is being ignored again. There also over stating no building of any kind on Mandale meadow was acceptable. Council officers must wishes of the people.</li> <li>* public consultation event no 2. 'Large percentage of people opposed a road through existin Mandale roundabout' In 2021 this view is held even more strongly as life has changed became are also became and the strongly b</li></ul>

elled and the new estate have a loop road h the guidance set out in the NPPF. The estyles since the covid pandemic altered life t's commitments to tackling climate that the council would face any legal d did not pursue the purchase of farmer 0 more houses than needed and even the puncil's register.

bog plants and marginals at it's edges will smaller SuDs with pond dipping platforms

es are built but it will be particularly bad on pinch point.

s a good idea as those with hearing ole with mobility issues may find it difficult e, dedicated cycle track through Mandale is muters will be cycling in the same direction en public space at BB Valley should not ents love about the Bluebell Beck Valley. No

existing open public land alone. Nor are so lusters should be green to protect nature oment should happen on Farmer Pearson's

Nay Western Extension would be a dual m that he could NOT guarantee the road e building went on in Middlesbrough South s the possibility the road could be changed

ng provided on the proposed new housing lley the concept of the road, buildings and pop road on the new housing estate is

g will be designated as affordable. This is of the area to enjoy for leisure "in he knowledge and consent of the public it

e within the Local Centre and stated "no er 900 written submissions to the council accept they were elected to carry out the

isting public open space and connecting at because of the Covid pandemic and is unlikely

Name	Organisation (where applicable)	Agent	Organisation	Please provide any comments you may have on Chapter 3.0 Design Development
				to look the same in coming years. A road through Mandale will also bring a return of the drug residents have fought so hard over many years to stop. Only after Travellers arriving on the r event for families was something done - a metal fence was erected after the Travellers were s wooden fence to gain entry.
				<ul> <li>p10. A loop road through the new estate will be perfectly adequate, an exit point on the A11 housing needs to be reduced as the LP provides 1,342 dwellings over expected needs and not field sites.</li> <li>p10. Flood risk will be increased by too much building on farm land which currently acts as a p11, site access - A road is not needed at Mandale to exit onto the A1130, there should be a l first purchasers of homes at Brookfield.</li> <li>p12. PROW and informal paths. The informal paths around Mandale meadow are greatly priz and closeness to nature giving the opportunity to see flora and fauna up close. One such priz known as 'the fairy path'. It cannot be seen on aerial maps.</li> <li>p13, trees and hedges. While it is laudable and desirable to plant more hedges and trees it is on Mandale meadow as doing so releases all their stored carbon, as is the case if the meadow Furthermore, the trees on Mandale have taken 30 to 40 years to reach their current height an of water each per day as well as producing oxygen. Again, a chainsaw massacre of the Manda Council's declaration to become carbon neutral and it isn't possible to replace semi mature tr capable of storing carbon, emit oxygen, act as an easement for traffic air and noise pollution p14. The existing woodland at Farley Copse ( the semi mature woodland which runs across th does not provide easement of traffic noise pollution and adding another road so close to resin noise and air pollution. If the Mandale woodland is axed down that would also create an incr making residents lives intolerable.</li> <li>p14 sewerage system. has it been calculated whether the system could cope with 1670+ mor p15, summary. Mandale meadow should be designated a Conservation Area or even an SSSI can be found there. Doing a full and proper wildlife survey after the plans are passed is too laborate.</li> </ul>
Malcolm Chilvers				Like many people I have neither the time nor inclination to be able to read and absorb the infunction unlike yourselves who are being paid to do it.
Margaret Elliot				Access Road. Same comments as Chapter 2.
Margaret Jackson				Page 2 The plan shows where the proposed road will exit the meadow, in the area of the current car car parking will be retained for users of the meadow but this is not shown on the plan. From this requiring some of the woodland and hedgerows to be destroyed to make way for this.

rug runners on off road bikes which e meadow the day before a planned free re seen knocking down a section of the

1130 is not needed. The quantity of most of these can be delivered on brown

s a soakaway for rainfall. a loop road only as was promised to the

prized by locals because of their wildness prized, ungravelled path, so enchanting, is

t is ridiculous to axe the existing woodland low land is churned up during construction. t and are now capable of absorbing gallons ndale woodland goes entirely against the e trees with 30cm whips as they won't be on or soak up gallons of water.

s the back of the gardens on Farley Road) esidents back gardens will increase both ncrease in traffic air and noise pollution

nore houses? SSI because of the endangered wildlife which o late.

information contained in all these chapters

car park. It has been noted elsewhere that m my knowledge of the area I can envisage

Name	Organisation (where applicable)	Agent	Organisation	Please provide any comments you may have on Chapter 3.0 Design Development
Martin Allen				3.1 Primary Road - The relocated car park at the Northern entrance, whilst fitting into the sp road, does require everyone (and their dog) who uses it to cross a potentially busy road in on park which doesn't look sensible – though you will have a better idea of how busy it will be a whether it is technically possible to swap those two positions so that the access road is to th where people can exit directly into the park, but if you do then the road is less intrusive phys space within the country park & immediately adjacent meadow. I think 4.17 Indicative North address this but all those "Chicanes or gateway features" just looked like sticking plaster for park should have minimum of sub-urban features of this sort. Calling a mound 'naturalistic' or plonked on an otherwise flat landscape to which the mound has no logical relationship and I hedgerows planted due to the cost of maintenance which the council have said they will add visitors having the carpark on the south side of the access road and in the open (i.e. surroum shrubs) which would mean changing slighty the position of the primary road I see in the FAQ document that you are expecting the access road to be as busy as Stainton N mention that I am hoping Middlesbrough Council will be designating part of Stainton Way as the criteria and then they will managing the vegetation better in respect of that designation. 3.8 Green Space calculation I was really uncomfortable with the figure that 53% of the total site is to be retained as green space is already green space on public land and its current use is unrelated to whether or ho developed. I couldn't quickly see the hectarage of the publicly owned part to redo the calcul site. If felt a bit of a marketing con to me especially given that the publicly-owned area is already green space on public side of the site or that historically you were going t nothing that would be of particular advantage to the existing public site and as currently pro and wildlife present, so I don't see why it is inc
Matthew Shippey				Don't want this. I walk in mandale meadow. Middlesbrough is lacking in green space and you new housing. Middlesbrough Council you are a disgrace.
Michael Miller	Natural England			please see general comments under chapter 8 comments.
Michael Starford				3.5 the combined effect of the main cycleway and roadway at the Mandale road entrance is
Michelle Hedger				The loop road option. No road through Mandale Meadow. Use the loop road option. If a road needs to be there ma children cannot play near the huge 30mph road planned. They can play now in the meadow. park'.
				Please don't put all the footpaths in. We like to follow the natural winding dirt tracks. There i want artificial paths. It's beautiful, muddy and filled with nature.

space left from the shape of the new access order to go for a walk in the new country e as to how viable it will it is. I'm not sure the north and the carpark to the south from ysically on the meadow and takes up less thern Gateway Study was supposed to or poor car-park location and really a country ' doesn't stop it looking like a pile of earth d I would be cautious about the amount of dopt. In summary it would be safer for unded by fencing, rather than mounding or

NWay and so I will take this opportunity to as an LWS for its grassland soon, as it meets n.

ten space when almost half of that green now the privately owned Stainsby sites are ulation relating only to the privately owned lready used quite happily by local residents vision such that money would be available g to build houses on that side, but there is roposed much that will damage the habitats s would be a more honest way to put the

you want to build a road through to facilitate

is a large swath off the meadow.

make it a narrower road of 20mph. My w. They will be hit by a car in this 'country

is only lip service paid to these. We don't

Name	Organisation (where applicable)	Agent	Organisation	Please provide any comments you may have on Chapter 3.0 Design Development
Mike Conyard				Do not build on this land. This is much needed green space. There are no parks in this area an play and people to live their lives. I find it disgusting that you propose to build on this beautif right next to the A19? These house will be worth literally nothing The land is also a buffer zo Heythrop Drive and beyond.
Miller Homes and Avant Homes	Miller Homes and Avant Homes	Mr Neil Morton	Savills	<ul> <li>3.3 Development Quantum Within Residential Context – insofar as the remaining southern or of the Residential Development Zones and Central Hub Zone are broadly supported, although planning application process to determine. Our clients welcome the inclusion of the Resident and south of the proposed playing fields and this should be retained in the final masterplan.</li> <li>3.8 Green Space Calculation – the draft masterplan states that "an equivalent area to cover 5 as green space". The Council's ambition in this regard is noted and it is acknowledged that HL development incorporates a country park, although no scale is prescribed other than its gene The masterplan's Green Space Calculation (%) is a site-wide calculation (as opposed to an app clients are broadly satisfied with the green space quantum shown as it relates to their land in subject to the planning application process.</li> </ul>
Miss Taylor	Northumbrian Water			<ul> <li>We note section 3.1 relates to primary roads and sewer easements on the site. We feel it is wa also present within the redline boundary of the wider site. The strategic water main may fall of parcels but we will need to work with the developer(s) to establish the exact location of our a diversion, relocation or protection measures required prior to the commencement of the developer diversion, relocation or protection measures required prior to the commencement of the developer diversion. This is to provide Northumbrian Water with unrestricted access in accordate Industry Act 1991, to undertake any repairs, alterations and maintenance to the water mains. Niki Mather on 0191 419 6603 or alternatively via niki.mather@nwl.co.uk.</li> <li>In addition, the developer should contact Northumbrian Water to agree allowable discharge network. This can be done by submitting a pre planning enquiry directly to us. Full details and https://www.nwl.co.uk/developers/predevelopment-enquiries.aspx or telephone 0191 419 6603</li> </ul>

and nowhere for people to walk, kids to tiful piece of land. Also, who wants to live zone from the A19 to the residents of

ownership land is concerned, the locations ugh the final quantum will be for the ential Development Zone north of the SWWE n.

r 53% of the total site area is to be retained HLP Policy H21(h) requires that the neral disposition across the allocated site. pplication specific calculation) and our interest although the final provision will be

s worth noting that a strategic water main is all outside of the proposed development ir assets and ensure any necessary development. The easement of this main he easement width, this includes private rdance with Section 159 of the Water ins. For further information please contact

e rates and points into the public sewer nd guidance can be found at 9 6559.

Name	Organisation (where applicable)	Agent	Organisation	Please provide any comments you may have on Chapter 3.0 Design Development
Mrs D M Hornby				Footpaths One multi-purpose footpath, suitably surfaced, NOT tarmac'd around the eastern edge of Ma Maximum width 7ft6ins.Less is more! Resurfacing of the path known locally as the 'White Path' along the northern and western edg surfaced, NOT tarmac'd. The road is also stated to have a cycleway/footpath. This field is a known nesting site for Green Plover (Peewit) and Skylark,already on endangered east across the remaining open space will cause unacceptable disturbance to these birds and during nesting and fledging seasons for the same reasons, and not mown until wildflowers ha An enclosed footpath should be created along the side of the Acklam Grange school field, giv the shops on Acklam Road. Also a foot access to the existing gate in the western edge of the estates to walk to school, rather than causing more traffic through existing housing.
Nichola Davey				This housing allocation is not necessary and should stop. Any 'country park elements' should remain within the site already under construction and NC Newfield Meadow or the connecting green spaces by the addition of landscaping features, fo 'desire lines'.
Nicola Smith				We DO NOT WANT IT!!!! WHY can't you build on areas where you have flatted hundreds of houses but not rebuilt? Ke the only green space we have in Acklam and hundereds of residents rely on this being walkin mandale Road, Acklam Rd and levick Cresent is bad enough at peak times without further tra school round the corner from the meadow with 1200+ students that also use these roads. Th diverting more traffic to it. What about adults and children's mental health?? Has the past ye open greenspace with all the wildlife and plenty of room to exercise and get much needed fro hundereds of local residents. This project has not considered anything but money. Looking at left and it will be surrounding a road and housing estate. Absolutely nothing like we have now ANYONE I KNOW WHO LIVES IN ACKLAM (2020)
Nicolas Mitchell				While it sounds very generous in 3.00 Design Development to include 53% of the total site as Middlesbrough Council land which is already common land and much valued for that. I think wild common land aspect is retained and that the development is NOT turned into a planned much to change the nature of the place.
Peter Davey				This housing allocation is not necessary and should stop. Any 'country park elements' should remain within the site already under construction and NC Newfield Meadow or the connecting green spaces by the addition of landscaping features, fo 'desire lines'.

Mandale/Acklam meadow is acceptable.

edges is also acceptable, again, suitably

red lists. Surfaced footpaths from west to nd others. The grass should not be mown have seeded and dropped their seeds. giving access to Lodore Grove and thence he school field for pupils from the new

NOT damage the area on Mandale Meadow, footpaths, cycle paths, play equipment or

Keith Road or Marton Burn Road??? This is king distance. Pre covid the traffic on traffic. You have Acklam Grange Secondary This is already a very busy junction without year taught you nothing?? I think having a fresh air and been an absolute saviour to at the plans there will be very little green how. This is NOT ACCEPTABLE FROM

as green space, the area covered includes hk the Council must ensure that the semied urban park. In otherwise DON"T do too

NOT damage the area on Mandale Meadow, footpaths, cycle paths, play equipment or

-			er 3.0 Design Development	
Name	Organisation (where	Agent	Organisation	Please provide any comments you may have on Chapter 3.0 Design Development
Poppy Bowyer	applicable)			Do you think the vehicle access and through road will be sufficient for the number of houses
Рорру вомует				bo you think the vehicle access and through road will be sufficient for the number of houses
				What was deciding factor of 1500 houses?
				Can 1500 homes be environmentally friendly long term?
				Will the needs of the clientele have changed by the time the project is finished?
				Do you think that many houses will take away from the integrity and delicacy of the design o
				Do you think that many will take away from the sustainability of the project?
				Are the LAP areas going to translate as somewhere to play?
				How do you intend to entice and encourage use of these areas?
				Will all access and access points be wheelchair and handicap friendly?
				Will all signs incorporate braille?
Rob Atkin				No road through Mandale.
Robert Teate				Do not agree with this delopment at all.
Ronald Dennison				A large open area such as that at Stainsby would be welcome for exercise and for nature and rights of way to the south and the west next to the A174 and A19 will be included.
Scott Elliot				Primary road.
				Same comments as Chapter 2.
Sean Marshall				Excellent design but measures to keep it in good condition needs to be taken. Proper park se
Sofia Torre				"The location and design of the primary road has emerged following three consecutive round consultation you had already made your mind up, we were faced with developers and behind not able to face the community how pathetic. Questionnaires that were loaded questions an What is incredulous is that again perform a consulation, hiding behind covid to not show you see by faces what you are doing is destroying our only green area shame on you all, shame o You talk of easement , but where will be the easement when you will be blocked joining the lights, larger roundabout or non at all, you are going to create the biggest bottleneck but you becuase you all probably live somewhere else as is always the case
Sonia Bowler				That roundabout is already congested with traffic!
				Sorry you haven't convinced me.
				No road through Mandale Meadow!
		l		ואט וטמע נוווטעצוו ואמוועמוב ואובמעטש:

es (1800ish) within the development?

## security

inds of community consultation" I laugh at ind their skirts was the town and planning and biased, no where to give true feelings. our faces and to do it on line so you can't e on you all.

e bottom end of Mandale road? Traffic ou won't be breathing in the fumes no

Name	Organisation (where applicable)	Agent	Organisation	Please provide any comments you may have on Chapter 3.0 Design Development
Stacey baillie		Stacey.baillie@icloud.com		Unable to comment as there are no details
Stephanie Atkin				Do whatever you will on private land but NO road through public greenspace.
Stephen Connors				Thoughts previously mentioned
Steven Brown				<ul> <li>3.6 Network of Paths</li> <li>The final layer to be applied to the design</li> <li>development will be a network of paths, connecting</li> <li>and tie together all aspects of the masterplan layers.</li> <li>The path structure, as its developed, will navigate</li> <li>through all the Landscaping conditions creating</li> <li>a network of hierarchy throughout the site. Each</li> <li>development area should be able to access all areas</li> <li>of the site through this integrated path structure.</li> <li>At this stage all paths are shown as principles</li> <li>for indicative purposes</li> <li>What will be the connection with regards to Stainsby Hall Residents</li> <li>3.0 DESIGN DEVELOPMENT</li> <li>3.8 Green Space Calculation</li> <li>The adjacent Diagram 3.7.1 indicates the strength of</li> <li>the landscaping proposal by displaying the extent</li> <li>of green space in comparison to development area,</li> <li>explored further in section 4.0.</li> <li>The diagram highlights a primarily landscape</li> <li>setting for development clusters with connecting</li> <li>infrastructure.</li> <li>An equivalent area to over 53% of the total site is to</li> <li>be retained as green space.</li> <li>The diagram indicates a false representation of green space</li> <li>Private land on the South of the site is included in the colour diagram where as all other area more green space. This should be grey and the red line adjusted to the correct site plan</li> </ul>
Stewart Jones				Can you look at incorporating a scheme like this in the CP This is from Wetherby were they created an adventure cycle track for children
stewart jones				SEE EMAIL 05/03/21. FILE CANNOT BE ATTACHED           Essential low density is only approved, Delighted that the residential dwellings were removed

reas are grey. This gives a false indication of

ved from Mandale meadow

Name	Organisation (where applicable)	Agent	Organisation	Please provide any comments you may have on Chapter 3.0 Design Development
Thomas Maunder				<ul> <li>*p26, 3.1. the design for the primary road system is not fixed, the spine road can be cancelled only. No weight can be attributed to the new LP in the planning process in accordance with th current LP is being based on now outdated LPs which take no account of the changes in lifest forever. The planning is still at a very early stage and can be altered. With the government's cemergency and even more recent murmurings about protecting nature I very much doubt the challenge if they dropped the plan for a road through Mandale meadow, or, indeed, if they d Pearson's land. This would mean fewer houses but the council is planning in excess of 1000 n extra amount of housing could be built on landscaped brown field sites which are on the count *p27, 3.2. SuDs and water channels need careful consideration. A large lake planted with bog reduce the need for numerous SuDs which may be less effective although the idea of some sr is attractive.</li> <li>*p29, 3.4. There will be traffic congestion at various points if such a large number of houses at the A1130 if a road exits at the Mandale Road roundabout which is already a considerable pin *p30, 3.5 and 3.6. and 3.7 A dedicated, separate cycle path, rather than a mixed use one is a problems, or the many cyclists who fail to ring their bell, are a danger to pedestrians. People move out of the way in time to avoid being seriously hurt. I think the option of one single, de good idea but not a 4.5m wide one. 1.8 m is more than wide enough and most cycle commut mornings and early evenings. The series of multiple paths shown through the existing open p happen, they will destroy the feeling of being in the countryside - the very thing local residen road through Mandale, just one single, narrow dedicated cycle track.</li> <li>*p 32, 3.8. The green areas around new housing clusters is an excellent idea but leave the exist many houses needed in the new development. Much more of the land between housing clust and give a real sense of being in the country rather than a sterile</li></ul>
Tim Allen				Would it not be possible to allow walkers / cyclists to use the 2 smaller current bridges that c into thornaby?
Trevor King				We can't control what happens on privately owned land but we want NO ROAD THROUGH MANDALE MEADOW/WOODS.
Val Young				No road through the meadow

lled and the new estate have a loop road in the guidance set out in the NPPF. The estyles since the covid pandemic altered life 's commitments to tackling climate that the council would face any legal y did not pursue the purchase of farmer D more houses than needed and even the pouncil's register.

oog plants and marginals at it's edges will e smaller SuDs with pond dipping platforms

s are built but it will be particularly bad on pinch point.

a good idea as those with hearing le with mobility issues may find it difficult to dedicated cycle track through Mandale is a nuters will be cycling in the same direction n public space at BB Valley should not ents love about the Bluebell Beck Valley. No

existing open public land alone. Nor are so usters should be green to protect nature ment should happen on Farmer Pearson's

cross over the a19 to link up with paths

## Question 5 – Please provide any comments you may have on Chapter 4.0 Land Principle

Name	Organisation (where applicable)	Agent	Organisation	Please provide any comments you may have on Chapter 4.0 Land Principle
Alexander Henegan				A great deal of thought has gone into landscaping and creating a range of amenities for those using the p Attention to biodiversity is also strong.
Aiden Woodward				I love the country park and the idea of having smaller play areas interspresed throughout the development thing and needs to look as nice as the pictures shown, and be well maintained after completion.
Aji Varghese		Aji Varghese		Good
Alan Liddle	Stainton and Thornton Parish Council	, , , , , , , , , , , , , , , , , , , ,		Play areas and green spaces are an important part of the development as a whole and should be maximis
Alan Turley				Environmental Impact: The Masterplan document states "The character of the development will be definimportance of nature. It will enhance and extend existing habitats" What evidence have the council got tutilised as farm land serves to provide a natural habitat for a variety of species including deer and foxes. humans and avoid contact wherever possible. To suggest that they will happily co exist alongside this dee be displaced from the last remaining natural habitat. Local reports already indicate that deer have been of the neighbouring Borough. Deer alongside a road with a high volume of traffic is a recipe for disaster for The existing hedgerows that provide and have provided a home for other animals for over a hundred yea been on the existing phases. The building of houses in place of farm land will never alter the carbon footprint of the town for the bett needed natural drainage which will be lost should the development go ahead. It's also safe to assume the car and will be drawing resources such as gas and electricity. How does any of that equate to meeting the Existing facilities: The council intends to spend tax payers money to develop and maintain a country park access to a vast amount of green spaces. The area from Gayton Sands along the green belt is surrounded complete with kickabout pitch. Beyond that you have Fox's wood leading out onto more green space and as far as Mandale in one direction and Low Lane in the other with only having to cross one road. It's well nature trail. To improve access to this area for phase two of the existing development would simply take the new estate onto the existing green area. This could be achieved at a fraction of the cost to taxpayers Historical Impact: The existing land has been farmed for over a hundred years and is the last remaining e Acklam area. The council has already permitted building on other previously farm land in the town stretce Thornaby. To allow this development to take place will rob future generations of the opportunity to see that co exists wi

park.

ment. The country park is key to the whole

mised where possible.

efined by the landscape setting and the ot that this is achievable ? The land currently es. Both species are naturally suspicious of development is clearly inaccurate. They will en displaced and sighted in urban areas in or both them and motorists. years will be wiped out as they have already

etter. The current fields provide much that each house built will have at least one the councils reduced carbon targets.

ark. The current developments already have ed by trees leading out onto an open field and another pitch. From there you can walk ell serviced by a path and has an existing ke the construction of a further path from ers.

g example of the agricultural heritage of the etching from the borders of Hambleton to the land being worked and the nature

Name	Organisation (where applicable)	Agent	Organisation	Please provide any comments you may have on Chapter 4.0 Land Principle
Alan Turley				Existing facilities: The council intends to spend tax payers money to develop and maintain a country park access to a vast amount of green spaces. The area from Gayton Sands along the green belt is surrounded complete with kickabout pitch. Beyond that you have Fox's wood leading out onto more green space and as far as Mandale in one direction and Low Lane in the other with only having to cross one road. It's well nature trail. To improve access to this area for phase two of the existing development would simply take the new estate onto the existing green area. This could be achieved at a fraction of the cost to taxpayers.
Amanda Stevenson				4.3 I cannot see how building a road through the Mandale Medow will strengthen or expand the existing will result in increased pollution levels, reduced green space and have a negative impact on pedestrians a
Amy Lord				<ul> <li>4.4 Play areas. The new play area on Trimdon Avenue has been a consistent source of problems with anti How will any similar areas in this area be monitored?</li> <li>4.5 Additional paths in the meadows not impacted by the road seem unnecessary. One of the attractions be reduced by the additional of gravel paths. This will also attract dirt and quad bikes, which are a constant of the attractions area attracted by the additional of gravel paths. This will also attract dirt and quad bikes, which are a constant of the attracted by the additional paths attracted by the additional of gravel paths. This will also attract dirt and quad bikes, which are a constant of the attracted by the additional paths attracted by the additional paths.</li> </ul>
angela barber				AS a resident of this area, I fear my house value will lower so close to this new road. There will be No where to walk my dog There would be Little or no space for children to play safety in area An area to exercise my self and enjoy picnics with the family Local wild life will loose there home and endangered species plants and animals will loose there environn Why should be suffer ill health because of further pollution We pay council tax for green space- will our council tax lower-expect not Increased noise during the day and night- lack of sleep and depression result All you want to do is provide new access road to the estate- why cannot they come around down downsin happened. I feel the new road will increase traffic into Middlesbrough through our area. I do not want or need the road as I do not drive- I doubt it will be included on the bus route, so it does me In fact everything about it is BAD
Angela O'Byrne				Hands off our meadow!
Barbara Keville				Formalising footpaths, woodland, dog walks recreation areas is only going to sterilise the existing areas. I orchards or allotments when people these days want small formal gardens that require no work.

rk. The current developments already have ed by trees leading out onto an open field nd another pitch. From there you can walk ell serviced by a path and has an existing se the construction of a further path from rs.

ng habitats. The road will be a rat run that s and wildlife.

nti-social behaviour since it was installed.

ns of this land is its natural state, which will tant problem in the area.

nment

side and Acklam road instead as always has

me no good.

. I cannot see any benefit in formal

3arry Jobson		Organisation	Please provide any comments you may have on Chapter 4.0 Land Principle
	South Tees Green		However, should the scheme go ahead, we have noted a number of positives and negatives in the propositives and negatives
	Party		which we have noted below.
			Positives
			· Commuter cycle route
			• Additional ponds and swales incorporated into the site, to compliment those existing, and the proposed habitat, and potential for water vole expansion from Bluebell Beck.
			· Previously proposed housing on eastern side of Bluebell Beck have now been removed
			<ul> <li>New woodland [including carr], grassland, and wetland habitats – including woodland understory [often</li> </ul>
			• New foot/cycle paths
			· Pedestrian-friendly crossing points
		· Formal and informal play areas	
			· 20mph speed limits on tertiary roads, and 10mph in 'home zones' welcomed.
			Negatives
			· Loss of open space
			· Loss of open views from existing housing and green spaces
			$\cdot$ Loss of trees and grassland habitats created in the 1980s and 1990s that are only now maturing.
			· Loss of marsh habitat [location of original 1980s Mandale Pond – filled in in 1990s when A19 was widen
			Increased traffic noise for existing houses off Mandale Road. Additional Comments
			• Wet areas on Mandale Meadow could be opportunities for additional wetland creation. Historical maps that was lost to development. New ponds could make-up for this loss.
			· Secondary roads should also be 20mph, with traffic calming planned in, to prevent these become rat run
			· New tree planting within the country park should reflect locally native species, as not all British native tr
			· Seeds for grassland, woodland understory, and wetlands should be sourced from local biodiverse sites v
			hay, harvested from these local sites, will contribute to their management, and ensure that plants are ad
			· Grassland seeds should be sown on sub-soil, as this will ensure species rich grassland is not lost to more
			soil. This will also ensure that grassland is slow growing, and as such will save the council money by requi
			sown on top-soil.
			• Scrub should include species that were found nearby historically, but are no longer present, such as gore field names on tithe maps from the 1800s.

posals, and also have additional comments,

sed SUDS. This will provide extra wetland

ten overlooked]

ened]

aps show a pond along the eastern boundary

runs when traffic builds up at peak times. e trees are locally native.

s within the Tees Valley. Scattering green adapted to local conditions.

pre vigorous species that enjoy nutrient-rich quiring mowing less-often than grassland

gorse and broom, which are referenced in

Name	Organisation (where applicable)	Agent	Organisation	Please provide any comments you may have on Chapter 4.0 Land Principle
Ben Stephenson	Persimmon Homes Teesside			<ul> <li>Section 4.8 Play and Sports Provision</li> <li>Whilst we understand the aspiration of providing a Local Area for Play (LAP) within one minute walk time sheer quantity of LAPS around the site may lead to a number of issues.</li> <li>The 20 LAPs identified on the plan in Section 4.8 of the report are in addition to three LEAPs, a NEAP, ma pavilion and a multi-use games area / tennis court. This seems excessive for a site of this size. As well as I liability in the long term, these areas could also lead to conflict between surrounding residents and users points for antisocial behaviour.</li> <li>The development is to be supported by a clear, safe network of footpaths and links. We therefore believ focus in terms of play provision be on the quality of areas provided rather than quantity, ensuring that LI on the public footpath network and appeal to as big of an age range as possible. We believe that this mo potential for conflict on the estate once constructed.</li> <li>Section 4.17 Indicative North Gateway Study</li> <li>We note that the image associated with this section of the report identifies an almost continuous line of form part of the adopted highway.</li> <li>We have found from our experience elsewhere throughout the region that the adoption costs associated highway can be substantial. Whilst the aim of incorporating substantial avenue tree planting is therefore associated with such an approach are considered alongside the other measures suggested by the docum remains a viable proposition. This is particularly important as the document suggests the verge along all will incorporate tree planting.</li> <li>Are the Local Highways Authority prepared to adopt the trees?</li> <li>Have the costs of adopting street planting been identified and considered as part of the viability review</li> </ul>
Bethany Thatcher				I am very pleased with the proposed design of the landscape. It will be lovely to have such a nice area wi

me of each property we believe that the managed sports pitches with associated as being a serious and costly maintenance ers, particularly if they are used as gathering eve that these should be utilised and the t LEAPs are located at convenient locations more concentrated approach will reduce the of avenue tree planting along the Stainton ic cycle route we would expect this area to ted with street trees adjacent to the pre admirable, it is important that the costs ument to ensure that the overall scheme all primary, secondary and tertiary routes ew of this document?

within walking distance

Name	Organisation (where applicable)	Agent	Organisation	Please provide any comments you may have on Chapter 4.0 Land Principle
Catherine Howell (Boyle)				<ul> <li>4.1 Country Park - the 'country park' overlays a well used and well loved green space that serves local resuse vehicles. Residents have particularly made use of the space lately for physical and mental wellbeing, will be bisected by a major road, which will be used by traffic to avoid congestion to estimated numbers traffic will be driven to the area from outside as it will be marketed as a visitor attraction (see Wynyard, I massively increase pollution and noise and spoil the area for local people. There will be substantial and i conservation value, especially during the construction phase.</li> <li>"Green Commercial and Community Hub" - what is 'green?' What does this mean in practice?</li> <li>"Food growing and allotments" - three is no shortage of space within Middlesbrough for food growing ar currently pursuing a policy of allotment self management, so how would this be managed, who would be accommodated in future budgets? Public orchards require and annual management cycle. Again, who w food be made accessible and how would this be budgeted given the constraints acknowledged by MBC a p36 "Urban Pollinators Project" - what is this?</li> <li>4.5 "Commuting superhighway" - how is the safety of pedestrians and cyclists to be maintained on a road The pollution and noise will make it unappealing and dangerous for those using sustainable transport. H quality network beyond the proposed development?</li> <li>p41 Allotments designated in the area that most frequently breaches air quality limits in the town, where activities unpleasant at best? How will the management of these allotments be incorporated within Mid Are staff adequately resourced to be able to do this? Is there an anticipated demand for allotments from gardens?</li> <li>Community growing/orchards - is there a demand for these? How will they be managed and who will ma 4.1.2 Who will be responsible for the long term upkeep and maintenance of 'public art' and will this be constructing and community hub with spaces for eating, activities etc. Ho</li></ul>
Charlotte McAdam				4.5 - page 39 - you have a proposed access point to the path network at the gate for Acklam Grange School currently. However, as a house that backs onto the school field, the idea that people would be encourage make us feel significantly less secure.
				4.14 - page 46 - you identify that a significant outcome of public consultation on the Country Park is that Country Park, and you state that these issues have been addressed in the new masterplan. However, you coming through Mandale Meadow and onto Mandale roundabout, and this does not address this issue at

residents well. Most access on foot; few ng. The proposed country park development rs of 12,000 vehicles per day. Additional d, Flatts Lane, Billingham Beck etc). This will d irreplaceable damage to the area's

and small allotment waiting lists. MBC are be responsible and how would this be would be responsible for this? How would C at the current time?

bad being used by 12,000 vehicles per day? How will this link with the existing poor

ere noise and fumes will render allotment Iiddlesbrough's current allotment strategy? om residents that will have houses with

manage them?

e costed into MBC budgets for the future? hout a road through the middle and

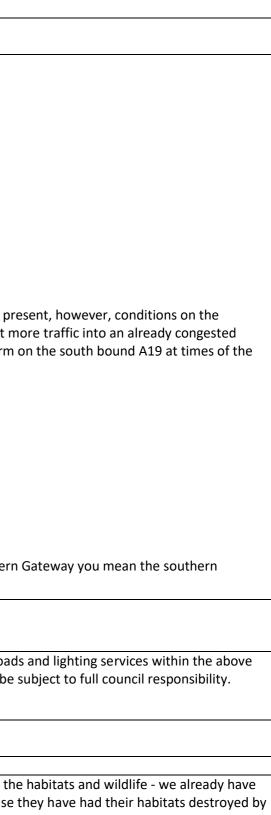
Covid restrictions, anticipated to last for

dence in the proposal!

hool. This gate is very rarely opened aged to use this as an access point would

at new roads should be kept away from the rou are continuing to have an access point e at all.

Name	Organisation (where applicable)	Agent	Organisation	Please provide any comments you may have on Chapter 4.0 Land Principle
Chris King				
				'The strategy at Stainsby is simple. Everyone will be
				able to access paths and routes that take them where
				they want to be, whether this is to a neighbourhood
				play area, the commercial centre, the country park,
				or further afield and into Middlesbrough or the
				open countryside. The adjacent diagram shows an
				indicative proposal, subject to detailed design.
				The hierarchy is such that a strategic segregated
				pedestrian and cycle route at 4.5m wide will be
				attached to the main roads providing a commuting
				'superhighway' into Middlesbrough and surrounding
				areas.'
				The idea of a safe superhighway into Middlesbrough and the surrounding areas is highly desirable. At pr
				Mandale Roundabout can be challenging and indeed dangerous at peak times. The introduction of yet n
				highway is hardly safe. Indeed, long lengthy queues of traffic using the Mandale interchange often form
				evening commute.
				'Indicative Northern Gateway Study
				The Northern Gateway to the site is one of the most
				significant moments in the Stainsby masterplan,
				creating a distinctive landscaped focal entrance
				arrangement. This moment includes a pedestrian
				focused crossing point with natural traffic calming
				features to emphasis the transition into the Country
				park. '
				It would be very interesting to see the design for the entrance onto Mandale Rd? I presume by Northern entrance?
Christine King				We can't control what happens on privately owned land but we want
				NO ROAD THROUGH MANDALE MEADOW/WOODS.
Christopher Bieda				In light of the above I would like to establish who will be responsible for all green areas, pavements, road
				contested areas. surely with this being a major through road, it should be adopted by the council and be
				(PLEASE CAN YOU ADVISE)
Claire Boyd				We can't control what happens on privately owned land but there should be
				NO ROAD THROUGH MANDALE MEADOW/WOODS.
Claire Di Cicco				No to a road.
CLAIRE KANE				The pictures are misleading it will be a black tarmac road for people to speed up and down destroying the
				foxes owls and bats around the area that are walking and flying around our 40 + year old estate because
				the new houses on Jack Simon Way estate



Name	Organisation (where applicable)	Agent	Organisation	Please provide any comments you may have on Chapter 4.0 Land Principle
Claire Wilks				<ul> <li>4.1 Paths are not needed for recreation in the area. People can do that anyway without spoiling the natural landscape that there is there. These plans showing paths and cycle paths of 3.5-4.5m will take away the natural beauty of the landscape and fields, creating a maze of gravel.</li> <li>There are play and sports provision areas already in the local community, Acklam Grange School, Acklam Green Centre and the Acorn Centre as well as Stewart Park</li> </ul>
				The road speed limit will not prevent people speeding to use the road as a cut trough to miss out traffic in the A174. This will be dangerous for those using the area especially children cycling and playing.
Colin and Morag				*p34, 4.1. The landscape is far more important than the built environment in this proposal. We have Climate Emergency and the rapid decline o
Bailey				wildlife to be concerned about. All building construction pumps carbon into the atmosphere and MBC has signed up to becoming carbon neutral. More than 53% of the land needs to be green and allow nature to grow and flourish and wildlife needs some 'wild' areas in order to do that. The recent sad sight of a baby deer running frantically around the streets of Thornaby searching for it's mother tells us we have already destroyed far too much of the natural environment with endless house building. Middlesbrough needs to set an example and put nature before profit. 'Ensuring the Country Park permeates the development in terms of its character throughout the site'. I strongly disagree with this statement. The existing public open space can be left as it is and the new development can blend seamlessly into the natural landscape already on the Bluebell beck valley and mandale. There is no need for play parks or other man made structures on the existing open public space which local residents love as it is. If people can't find their own routes across the existing open public space perhaps a country park setting is not right for them. There is no sense of adventure or exploration in an area with endless paths. These plans for multiple paths cause destruction and carbon release. Most, if not all, of the paths are too wide to allow for a sense of quiet or solitude or a oneness with nature. Very narrow natural paths caused by people exploring, such as 'the fairy path' on Mandale, are the best kind of paths for solitude and quiet. A multitude of man made paths is very constricting and unnatural.
				*p35, 4.2. SuDs need to be more carefully thought out than they have been on Mandale as the Mandale SuDs floods in winter and dries up in warmer weather, leaving wildlife such as tadpoles and invertabrates in the flooded areas to die in isolated mud puddles which soon turn to hard, dry clay. The Mandale SuDs should be enlarged and made deeper in the central area to prevent the unnecessary death of wildlife. *p36,4. 'facilitating the movement of wildlife throughout the site' The green corridors need to be much wider than they are on the plan to allow wildlife movement throughout the site. 'The woodland type' only native deciduous trees are mentioned but there needs to be some native evergreens included in the planting for the easement of traffic noise pollution such as English yew, holly etc. Hornbeam should also be planted as it attracts a moth whose only habitat is hornbeam.
		<ul> <li>'In other places new hedgerows will be planted to break the monotony of the long sewer easements' please do not apply this to the existing ope public greenspaces, we love our well established and natural meadows which have occurred without man's interference! The large meadow on Mandale is much loved and attracts a vast range of insects which are vital pollinators and provide food for the small mammals, birds, damsels and dragonflies. You can't improve a natural landscape.</li> <li>'with naturalistic earth mounding using the construction spoil'. DO NOT put construction spoil on Mandale meadows, it will despoil the environment. Dumping it on Mandale will destroy the existing flora and fauna there. Use it on your new development. Instead of relying on Tees Valley for ideas you should consult with Greenstuff admin as they know the land and it's flora and fauna best.</li> </ul>		
				*P37, 4.3. The landscaping plans, apart from paths being too wide and numerous, are fine except on the existing open public green space which should be left as it is. Public orchards are a lovely idea but would be better planted in deprived areas as a source of free fuit. *p38, 4.4. Recreational play for children is better served by natural greenspace than man made structures as it develops the imagination, peer friendships and co-operation, conversation and creativity. Today's children have far too much organized activity in terms of electronic gadgets, they need natural green spaces in which to develop physical skills and learn their body's limits. *p39, a 4.5 metre path through Mandale meadow and the beck valley is far too wide and destructive. 2.5m and 3.5m paths are ridiculously numerous and too wide, they need reducing in size and number and kept to the new development with the exception of one narrow, dedicated cycle path on the existing open public space. I'm not sure why 'potential entry points' are shown on the map as places like Mosswood Crescent already have access to the existing open public space.

Name	Organisation (where applicable)	Agent	Organisation	Please provide any comments you may have on Chapter 4.0 Land Principle
				<ul> <li>*p40, 4.6 as above, reduce the width and number of paths and only one, narrow, dedicated cycle path the space. Informal paths should not be gravelled or their edges close mown as that causes the loss of inform nature. 'Desire line' paths do not need to be mown, they occur naturally through the footfall of wildlife a *p41. DO NOT dump excavation spoil on Mandale meadow, calling the spoil 'landforms' does not detrace a meadow and killing off a large area of meadow. Use your building spoil where you remove it, i.e. on the want your rubbish dumping on them and scarring the landscape. NO ROAD through MANDALE.</li> <li>*p42, 4.8 please keep LAPs and LEAPs in the new housing development and not on the existing semi wild opportunity to play and stay healthy in the existing green space, local children play all sorts of imaginative natural green space. Man made paly areas tend to get trashed by teenagers.</li> <li>*p43, 4.9 the first LAP pictured on this page is too small for a play area, it needs to be at least 5x as large example of how to use excavated spoil on the new estate, and with encouragement, young children can of a story such as The Billy Goats Gruff as well as being fun for slightly older children. The LEAP shown in mounds could be higher for sledging down in the winter for example. again, keep LAPS, LEAPs and NEAP *p44, 4.12. Public art and signage is not needed on the existing open public greenspace although some r path would be a good idea as the old signage is worn out and fails to show much of the wildlife we have aware that we have water voles in and around the beck as the signage says so. Art doesn't lend itself to made structure.</li> </ul>
				*p45, Hedgerows are welcome habitats and provide both shelter and food for wildlife, the denser planter and safety for wildlife. 4.13 please leave the existing open public green space exactly as it is other than s which should stay in place to prevent entrance to Travellers and off road drug runners bikes. *p46, 4.14. The problem with the 'vision' of the country park is that it is too manicured and formal, whice their intention. Leave Mandale and the BB Valley as they are - richly biodiverse, semi wild natural green country park all we see is another town park such as Albert park, too manicured, too manmade to be a b *p47, 4.15, retaining the existing open public green space as it is, is much more important to re *p48, 4.16. Leaving the existing open public green space as it is with NO ROAD through Mandale, just a lo manicured 'country park' will flow into the semi wild existing area and make a pleasing change to the hea *p50, 4.17, there is no need for 'an indicative gateway' at the northeren end, i.e. Mandale meadow as it build the road through the meadow and save a lot of money. Residents don't need or want an increase in The combination of road, 4.5m path and all the planting and dumping of construction spoil on Mandale is mounds' created from excavated spoil will not grow healthy trees and shrubs. Central reservations will no Western Extension. No road through Mandale, just a loop road through the new development. *p51, it isn't clear where the SuDs etc in the map on p51 are going to be, hopefully not on Mandale meadow Mandale meadow are vital for wildlife. Councillors may just see long grass on a map, it isn't what resider *p52, the 4.5 m multi use path is far too wide for a rural country park look.
Darren Middleton				Also it states a 100 acres of new green space will be available? For scale the 2 football pitches are approximately 4 acres. Can't see another 96 acres of new green public space being created. The majority of the green space on t Also the 20,000 trees that are to be planted and the creation of wetlands. How many established trees at The road that will run up through Mandale meadow will destroy existing nature reserves.
Dennis Mccabe				I personal like the landscaping that the site will bring
Emily quinnt				No road necessary. Do you want people and animals to get run over?Yes to Country Park Yes to houses yes to road

through the existing open public green rmality and the feeling of being close to and humans.

act from the fact you are dumping waste on the new housing estate. Residents do not

Id, public open green space. There is ample ive games and stay fit and healthy on our

rge. The NEAP shown at Houston is a good on use such equipment as an acted retelling in Rome is not adventurous enough. The APs on the new estate.

e more informative signs next to the gravel e in the area. Interestingly, MBC are fully o natural spaces as it is obviously a man

ted hedges are best to provide more shelter some hedging by the Mandale metal fence

ich is the opposite of what MBC claim is n spaces. Where the council see a beautiful beautiful rural retreat.

residents than green flag status.

loop road through the estate, means the eavily manufactured park.

it is well known and well used. Just don't in air and noise pollution.

e is not wanted. The 'naturalistic earth not be needed if there is no Stainton Way

adow. All the grasses and plants in ents and wildlife see.

n the pic is existing. and existing wetlands are to be destroyed?

Name	Organisation (where applicable)	Agent	Organisation	Please provide any comments you may have on Chapter 4.0 Land Principle
Gill Mollard				This housing allocation is not necessary and should stop. Any 'country park elements' should remain within the site already under construction and NOT damage the area on Mandale Meadow, Newfield Meadow or the connecting green spaces by the addition of landscaping features, footpaths, cycle paths, play equipment or 'desire lines'.
Glen Instone				Pg 34: New Structural Woodland Habitat - this sounds good but what about existing habitat. We have deers and foxes who have this as their habitat today. There are also great crested newts in the pond that is on the boundary line. Have you considered this? The last time I checked and was trying to get planning in a neighbouring county then this was an issue.
				Pg50: A number of native hedgerows will be removed accoringing to your plans.
Graham Hadfield				Page 35 - As mentioned above, real life experience (as opposed to desktop modelling) demonstrates the inability of SUDS to drain the land, which suffers from waterlogging and flooding all the way through into the Acklam Grange School grounds.
				Page 41 – All wonderful in theory but real life isn't like that. Spending cuts mean that park maintenance is one of the first services to suffer. That is demonstrated in real life by the lack of maintenance of the "country park" along the A19 north of Mandale Road. The copses are a mixture of a neglected tangle of brambles &c which trap litter & attract fly tipping and the homes of drug/drinking dens with burned out furniture and abandoned shopping trolleys.
Helen McGregor				Man-made play areas and paths should be restricted to the housing area with the existing meadow and woods left for discovery of natural habitats.
Hilary Morley		Hilary Morley	Resident	Refer to chapter 1.0
Ian Etherington				Happy with this as long as it is delivered as promised.
lan Rogers				4.3 Habitats and Biodiversity - The plans will destroy mature meadow that cannot be replicated. There are plans to alter Blue Bell Beck, but while manufacturing a 'more diverse' habitat you risk destroying that of many protected species! Has anyone actually studied what exists already or just done a desktop assessment?
Jacqueline Jones				It must be low density and light pollution kept to a minimum in the woodland areas
Jacqueline Young				How do you propose growing a man made country park
jamie barber				frankly, none of this should go ahead. you're planning to destroy natural green space and animal habitats that are at a premium in Middlesbrough.
Jean Franklin				Page 34 'Quiet areas' There will not be the possibility of quiet areas if a 7.5m 30mph carrying 120000 vehicles a day goes through the development.
Jenny McCullagh				How many years will it be before there is any wildlife in this area again? Once it's been demolished there will be nothing but houses for years. And it's very misleading to fill these plans with photographs of existing forests. Forests that have been there hundreds of years, not a few baby trees planted in an attempt to disguise the financially motivated plans.

Name	Organisation (where applicable)	Agent	Organisation	Please provide any comments you may have on Chapter 4.0 Land Principle
Jill Hadfield	(where applicable)			<ul> <li>Page 35 - As mentioned above, real life experience (as opposed to desktop modelling) demonstrates the inability of SUDS to drain the land, which suffers from waterlogging and flooding all the way through into the Acklam Grange School grounds.</li> <li>Page 41 – All wonderful in theory but real life isn't like that. Spending cuts mean that park maintenance is one of the first services to suffer. That is demonstrated in real life by the lack of maintenance of the "country park" along the A19 north of Mandale Road. The copses are a mixture of a neglected tangle of brambles &amp;c which trap litter &amp; attract fly tipping and the homes of drug/drinking dens with burned out furniture and abandoned shopping trolleys.</li> </ul>
Joan Hornby	Member of the Friends of Blue Bell Beck (fobbb)			<ul> <li>I was unable to find Rodwell et al but did find Rodwell and Patterson 1994 Creating new native woodlands in Britain, I also found N Brown, Oxford Forestry Institute 1997, Redefining native woodlands.</li> <li>There seems to be some contention between these 2 studies " the term native is misleading as it creates an arbitrary and ecologically unsound distinction ". How I understood this " how do we know what would be native as humans and climate have had a huge impact over thousands of years ".</li> <li>With this in mind I think that the species of trees and shrubs that are already successful and flourishing in the conditions of Blue Bell Beck should be preferred.</li> <li>The oak, quercus robur, and hawthorn should have the majority of numbers, a higher ratio, over other species named in Rodwell. The oak and hawthorn are the very best for wildlife species numbers. Holly, rowan, crab apple, cherry and hazel in lower numbers will provide extra wildlife and human interest.</li> <li>These species are mostly recommended in Rodwell, it's the proportion/ratio of numbers that are important.</li> <li>There is no need to plant elder it will find its own way</li> <li>The existence of Ash dieback disease along Blue Bell Beck probably means that any ash whips will die.</li> <li>There is a scheme to propagate elm saplings from mature trees that have survived Dutch elm disease, also currently present in Blue Bell Beck, perhaps you could source some of these special elms and give them pride of place near the new visitor centre. Kudos for MBC.</li> <li>I would argue against "encourage dynamic process wetland habitat to dry grassland " this will promote the loss of habitat as most nature conservationists will agree, wetland has to be managed to maintain a diverse habitat. Otherwise the loss of ponds and wetland will mean a decrease in diversity.</li> <li>Random hedgerows across the meadows will create problems for the tractor/mower drivers. Existing wildflowers may be destroyed in the process of plating. Existing hedg</li></ul>

lame	Organisation (where applicable)	Agent	Organisation	Please provide any comments you may have on Chapter 4.0 Land Principle
oan Hornby				The Mandale Meadow car park should have at least 20 parking spaces considering the pre COVID-19 use, sited on the meadow side of the road will mean dogs and people will not have to cross the road. Barriers will be needed on both sides of the road to deter unauthorised vehicular access.
				The areas on the lower Mandate meadow, in between groups of trees planted about 40 years ago, will be close to the road as it crosses the beck, please barrier these areas before construction begins to prevent the accidental straying of plant vehicles as these areas have species of orchids and other wild flowers growing there.
oan Pollak				I feel that there has been little thought given to hedges in the plan. There are some quite ancient hedges in the landscape which are former field boundaries. As they are particularly beneficial to wildlife, providing valuable habitats and food for a variety of species, as well as improving air quality, it is essential to retain as many of these as possible and improve and extend the variety of native species.
oanne Mitchell				The A19 has already been widened at some cost in terms of physical and mental health and the general well being of residents. Issues exist which require resolution regarding noise and air pollution and ought not to be made worse still by this imposition. The road would destroy the meadow. These sad plans they have to ruin one of the most beautiful parts of Middlesbrough not to mention the habitat of wildlife that will disappear without the meadow. Greenspaces are very precious and need to be kept as they are. Years of conservation and preservation work has been invested. People moved close to the meadow being given to understand it is protected, a greenbelt where no building or any development may ever take place. It may never have been a designated greenbelt but it was the subject of a Deed of Covenant, the land having been gifted to the people of Middlesbrough in perpetiuty. A road is being planned through the meadow to service a housing estate. At the end of the day destroying a pristine meadow which is rich in biodiversity and has never been 'treated' with pesticides and herbicides, is nothing short of ecocide and vandilism and makes a laughing stock of the council's One Planet Living and green strategies. There was always another option, the 'developers' could create an estate loop road similar to the one at Trimdon. The council has stated they won't even pay local residents a penny in compensation for taking our public amenity from us and subjecting us to increased air and noise pollution, damaging our health. thick has there are those with the power who have been involved during many years in the care and preservation, and who will have their lives destroyed, just beggars bleif. Residents already suffer the constant excessive traffic noisead the pollution inflicted upon them To think that there are those who have lived here and who have been involved during many years in the care and preservation for people who use the meadow and those who live 2. Sumated greensplet in the Ayresome ward, includin

Name	Organisation (where applicable)	Agent	Organisation	Please provide any comments you may have on Chapter 4.0 Land Principle
	(where applicable)			The notice delivered to each resident shows a basic outline of the area concerned, part of which is Mand notice gives the impression that the entire area will be Country Park, along with which would come 1700 Road, to 'relieve' congestion on the A19 and serve the 1700 new homes. The plan actually shows the ro- would discharge traffic onto Mandale Road, at a junction adjacent to residents homes where the current foot of their gardens.
John and Janet Roebuck				Amenity, Movement and Play p38 / LAP LEAP and NEAP
				Why has the Council failed to provide amenity provision in the initial phases of the development in relation developed to date, in light of their existing design and green infrastructure policies?
John campbell				Enhance existing meadow with more greenery to reduce carbon

ndale Meadow at the top of the 'plan'. The 20 houses, not forgetting the so called Relief road through Mandale Meadow which nt car park is now situated, actually at the

ation to the 500 dwellings already

Name	Organisation (where applicable)	Agent	Organisation	Please provide any comments you may have on Chapter 4.0 Land Principle
John David Duffy				I recent visited Hardwick Country Park. Wouldn't it be nice to have the meadow extended and have this
				I think everyone has been thought about throughout this section. Cycle routes, dog walkers, kids, fitnes
				We lose some trees from the development of the road, but this will be minor to the promise of
				24000 new treess     1 6km of now species rich (notive hadgerow)
				<ul> <li>1.6km of new species rich/native hedgerow</li> <li>800 ornamental street trees</li> </ul>
				300 fruit trees to be planted as part of public orchards
				It is a vision for the many not the few. It is currently used yes, but 100s if not 1000 will use the new space what will really be something Middlesbrough can be proud of. Just like Marton have Stewart Park, we are Country Park.
Judith Harbron Judith Maunder	Friends of			No development
Judith Maunder	Mandale,			p34, 4.1 the plans for landscaping the new housing estate are laudable except it looks like Albert Park ra are all very wide and too numerous to leave enough space for wildlife. You should not destroy the rich b
	Greenstuff,			the rest of the open public space to satisfy potential residents of the potential new houses. leave the BB
	resident very local			space.
	to Mandale			Quiet areas??? how with an estimate of another 4000 residents using the land plus everyone from south
	Meadow			dog walking/picnic area? it is already too heavily used for any quiet moments such as could be had befor afar afield as Northallerton, Thornaby, Stockton, Hartlepool, Redcar etc. I know this because I carried ou hideously overused just as Stewarts park and Albert Park are. It won't be a natural green space at all. Some large trees need planting on the new estate as well as saplings or it will look like a concrete desert, p36.4.3, close mown grass is not good for wildlife and cannot be called 'diverse'.
				earth mounding of excavated spoil on Mandale meadow is an utter outrage. LEAVE IT ALONE. there is r NO sports pitches on Mandale or the BBB valley. Keep them on the new estate if that is what people wa p39,4.5 a 4.5m (14'9") shared path next to a busy road is an extremely bad idea. A) it is dangerous for ch all ages. It is also an unnecessarily wide path destroying even more of Mandale meadow.
				p40, 4.6 multi use paths are a bad idea. Close mowing besides the paths is a bad idea. No opportunity to
				Path' or gravel path on Mandale - until some one decides it's a good idea to mow wide sections of the he
				wiping out countless butterfly and moth eggs as well as destroying the feeling of being in the countryside wide to enjoy nature. 1.8 is more than wide enough to accomodate wheelchairs and prams and some parts and some parts and prams an
				mowing for people to enjoy nature close up.
				p35, map. it would be better to creat one very large pond/lake on the new estate rather than litter Man
				4.4 Recreational amenity creates something other than a 'country' park but trim trails etc in the new est
				building a road through Mandale will damage the health of eAyresome ward residents, not improve it.
				p41, 4.7 putting walking/running tracks next to a heavily polluted road is an absurd idea and will further biodiversity. Putting excavated spoil on top of Mandale meadow is an absolute NO from me.
				p42,4.8 LAPs and LEAPs may need proper patrols given what already happens to the play parks.
				p42,4.8 LAPS and LEAPS may need proper partors given what aready happens to the play parts. p44, 4.12 we don't need or want public art and signage on Mandale meadow. We want it leaving as the
				p45, I am in favour of thicker native hedging, thin stand alones will not be helpful to wildlife so I would li
				p46, green flag status. I can understand the need for some people to get national acknowledgement an
				acheived by creating air and noise pollution for Ayresome ward residents whose wishes are being comp
				serious traffic congestion to Ayresome ward residents. Bringing public transport into our green space, N
				consequences for residents. HEALTHY, SAFE and SECURE it will not be for Mandale. No other 'country pa

is type of space right on our doorstep.
ess. You name it its there.
ace. Please don't allow the few to stop at acklam can trump them with Stainsby
rather than natural countryside. The paths biodiversity which exists on Mandale and
BBB valley as a semi wild natural green
th Middlesbrough seeing it is a potential
fore Covid lockdowns. People come from out a survey. Th enew park will be
rt, which it will be really.
rich biodiversity on Mandale meadow.
vant.
children and B) it is a serious health risk for
to watch wildlife as there is on the 'Fairy herbage next to the gravel path thereby
de. at 1.8 to 2.4 metres the paths are too paths should be just 1m wide with no close
· · ·
andale meadow with them. state only is not a bad ideaalthough
er destroy Mandale meadow's rich
e richly biodiverse meadow which it is.
like them to be as thick as possible. and status but his doesn't have to be
pletely ignored, nor does it require bringing
Mandale meadow, will have serious park' has a huge road running through it.

Name	Organisation (where applicable)	Agent	Organisation	Please provide any comments you may have on Chapter 4.0 Land Principle
	(where applicable)			p48, I hope those aren't roundabouts on the Mandale meadow??? the legend for the map is not clear on p50, 4.17 it is difficult to decipher the map. It looks like an extra roundabout inside the meadow and drug running off road bikers again. The only 'significant' thing about the 'northern gateway' is all the dar residents. p51, nothing left of the richly biodiverse meadow in that ghastly plan.
Julia Povey				We can't control what happens on privately owned land but there should be
				NO ROAD THROUGH MANDALE MEADOW/WOODS.
Julie Riley	Dotailing	Kabacar Ajaih	Dotoiling	NO ROAD THROUGH MANDALE MEADOW
Kabaser Ajaib Keith Russell	Retailing	Kabaser Ajaib	Retailing	No through road       No road through Mandale Meadow
Keith Young				No road through Mandale, you can do what you like on the private land
Laura McGregor				The proposed landscaping of the current Maldale Meadow will damage it's current role in providing for w landscaping. Perfectly mown lawns and play areas are not educational.
				Native tree species should be planted in rows down streets to prevent streets from looking bare. As per t

on my pc.

nd 'country park' accessible to Travellers and damage it will cause and all the nuisance to

r wildlife and educating children in natural

r the top image in section 7.13.

Name	Organisation (where applicable)	Agent	Organisation	Please provide any comments you may have on Chapter 4.0 Land Principle
Lauren Teate				Page 44. Chapter 4.1 - "Trim Trail & Dog Walking, running and walking routes,
				including areas that promote physical activity in a
				green environment and access for all." Will the roads be fenced off to provide a safe place for dogs to be
				conflict? Will there be secure fields in the new estate for people to allow their dogs to be walked off lead
				recreation users of the park and dogs? Will there be bins provided for disposal of dog waste? These are t
				road poses a risk to dogs, children and wildlife. There must be safe crossings put in place and the road m
				children cannot run onto it.
				Page 35. Chapter 4.3 - If this was all put into place, this would certainly benefit wildlife and nature, howe
				There must be wild areas left untouched and the pathways need to be reduced to allow space for wildlif
				areas that are completely sealed off from the public so that children and dogs cannot trample or disturb
				currently use the farm fields as a means to escape from dogs and people. With this being developed and
				escape routes, there will need to be somewhere for wildlife to be safe from disturbance. This would also
				Partridge, Skylarks and Curlew that already use the agricultural land to breed.
				Page 37 - Chapter 4.3. The scrubland/tree planting seems to encroach onto the existing wildflower mean
				These are already species rich, however scrubland/woodland would certainly be beneficial around the end
				think there needs to be more cut grass areas than there already is on this site. Ornamental and "parklan
				There are many native trees that are beautiful to look at and equally beneficial to wildlife, such as Rowal
				Hawthorn. 300 fruit trees does not seem like very much. Certainly not enough to create an "orchard". W
				fruit trees, which benefit everybody including the wildlife.
				Page 39 - Chapter 4.5 - Why do all of the dozens of paths need to be so wide? Again, this shows that nat
				meadowlands are delicate places and house numerous species of flora and fauna. Tarmac paths at 3.5m
				meadows is not benefiting anything but people. This is ridiculous and completely at odds with chapter 4
				Albert Park with nothing but squirrels, pigeons, crows and ducks living there. Bluebell Beck is special bec
				been left alone to thrive. Leave these paths out and make it accessible around the edges of the meadow
				second. This site cannot sustain hundreds/thousands of visitors every day, which seems to be the intent
				residents do not want to have to deal with the noise and mess of these visitors. In chapter 4.3 there was
				wildlife", however I see absolutely no place where this can be done. The entire place is being paved and
				completely obliterated.
				Page 40. Chapter 4.6 - The 3.5m tarmac paths will also be mown on either side, making these paths ever
				instead of leaving the edges to re-wild as has already happened along the Bluebell Beck Nature reserve a
				on either side and lastly mown paths. Where exactly is nature in amongst these pathways? There is no s
				in tiny sections, which will be trampled by children, bikes and dogs. There is no mention of preventing of
				to the site using these very wide, smooth pathways. Again, this is not in keeping with preserving existing
				Page 42/43. Chapter 4.8/ 4.9. The LEAP and NEAP overlap and spill over to Bluebell Beck. This should cer
				but there should not be play equipment installed on this site at all. The paths will be taking up far too m
				being destroyed to make way for children play equipment. Again there is no mitigation for the disturban
				walkers and people. If there is nowhere quiet for dogs to be walked without children, people, cyclists et
				people in the surrounding areas own dogs and use this area to walk them. There are also many dog walk
				needs to be a place for these dogs to walk off lead without the worry of conflict with children and cyclist
				that this can be achieved, hence why it is so popular with dog walkers. These proposals will cause huge provide the dependence of the size are proposed. Note that the size are proposed as a size of the size are proposed.
				result in dangerous conflicts. This site is not large enough to accommodate all that is being proposed. Na
				side in order to pander to the developers notion of "living within a park". There should be no facilities bu
				play areas must be kept to the new estate side only.
				Page 44. Chapter 4.12. There needs to be an address to the light pollution that will be given off in these
				are several ways that this can be done, from motion sensor lights to lamposts that only shine downward
				problem from the A19 and Teesside Park in the area.
				Page 45. Chapter 4.13. Hedges and fences must be maintained properly. Hedge trimming along the wild
				minimum to allow flowers berries to grow and birds to forage.

be walked? How will you stop dog/wildlife ad safely and prevent conflict between things that MUST be considered. The spine must be secure so that dogs, wildlife and

vever, it cannot become like Albert Park. ife to thrive undisturbed. I would suggest b wildlife. There is a herd of roe deer that id the proposed spine road cutting off their so benefit ground nesting birds such as Grey

adows. I disagree that this should happen. edge of the existing meadows. I do not nd" trees are not needed along the streets. an and Hazel, Horse Chestnut and Why not replace the ornamental trees with

ture and wildlife is placed last. The n wide, cutting through and around the 4.3. This shows that it will become another ecause it isn't paved and because nature has w. Put the wildlife FIRST and the people tion of this "countrypark" so far. The local as mention of "quite places to watch d the "feel" of being in the wilderness

en wider and destroying yet more habitat area. Then there are gravel paths, mown space left for the meadowland apart from off-road motorcycles, which will gain access g habitats, as mentioned previously. ertainly be somewhere for children to visit nuch space as it is without more space nce of wildlife nor conflict between dog tc, there will be significant problems. Many lking businesses using this area and there sts. There is nowhere else in Middlesbrough problems for businesses and may even lature and wildlife is being shoved to one built on Bluebell Beck side. The facilities and

e "well lit" areas in the new estate. There ds. Light pollution is already and huge

der areas must be kept to an absolute

Name	Organisation (where applicable)	Agent	Organisation	Please provide any comments you may have on Chapter 4.0 Land Principle
	(where applicable)			Roadside verges need to be planted with native wildflowers and not for aesthetic reasons. Plants such as vetch, cornflower and poppies are extremely valuable to pollinators. Children/youths have a tendency to burn anything that is wooden and this needs to be kept in mind whe has had the bridges burnt down and replaced with metal bridges.
Leah Davey				This housing allocation is not necessary and should stop. Any 'country park elements' should remain within the site already under construction and NOT damage t Meadow or the connecting green spaces by the addition of landscaping features, footpaths, cycle paths,
Liam Harris				Please see sheet 1
Linda Barker				This housing allocation is not necessary and should stop. Any 'country park elements' should remain within the site already under construction and NOT damage t Meadow or the connecting green spaces by the addition of landscaping features, footpaths, cycle paths, This site allocation will cause SIGNIFICANT detrimental impacts to the existing wildlife site at this location
Lynn Blagg				Leave site as it is to enable residents and others to use it in its natural state for exercise and pleasure and ageing flora and fauna and avoid excess traffic in the area.

as clover, daisies, dandelion, plantain,

hen placing fences. Already Bluebell Beck

e the area on Mandale Meadow, Newfield s, play equipment or 'desire lines'.

e the area on Mandale Meadow, Newfield is, play equipment or 'desire lines'. ion.

and avoid destruction of wildlife habitats and

Name	Organisation (where applicable)	Agent	Organisation	Please provide any comments you may have on Chapter 4.0 Land Principle
M. E. Bailey				*p34, 4.1. The landscape is far more important than the built environment in this proposal. We have Cl
				wildlife to be concerned about. All building construction pumps carbon into the atmosphere and MBC h
				More than 53% of the land needs to be green and allow nature to grow and flourish and wildlife needs s
				recent sad sight of a baby deer running frantically around the streets of Thornaby searching for it's moth
				too much of the natural environment with endless house building. Middlesbrough needs to set an exam
				'Ensuring the Country Park permeates the development in terms of its character throughout the site'. I existing public open space can be left as it is and the new development can blend seamlessly into the na
				beck valley and mandale.
				There is no need for play parks or other man made structures on the existing open public space which lo
				find their own routes across the existing open public space perhaps
				a country park setting is not right for them. There is no sense of adventure or exploration in an area wit
				paths cause destruction and carbon release. Most, if not all, of the paths are too wide to allow for a sen
				nature. Very narrow natural paths caused by people exploring, such as 'the fairy path' on Mandale, are
				quiet. A multitude of man made paths is very constricting and unnatural.
				*p35, 4.2. SuDs need to be more carefully thought out than they have been on Mandale as the Mandale
				warmer weather, leaving wildlife such as tadpoles and invertabrates in the flooded areas to die in isolate
				dry clay. The Mandale SuDs should be enlarged and made deeper in the central area to prevent the un
				*p36,4. 'facilitating the movement of wildlife throughout the site' The green corridors need to be much
				wildlife movement throughout the site.
				'The woodland type' only native deciduous trees are mentioned but there needs to be some native even
				easement of traffic noise pollution such as English yew, holly etc. Hornbeam should also be planted as i
				hornbeam. I n other places new hedgerows will be planted to break the monotony of the long sewer easements' pl
				public greenspaces, we love our well established and natural meadows which have occurred without ma
				Mandale is much loved and attracts a vast range of insects which are vital pollinators and provide food f
				dragonflies. You can't improve a natural landscape.
				with naturalistic earth mounding using the construction spoil'. DO NOT put construction spoil on Mand
				environment. Dumping it on Mandale will destroy the existing flora and fauna there. Use it on your new
				Valley for ideas you should consult with Greenstuff admin as they know the land and it's flora and fauna
				*P37, 4.3. The landscaping plans, apart from paths being too wide and numerous, are fine except on th
				should be left as it is. Public orchards are a lovely idea but would be better planted in deprived areas as
				*p38, 4.4. Recreational play for children is better served by natural greenspace than man made structu
				friendships and co-operation, conversation and creativity. Today's children have far too much organized
				they need natural green spaces in which to develop physical skills and learn their body's limits.
				*p39, a 4.5 metre path through Mandale meadow and the beck valley is far too wide and destructive. 2.
				numerous and too wide, they need reducing in size and number and kept to the new development with
				cycle path on the existing open public space. I'm not sure why 'potential entry points' are shown on the
				already have access to the existing open public space. *p40, 4.6 as above, reduce the width and number of paths and only one, narrow, dedicated cycle path t
				space. Informal paths should not be gravelled or their edges close mown as that causes the loss of infor
				nature. 'Desire line' paths do not need to be mown, they occur naturally through the footfall of wildlife
				*p41. DO NOT dump excavation spoil on Mandale meadow, calling the spoil 'landforms' does not detrain
				a meadow and killing off a large area of meadow. Use your building spoil where you remove it, i.e. on the
				want your rubbish dumping on them and scarring the landscape. NO ROAD through MANDALE.
				*p42, 4.8 please keep LAPs and LEAPs in the new housing development and not on the existing semi wild
				opportunity to play and stay healthy in the existing green space, local children play all sorts of imaginati
				natural green space. Man made paly areas tend to get trashed by teenagers.

Climate Emergency and the rapid decline of has signed up to becoming carbon neutral. some 'wild' areas in order to do that. The ther tells us we have already destroyed far mple and put nature before profit.

I strongly disagree with this statement. The atural landscape already on the Bluebell

local residents love as it is. If people can't

ith endless paths. These plans for multiple ense of quiet or solitude or a oneness with the best kind of paths for solitude and

le SuDs floods in winter and dries up in ted mud puddles which soon turn to hard, nnecessary death of wildlife.

ch wider than they are on the plan to allow

rgreens included in the planting for the it attracts a moth whose only habitat is

please do not apply this to the existing open nan's interference! The large meadow on for the small mammals, birds, damsels and

dale meadows, it will despoil the v development. Instead of relying on Tees a best.

ne existing open public green space which s a source of free fuit.

ures as it develops the imagination, peer ed activity in terms of electronic gadgets,

2.5m and 3.5m paths are ridiculouslyh the exception of one narrow, dedicatede map as places like Mosswood Crescent

through the existing open public green rmality and the feeling of being close to and humans.

act from the fact you are dumping waste on the new housing estate. Residents do not

ld, public open green space. There is ample ive games and stay fit and healthy on our

Name	Organisation (where applicable)	Agent	Organisation	Please provide any comments you may have on Chapter 4.0 Land Principle
				*p43, 4.9 the first LAP pictured on this page is too small for a play area, it needs to be at least 5x as large example of how to use excavated spoil on the new estate, and with encouragement, young children can be of a story such as The Billy Goats Gruff as well as being fun for slightly older children. The LEAP shown in mounds could be higher for sledging down in the winter for example. again, keep LAPS, LEAPs and NEAPs *p44, 4.12. Public art and signage is not needed on the existing open public greenspace although some m path would be a good idea as the old signage is worn out and fails to show much of the wildlife we have i aware that we have water voles in and around the beck as the signage says so. Art doesn't lend itself to r made structure.
				*p45, Hedgerows are welcome habitats and provide both shelter and food for wildlife, the denser planter and safety for wildlife. 4.13 please leave the existing open public green space exactly as it is other than so which should stay in place to prevent entrance to Travellers and off road drug runners bikes. *p46, 4.14. The problem with the 'vision' of the country park is that it is too manicured and formal, which their intention. Leave Mandale and the BB Valley as they are - richly biodiverse, semi wild natural green so country park all we see is another town park such as Albert park, too manicured, too manmade to be a ba *p47, 4.15, retaining the existing open public green space as it is, is much more important to re *p48, 4.16. Leaving the existing open public green space as it is with NO ROAD through Mandale, just a lo manicured 'country park' will flow into the semi wild existing area and make a pleasing change to the hea *p50, 4.17, there is no need for 'an indicative gateway' at the northeren end, i.e. Mandale meadow as it i build the road through the meadow and save a lot of money. Residents don't need or want an increase in The combination of road, 4.5m path and all the planting and dumping of construction spoil on Mandale is mounds' created from excavated spoil will not grow healthy trees and shrubs. Central reservations will not Western Extension. No road through Mandale, just a loop road through the new development. *p51,it isn't clear where the SuDs etc in the map on p51 are going to be, hopefully not on Mandale mead Mandale meadow are vital for wildlife. Councillors may just see long grass on a map, it isn't what residen *p52, the 4.5 m multi use path is far too wide for a rural country park look.
Malcolm Chilvers				Like many people I have neither the time nor inclination to be able to read and absorb the information co yourselves who are being paid to do it.
Malcolm Watson				It is interesting that under the heading "Country Park Essential Criteria Design Check" in Section 4.14 ther which it seems to me are the key i.e. the ability to draw "a clear boundary - marked on a map" and "no m Intentional omissions like that seriously reduce the credibility of the document please also see comments in attached file

ge. The NEAP shown at Houston is a good n use such equipment as an acted retelling in Rome is not adventurous enough. The APs on the new estate.

e more informative signs next to the gravel e in the area. Interestingly, MBC are fully o natural spaces as it is obviously a man

ted hedges are best to provide more shelter some hedging by the Mandale metal fence

ich is the opposite of what MBC claim is n spaces. Where the council see a beautiful beautiful rural retreat.

residents than green flag status.

loop road through the estate, means the eavily manufactured park.

t is well known and well used. Just don't in air and noise pollution.

e is not wanted. The 'naturalistic earth not be needed if there is no Stainton Way

adow. All the grasses and plants in ents and wildlife see.

contained in all these chapters unlike

ere is no mention of the two bullet points more than 5% of the area built on".

Name	Organisation (where applicable)	Agent	Organisation	Please provide any comments you may have on Chapter 4.0 Land Principle
Malcolm Watson				Is there a map showing the boundaries of the country park ? There must be, because it has to be "define whether it's open or fenced in" (ref Essential Criteria for a Country Park). It cannot be a map of the who paragraph 1.3.2 says that "the new Country Park will comprise over 53% of the total development area", of the total site is to be retained as green space" i.r. they are equating "green space" with "country park as a country park has to have "no more than 5% of the area built upon" (ref Appendix 2 - Accredited Country Separately, we have been told that "the Country Park would contain 100 acres of new green public space" (Andy Preston, 31st Jan). By drawing a polygon on the area using existing publicly-accessible land from Trimdon Avenue to Mandale Road, and up through Foxes Wood to acres. So does the "new" in "100 acres of new green public space" merely relate to re-designating the existing the existing the space of the space of the green public space of the green public space" merely relate to re-designating the existing publicly accessible land from Trimdon Avenue to Mandale Road, and up through Foxes Wood to acres. So does the "new" in "100 acres of new green public space" merely relate to re-designating the existing publicly accessible land from Trimdon Avenue to Mandale Road, and up through Foxes Wood to acres. So does the "new" in "100 acres of new green public space" merely relate to re-designating the existing publicly relate to re-designating the existing publicly relate to re-designating the existing public space of the "new" in "100 acres of new green public space" merely relate to re-designating the existing public space of the "new" in "100 acres of new green public space" merely relate to re-designating the existing public space of the "new" in "100 acres of new green public space" merely relate to re-designating the existing public space of the s
Martin Allen				Section 4.2 SuDs. Excellent to see this included as an integral part of the development, however I've yet to see a best practimportant that we keep trying. The SuDs in the adjacent Kingsbrook Wood Estate was so poorly designed the level of silt entering the beck was so grim: Because it was so poorly engineered the problem was material straw which says a lot for the ability of the designers/engineers or perhaps the landscapers misundersto
				Also, the upright metal bits are truly awful – it really should be possible to design SuDs without somethin My concern here in the Stainsby Country Park is that even if the overall design is clear and exciting, the or crap and no I don't know how to stop them and evidently neither do the council judging by the above phalso add in the photo above the landforming looks really municipal and artificial; if the aim is for a Count preventing the developer from doing what Kingsbrook Wood Estate have done. On terminology, a stream is continuously flowing and in gardens a rill is usually formal and stone or cond Country Park design is a ditch that will fill and only flow when rain falls on the proposed new housing are having areas of the ditch to fill with water was a system we have used at Wynyard Woodland Park simple intervals and I have found it slows the flow well. Where the SuDs is eventually discharged into the becks I would have liked to see a more diffuse flow – p of the wet flushes we get on the beck valleys (I think mentioned in the Maltby Beck LWS), planted with s marigolds/watermint/iris/meadowsweet rather than the direct entry via a piece of concrete surround the
				<ul> <li>(See photos)</li> <li>Or even use a landscaping method that mimics a rural drainage entry into the beck (like the way a farme – anything would be better than the concrete at Kingsbrook Wood Estate (above) which just urbanises &amp; attempting.</li> <li>I was puzzled by the phrase "SuDS help to deal with surface water on site, prior to discharge into the locate or prevent flooding and helping to improve water quality." which reads that the beck is a sewer system to meant.</li> <li>It is possible that in the past there was a large pond (medieval fishpond? Image from LIDAR on the Natio in size and in a similar spot to the proposed large SuDs pond to the far north of the site. The Norfolk Pon https://ghostponds.wordpress.com/ have had very good results simply digging out ghost ponds and lettic seed bank and that might be an option in this case.</li> </ul>

ned by a clear boundary – marked on a map, hole development because, although ", 3.0 says "An equivalent area to over 53% rk". These two statements are incompatible country Park Criteria ).

g Google Earth I can see that the area of the towards Brookfield is very close to 100 existing public area as "Country Park" ?

actice example of SuDs in M'bro but ed that I had to complain twice about it as nade substantially better using bales of tood the instructions.

ing as intrusive into the visual landscape. developers will still manage to make it look bhoto, but I'm flagging the issue up. I would ntry Park then you need to find a way of

ncrete lined; what is proposed in the rea. Call a ditch a ditch and build it like one; ply by half blocking existing ditches at

perhaps through a marsh, or in the manner a say marsh

that I imagine is likely to be undertaken.

ner would put a ditch to drain into the beck) & cheapens the Country Vision you are

bcal sewer system of Blue Bell Beck, helping In to me but perhaps something else is

ional Library of Scotland maps) comparable ond Project

tting them revegetate from seeds in the soil

Name	Organisation (where applicable)	Agent	Organisation	Please provide any comments you may have on Chapter 4.0 Land Principle
				Some of the ponds are shown in the imagery of the Masterplan as full and with dipping stations. I didn't s those ponds are (maps I can find suggests clay which is good) but do note that the two ponds previously
				<ul> <li>full with water and frequently dry in the summer.</li> <li>And I think that one of the fields previously had an area dug for sand which has since been refilled and I that circle below but can't find my ref. for it.</li> </ul>
				If you want to see some biodiversity SuDs ponds adjacent to water-vole habitat, albeit for beck overflow drainage, then we created some in 2018 at Six Fields in Hartburn which is open access.
				Do also bear in mind that any pond that has public access will be virtually useless for pondlife because possimin them & they always dounless they are out of sight or inaccessible via a ditch or too far from the
				4.3 Habitats and Biodiversity
				There is far too much tree and hedge planting adjacent to the becks – I cannot see any habitat benefit to
				as tree planting is publicly popular and the mayor has targets in terms of tree-planting numbers he wants At the north east of the site on Bluebell Beck it impinges on the important habitat for water-voles of which
				stronghold in the Tees Valley. Some works were carried out in the area for benefit of water-voles in 2013
				do/past-projects/living-waterways/1961-2/ (scroll down) and you might want to think of a way to adjust
				that occurred in 2013.
				To the north it is wrong to plant trees/shrubs on the Bluebell Beck Meadows, part of the Bluebell Beck co
				been some sort of error or mis-understanding for such a poor design decision given the quality of the res
				Bluebell Beck Meadows are the only piece of National Priority Habitat Lowland Meadow that has been su
				of the letter I wrote to the council in 2012 regarding this are given at the end of this document) and given
				6000 ha of this habitat in England (compared to over 200,000 ha of ancient woodland) then every effort it however small it might be currently. Additional tree planting around any of the meadows will shade an
				Utterly bewildered how this part of the plan could have passed through Middlesbrough's planning depar
				anyone questioning it, but I know planting trees on species-rich grassland is still occasionally occurring na
				social media, particularly that Forestry England and the Woodland Trust in one case should have known
				against 1.4 Planning Policy Context and Existing Site part k "enhances the Local Wildlife Site in the north
				both the grassland habitat and the habitat for the water-vole so you will have to comprehensively rethin
				The MAGIC site is unfortunately out of date in some respects, grassland being one, and the Tees Valley L
				Natural England to explain this. I have recently written to Defra regarding the Lowland Meadow layer in
				https://theintermingledpot.wordpress.com/2021/02/16/losing-lowland-meadows/
				The design as suggested in the Masterplan gives no access to many grassland areas for machinery to mai
				here. In addition, the blocking of sight lines with hedgerow/young trees and the enclosed small glades w unsafe walking through the area – especially given the speed at which an attacker could leave the area v
				problems with evening activities at the existing car park.
				I would not recommend any tree planting on any of the land owned by Middlesbrough Council other tha
				avenue to line the access road. There is no habitat gain from it, only detriment to existing more importar
				proposed would make it almost impossible to maintain the lowland meadow habitat successfully due to
				would feel unsafe due to poor visibility from paths.
				Alder carr is a continuously damp or wet habitat and would require lowering of the soil levels so either B
				floodplain or to be planted at least somewhere that acted as a filter of the SuDs. We are possibly more o
				much crack willow on the becks, but perhaps with a leaky dam across the beck so it floods the lower level
				wet woodland in the Tees Valley is a good thing but I just can't see how the woodland type mentioned fi
				The issue of safety applies to the planting on the private land part of the masterplan too, especially along
				would be to provide a park-like setting with semi-mature standard trees placed around an open landscap closely mown or left longer to flower as desired. In Middlesbrough residents tend to dislike shrubs (think

see any notes about the soil type where y dug near to the Bluebell Beck are rarely

I think is shown on your aerial photos as a

w flood alleviation rather than sub-urban

ponds become turbid with silt when dogs he path.

to it and do wonder whether it is included hts to meet.

hich Middlesbrough beck valleys are a 13 https://www.teeswildlife.org/what-west your plan so it complements the works

complex LWS, and I think there must have est of the plan.

surveyed as MG5 in Middlesbrough (details en Natural England estimate there is only t should be made to conserve it and extend and diminish what exists there currently. artment and the design agency without nationally as it has been highlighted on n better. Anyway, the proposed plan goes h of the site..." by demonstrably damaging ink that part.

Local Nature Partnership has written to the Tees Valley & blogged here

aintain (cut and remove hay) the meadows will make women and older people feel via the access road and the current

an the occasional specimen tree or an ant habitat and priority species. The plan as o insufficient access and the whole area

Bluebell Beck flows across a wider of willow carr area with there being so vels when rainfall is high. Any increase in fitted into the landscape proposed. ngside the beck. My personal preference ape of species-rich grassland which can be hking they collect the litter or attract rats)

Name	Organisation (where applicable)	Agent	Organisation	Please provide any comments you may have on Chapter 4.0 Land Principle
				and where trees are planted prefer them open underneath/visible through the clumps, as at Fairy Dell P mown grass, new open woodland and play equipment at Fairy Dell) or more as dotted trees on a grasslar
				I personally would prefer some broom or gorse bushes dotted about amongst the species-rich grassland know my previous comment was against shrubs) that grew in the area as noted in the Lordship Map field. Whin (whin being another name for gorse) but I appreciate that they are both easily flammable shrubs a however be an important habitat to add to the site in small clusters set within the open areas of species. The amount of species-rich grassland to be created is to be greatly applauded and far more unusual and mentioned – I can't think I have seen another design where that vegetation is proposed across a site in s the similarly comprehensive SuDs it ought to be a seen as pioneering and inspirational for new developm developments. Obviously, I would prefer the seed for it to be from local sources (within the Tees Valley) (and the Tees Valley's) existing native grasslands (from which the seed is taken as green hay) and promo best practice in conservation. I would prefer the plan to mention that the species-rich grassland must be chance of successful wildflower growth, keeps the vegetation slow growing, and importantly (I think) the be written into the plan that developers must consult/work with the Local Nature Partnership? A good example of this type of open species-rich grassland with patches of scattered scrub (hawthorn ar in Stockton Where currently it is cut every five years but I hope to get it cut (at least in part) most years s grassland in Stockton Council's public areas to give biodiversity gains and associated cost savings.
				And for mown road verges a good example at the Hemlington roundabout.
				The woodland planting along the boundary with the A19 is all very sensible and practical – could even be that is possible to make a change from always having grassland at the edge of the road.
				<ul> <li>4.5 paths – there do seem to be a lot of paths shown and I wonder where there is quiet space for the will access every pond or every stretch of beck.</li> <li>4.7 Informal Amenity - I don't think wildlife hides are a good idea – perhaps use the idea of a wildlife screwhich can be seen by the lake in Fairy Dell (sorry I don't have a photo).</li> <li>I liked the rationale of landforms combining sound pollution dispersement with a bike track – we used to Marton West Beck in the 70's. I didn't understand the landform placement elsewhere around the site up be any blank space in the design – they can be difficult to manage when covered in grassland so you real or biodiversity benefit.</li> <li>Bins need to be placed where there is quick access for emptying otherwise it adds to running costs – pre take their rubbish home – given most people will live in the adjacent housing this is not a big ask.</li> <li>See comment in the SuDs section on issues of full ponds and positioning of dipping platforms.</li> </ul>
				<ul> <li>4.12 Signage etc. – from that map there is so much dotted around that it doesn't feel like countryside – it personally like and it may be better to design a phone app that tells you things as you walk around the sit walk, etc. such that there ae fewer physical objects where future maintenance/repairs/dealing with vance will mainly live locally they won't want to read the same sign post every time they go for a walk nor will the comment on well-lit routes is important point and brings up the issue of light pollution that the new minimise the effect of light pollution on moths bats etc should be designed into the scheme.</li> <li>In 4.15 Green Flag there is a mention of ancient trees. Whilst not yet of ancient status there are some lat Saphwood Beck which I measured twenty odd years ago but unfortunately have been unable to find the flagging it up here so that someone is aware &amp; also if there is more public access in the area then the effect of someone's health and safety agenda.</li> </ul>

Park (photo below showing meadow, and landscape as at Albert Park.

d as a reference to the historic shrubs (yes I Id names Broom, Broom Hill and Acklam and so may not be desirable. They would es-rich grassland.

d important than the tree planting such an integral manner. Combined with ments and retrofitting public space in old as this helps manage Middlesbrough's otes a local floral identity as well as being the created on subsoil as this gives the best me management costs low. Perhaps it could

and dog-rose) can be seen a Green Vale LNR so we can use the seed for making new

be brought adjacent to the road edge where

vildlife – perhaps people don't need to

reen (as opposed to an enclosed hide)

to have something similar for bikes by unless the designer felt there ought not to ally need to be sure they will have a social

eferably don't have bins and ask people to

is that the intention? It's not something I site – i.e. wildflower walk, tree walk, history ndalism has to be thought of and as people I they need a map.

w development will cause – ways to

arge (for Middlesbrough) Ash trees along e records or go out and re-measure. I'm ffect of any ash dieback should be on

Name	Organisation (where applicable)	Agent	Organisation	Please provide any comments you may have on Chapter 4.0 Land Principle
	(where applicable)			Given the council is offering to take over the management there absolutely should be an underlying designation maintenance costs and maximise biodiversity benefits of any public spaces. Especially so given the legacy the past for Middlesbrough and the lack of money we have as an area generally. Generally some of the d fussy/urban side for a rural park and may be expensive to maintain. The expense of maintenance is so im
Matthew Shippey				Don't want this. I walk in mandale meadow. Middlesbrough is lacking in green space and you want to but housing. Middlesbrough Council you are a disgrace.
Michael Miller	Natural England			please see general comments under Chapter 8 comments.
Michael Starford				Concern that the country park landscape should appear natural and established rather than contrived for
Michelle Hedger				No road through Mandale Meadow. Use the loop road option. If a road needs to be there make it a narro play near the huge 30mph road planned. They can play now in the meadow. They will be hit by a car in th Please don't put all the footpaths in. We like to follow the natural winding dirt tracks. There is only lip ser artificial paths. It's beautiful, muddy and filled with nature.

esign rationale throughout to minimise acy costs of poor landscape design choices in a design ideas shown I felt were on the important.

ouild a road through to facilitate new

for first appearance.

rower road of 20mph. My children cannot this 'country park'.

service paid to these. We don't want

Name	Organisation (where applicable)	Agent	Organisation	Please provide any comments you may have on Chapter 4.0 Land Principle
Mike Conyard				Do not build on this land. This is much needed green space. There are no parks in this area and nowhere people to live their lives. I find it disgusting that you propose to build on this beautiful piece of land. Also These house will be worth literally nothing The land is also a buffer zone from the A19 to the residents
Miller Homes and Avant Homes	Miller Homes and Avant Homes	Mr Neil Morton	Savills	4.1 Landscape Strategy & Masterplan – the masterplan notes that public consultation has shown concerr open countryside, however it should be acknowledged that the site is now allocated for development an development. As the masterplan goes onto acknowledge, the majority of the site is private agricultural la low levels of biodiversity.
				As a general comment, we note that many of the green fingers shown by the masterplan between and are the proposed secondary road network meaning that residents would need to cross roads to access many consideration should be given to whether this represents the most appropriate arrangement in terms of all of the Green Zones.
				The masterplan then moves on to set out more detailed expectations in terms of landscaping provision we where we are concerned that the masterplan becomes overly detailed and prescriptive, and goes beyond example, the 4.16 Summary of Landscape
				Strategy plan at p.48 illustrates the significant level of detail set by the masterplan which in our view goe Furthermore, we consider that the masterplan seeks to introduce some elements which exceed what is re whilst our clients are fully committed to delivering a well-designed community at the site and the ambiti- acknowledged, it is not the role of the masterplan to set the site requirements bar at a level which is not Sports Provision sets out the proposed approach towards provision across the allocated site. The plan at onerous approach to provision with the plan showing 1 NEAP, 3 LEAPs and 20 LAPs as well as MUGA and set out detail on the characteristics of the play provision. Clearly the detail of these matters will need to planning application stage.
				412 Signage, Wayfinding and Public Arts and 4.13 – Boundary Conditions to the Country Park – our gener detail prescribed by the masterplan goes too far.
				4.14 Country Park and 4.15 Achieving Green Flag Status for Stainsby – we acknowledge the Council's and country park and our clients are committed to delivering a high quality, well designed community and do in achieving this. However, care must be taken that this ambition does not translate into the masterplan are not justified in planning terms.
Mrs D M Hornby				Wildlife It is known that deer, fox and other mammals, bats, owls, tree sparrows and many others, many insects, meadows and woodlands, several of which are on red and orange endangered species lists. We do not had disruption, starvation and extinction.
Nichola Davey				This housing allocation is not necessary and should stop. Any 'country park elements' should remain within the site already under construction and NOT damage t Meadow or the connecting green spaces by the addition of landscaping features, footpaths, cycle paths,

re for people to walk, kids to play and so, who wants to live right next to the A19? ts of Heythrop Drive and beyond.

ern over the loss public open space and the and located within the limits to I land with no public access and relatively

around Residential Zones are flanked by ny of the green spaces. Further of the accessibility, usability and safety for

within the allocated site. It is at this point and its remit as design guidance. For

oes beyond the remit of design guidance. s required by the development plan. Again, ition of the masterplan in this regard is ot justified. For example, 4.8 Play and at p.42 appears to suggest an overly nd playing pitches/pavilion. P.43 goes onto to be examined and determined at the

neral comment applies that the level of

mbition to achieve Green Flag status for the doing all that they can to assist the Council an setting requirements on the site which

s, plants can be found on and in the present have the right to condemn them to

e the area on Mandale Meadow, Newfield s, play equipment or 'desire lines'.

Name	Organisation (where applicable)	Agent	Organisation	Please provide any comments you may have on Chapter 4.0 Land Principle
Nicola Smith				We DO NOT WANT IT!!!! WHY can't you build on areas where you have flatted hundreds of houses but not rebuilt? Keith Road or I green space we have in Acklam and hundereds of residents rely on this being walking distance. Pre covid and levick Cresent is bad enough at peak times without further traffic. You have Acklam Grange Secondar meadow with 1200+ students that also use these roads. This is already a very busy junction without diver and children's mental health?? Has the past year taught you nothing?? I think having a open greenspace exercise and get much needed fresh air and been an absolute saviour to hundereds of local residents. Th money. Looking at the plans there will be very little green left and it will be surrounding a road and housi have now. This is NOT ACCEPTABLE FROM ANYONE I KNOW WHO LIVES IN ACKLAM
Nicolas Mitchell				This where I think extreme care is required with the landscape and the term "country park". It doesn't ne cycle paths or it will look like another new town with some green lawns. More tree planting will help, esp road.
Peter Davey				This housing allocation is not necessary and should stop. Any 'country park elements' should remain within the site already under construction and NOT damage to Meadow or the connecting green spaces by the addition of landscaping features, footpaths, cycle paths, p

or Marton Burn Road??? This is the only id the traffic on mandale Road, Acklam Rd dary school round the corner from the verting more traffic to it. What about adults ce with all the wildlife and plenty of room to This project has not considered anything but using estate. Absolutely nothing like we

need too many concrete walkways and specially for trees lost by the proposed

e the area on Mandale Meadow, Newfield s, play equipment or 'desire lines'.

Name	Organisation (where applicable)	Agent	Organisation	Please provide any comments you may have on Chapter 4.0 Land Principle
Poppy Bowyer				How do you plan to create a native woodland? They can take around 80 years to establish from young sta
				Is there someone with the qualifications to ensure the right species, size and age are selected, planted pr
				Who is designing and managing the execution of the planting scheme to ensure instant impact and longe
				What plants will be incorporated the various habitats to ensure optimum meadowland/wetland creation
				Is there someone to ensure that these habitats are created to the standard promised?
				How often will, the crucial habits, the glades and meadows be mown?
				Will there be any planting within the waterways?
				What species will be used for the hedgerows?
				Is there a plan for management of the orchards?
				Will the local community receive training in fruit tree pruning to be able to get the most from their orcha
				Construction spoil is notorious for looking awful is there a plan to tidy it up with biodegradable mulch ma
				Is there any danger to foundations or from erosion with construction spoil? Is it something future buyers
				An 'unobtrusive road' is very hard to achieve in a built up area. Roads and high footfall in general tend to improving or sustaining wildlife and habitat. Is this something that has been thought about long term?
				Will management of the estate be an additional cost to buyers?
				This design idea seems very innovative. What makes you think it will work here?
Rob Atkin				No road through Mandale.
Ronald Dennison				Looking 20 or 30 years ahead, a 140 hectare Country Park appears to be a very exciting and very much ne Middlesbrough has increased, it has become apparent that the existing open spaces with public access an collectively.

### standards.

# properly and are fit for purpose?

ngevity?

on?

chard?

matting or sprayed seeds?

ers may have to consider?

to have an extremely negative effect on

n needed venture. As the population of South s are too small - both individually and

Name	Organisation (where applicable)	Agent	Organisation	Please provide any comments you may have on Chapter 4.0 Land Principle
Simon Grundy	Stockton on Tees Borough Council			Additional clarity could be provided on potential public rights of way improvements linking into this strate document identifies a linkage into the site via a footbridge over the A19, which links to Allensway / Thorn provides an opportunity to enhance sustainable transport opportunities for residents in the estate. In the opinion of officers of this Council, this footpath should be safeguarded and could potentially be up available. However, it is unclear whether the updated masterplan (p.13) will safeguard the route, and wh have been integrated into the framework or the associated infrastructure delivery plan. Clarification on the understand any potential implications for the public rights of way network in Stockton on Tees Borough.
Sofia Torre				4.1 great idea, but don't build houses or a spine road do it for the surrounding community
Sonia Bowler				Page 34 That green area is not large enough nor far enough from the A19 or A1130 to allow for quiet areas and so The landscape buffering between the proposed exit road onto A1130 and the existing housing looks insuf Heythrop Drive before the exit onto A1130. It looks like they have the entrance to a cycle path at the both No road through Mandale Meadow!
Stephanie Atkin				Do what you will with the private land but leave Mandale Meadow as it is. No road through public green vision of people from the past who knew the importance of this place - it has only grown not waned over Mature makes it's own paths - no need for a tarmac network carving up the greenspace. We already hav way. A wild greenspace requires a different set of principles altogether.
Stephen Connors				Thoughts previously mentioned

rategic area. Section 4 (p.39) of the ornaby Town Centre and beyond. The link

upgraded in the future, should funds be whether opportunities to enhance the route n this matter would assist this Council to h.

solitude!

sufficient particularly for the final houses on pottom of their back garden!

enspace. Respect the covenant and the ver time.

nave parkland that can be accessed in this

Name	Organisation (where applicable)	Agent	Organisation	Please provide any comments you may have on Chapter 4.0 Land Principle
Steve Gorman				I would like to ask with regards to landscaping within the area, are any plans going to be made to the exect any improvements in this area as part of the plan? The woods is a lovely area to use ,but it is not lack of proper pathways within the area. The green space field before this that backs onto the gardens fi improvements as well! The area has poor drainage and is hard to use in the wet winter months, this cou that falls to the beck. Is there any planned improvement to this area to be made as well? Finally I want to raise a concern about the trees planned, Looking at the master plan its saying 18,000 to paper sounds amazing . I do want to stress though that the first part of the new houses off Low lane hav assurances will the council give that this will happen? Personally I think adding to the existing Foxes wood and area would be ideal. with a proper pathway system sympathetically made within the area wood and make the overall plan even better.
Steven Brown				<ul> <li>4.0 LANDSCAPE</li> <li>4.3 Habitats &amp; Biodiversity</li> <li>The adjacent diagram illustrates the potential extends of Habitats and Biodiversity created throughout the site through different methodologies.</li> <li>South of the site</li> </ul>
				Again the diagram used indicates private land in the Species rich grassland created in glades & swathes 4.0 LANDSCAPE 4.13 Boundary Conditions to the Country park The purpose of the boundary is to make the public open space safe for children and animals and create a barrier to urban areas and roads. Strong boundary treatment helps to define the public open space and create a sense of arrival into the country park. A range of boundaries can be used depending on whether screening or surveillance is required and whether a formal and urban character is required or a less formal and rural character is appropriate
				<ul> <li>What about existing housing and the boundary fence ?</li> <li>Local land seller looks like hes obtained a green space around his property looks like</li> <li>I have ended up with a five foot wooden fence</li> <li>Told Green space on original plans was just an artist impression</li> <li>4.0 LANDSCAPE</li> <li>4.16 Summary of Landscape Strategy</li> </ul>

existing Foxes Woods tree areas? Can we ot an all year round place to visit, due to the s from Hesleden avenue is also in need of ould easily be rectified with better drainage

to 25,000 trees to be planted ,which on ave not got a tree between them. What oods and extending it with a bigger yould add fantastic value to this historic area

Name	Organisation (where applicable)	Agent	Organisation	Please provide any comments you may have on Chapter 4.0 Land Principle
Steven Henderson				As well as native trees it would be good to ensure a proportion providing edible fruit, such as walnut, cob
stewart jones				Super, although I would prefer it to be maintained as a Nature reserve, ponds essential and a mix of everg
The Countryside Charity North Yorkshire CPRENY	CPRENY			Paying specific attention to the design principles set out in the Masterplan document, CPRENY, welcomes of biodiversity and provision of pedestrian and cycle routes across the whole site. The document propose as green space which is encouraged. The inclusion of a specific landscape strategy as central to the maste provision of a country park and facilities, green connectivity and green fingers across the site, the creation routes, public art within the development, trim trails and dog walking areas, formal sport pitches and plan commercial and community hub, food growing areas including public orchards and quiet areas for solitud be welcomed and encouraged. The summary of landscape strategy plan (pg 48) shows proposed location however, CPRENY are aware that this is not a planning application and has not been put forward by devel concerned that much of this could be considered aspirational and unviable. It is hoped that MC would see delivered in actuality across the whole site which is not entirely within Council control through the use of

#### cob nut apple, cherry pear etc.

### rgreens for wildlife in the winter

mes the Council's attention to the inclusion osed that 53% of the total site be retained asterplan is considered good planning. The tion of SuDs, recreational and circular play areas, new woodland habitat, a green tude and wildlife-watching are all assets to ions for all potential facilities and 'areas', evelopers as a specific proposal so are seek to ensure that these concepts are e of legal agreements etc.

Name	Organisation (where applicable)	Agent	Organisation	Please provide any comments you may have on Chapter 4.0 Land Principle
Thomas Maunder				*p34, 4.1. The landscape is far more important than the built environment in this proposal. We have Clir wildlife to be concerned about. All building construction pumps carbon into the atmosphere and MBC has More than 53% of the land needs to be green and allow nature to grow and flourish and wildlife needs s recent sad sight of a baby deer running frantically around the streets of Thornaby
				searching for it's mother tells us we have already destroyed far too much of the natural environment with needs to set an example and put nature before profit.
				'Ensuring the Country Park permeates the development in terms of its character throughout the site'. Is existing public open space can be left as it is and the new development can blend seamlessly into the national beck valley and mandale.
				There is no need for play parks or other man made structures on the existing open public space which lo find their own routes across the existing open public space perhaps
				a country park setting is not right for them. There is no sense of adventure or exploration in an area with paths cause destruction and carbon release. Most, if not all, of the paths are too wide to allow for a sen nature. Very narrow natural paths caused by people exploring, such as 'the fairy path' on Mandale, are to quiet. A multitude of man made paths is very constricting and unnatural.
				*p35, 4.2. SuDs need to be more carefully thought out than they have been on Mandale as the Mandale warmer weather, leaving wildlife such as tadpoles and invertabrates in the flooded areas to die in isolat dry clay. The Mandale SuDs should be enlarged and made deeper in the central area to prevent the unn
				*p36,4. 'facilitating the movement of wildlife throughout the site' The green corridors need to be much wildlife movement throughout the site.
				'The woodland type' only native deciduous trees are mentioned but there needs to be some native ever easement of traffic noise pollution such as English yew, holly etc. Hornbeam should also be planted as it hornbeam.
				' In other places new hedgerows will be planted to break the monotony of the long sewer easements' pl public greenspaces, we love our well established and natural meadows which have occurred without ma Mandale is much loved and attracts a vast range of insects which are vital pollinators and provide food f dragonflies. You can't improve a natural landscape.
				'with naturalistic earth mounding using the construction spoil'. DO NOT put construction spoil on Manda environment. Dumping it on Mandale will destroy the existing flora and fauna there. Use it on your new Valley for ideas you should consult with Greenstuff admin as they know the land and it's flora and fauna
				*P37, 4.3. The landscaping plans, apart from paths being too wide and numerous, are fine except on the should be left as it is. Public orchards are a lovely idea but would be better planted in deprived areas as
				*p38, 4.4. Recreational play for children is better served by natural greenspace than man made structur friendships and co-operation, conversation and creativity. Today's children have far too much organized they need natural green spaces in which to develop physical skills and learn their body's limits.
				*p39, a 4.5 metre path through Mandale meadow and the beck valley is far too wide and destructive. 2.

imate Emergency and the rapid decline of has signed up to becoming carbon neutral. some 'wild' areas in order to do that. The

ith endless house building. Middlesbrough

strongly disagree with this statement. The atural landscape already on the Bluebell

local residents love as it is. If people can't

th endless paths. These plans for multiple nse of quiet or solitude or a oneness with the best kind of paths for solitude and

e SuDs floods in winter and dries up in ted mud puddles which soon turn to hard, necessary death of wildlife.

wider than they are on the plan to allow

ergreens included in the planting for the it attracts a moth whose only habitat is

blease do not apply this to the existing open nan's interference! The large meadow on for the small mammals, birds, damsels and

dale meadows, it will despoil the w development. Instead of relying on Tees a best.

ne existing open public green space which s a source of free fuit.

rres as it develops the imagination, peer d activity in terms of electronic gadgets,

2.5m and 3.5m paths are ridiculously

Name	Organisation (where applicable)	Agent	Organisation	Please provide any comments you may have on Chapter 4.0 Land Principle
				numerous and too wide, they need reducing in size and number and kept to the new development with the exception of one narrow, dedicated cycle path on the existing open public space. I'm not sure why 'potential entry points' are shown on the map as places like Mosswood Crescent already have access to the existing open public space.
				*p40, 4.6 as above, reduce the width and number of paths and only one, narrow, dedicated cycle path through the existing open public green space. Informal paths should not be gravelled or their edges close mown as that causes the loss of informality and the feeling of being close to nature. 'Desire line' paths do not need to be mown, they occur naturally through the footfall of wildlife and humans.
				*p41. DO NOT dump excavation spoil on Mandale meadow, calling the spoil 'landforms' does not detract from the fact you are dumping waste on a meadow and killing off a large area of meadow. Use your building spoil where you remove it, i.e. on the new housing estate. Residents do not want your rubbish dumping on them and scarring the landscape. NO ROAD through MANDALE.
				*p42, 4.8 please keep LAPs and LEAPs in the new housing development and not on the existing semi wild, public open green space. There is ample opportunity to play and stay healthy in the existing green space, local children play all sorts of imaginative games and stay fit and healthy on our natural green space. Man made paly areas tend to get trashed by teenagers.
				*p43, 4.9 the first LAP pictured on this page is too small for a play area, it needs to be at least 5x as large. The NEAP shown at Houston is a good example of how to use excavated spoil on the new estate, and with encouragement, young children can use such equipment as an acted retelling of a story such as The Billy
				Goats Gruff as well as being fun for slightly older children. The LEAP shown in Rome is not adventurous enough. The mounds could be higher for sledging down in the winter for example. again, keep LAPS, LEAPs and NEAPs on the new estate.
				*p44, 4.12. Public art and signage is not needed on the existing open public greenspace although some more informative signs next to the gravel path would be a good idea as the old signage is worn out and fails to show much of the wildlife we have in the area. Interestingly, MBC are fully aware that we have water voles in and around the beck as the signage says so. Art doesn't lend itself to natural spaces as it is obviously a man made structure.
				*p45, Hedgerows are welcome habitats and provide both shelter and food for wildlife, the denser planted hedges are best to provide more shelter and safety for wildlife. 4.13 please leave the existing open public green space exactly as it is other than some hedging by the Mandale metal fence which should stay in place to prevent entrance to Travellers and off road drug runners bikes.
				*p46, 4.14. The problem with the 'vision' of the country park is that it is too manicured and formal, which is the opposite of what MBC claim is their intention. Leave Mandale and the BB Valley as they are - richly biodiverse, semi wild natural green spaces. Where the council see a beautiful country park all we see is another town park such as Albert park, too manicured, too manmade to be a beautiful rural retreat.
				*p47, 4.15, retaining the existing open public semi wild green space as it is, is much more important to residents than green flag status.
				*p48, 4.16. Leaving the existing open public green space as it is with NO ROAD through Mandale, just a loop road through the estate, means the manicured 'country park' will flow into the semi wild existing area and make a pleasing change to the heavily manufactured park.
				*p50, 4.17, there is no need for 'an indicative gateway' at the northeren end, i.e. Mandale meadow as it is well known and well used. Just don't build the road through the meadow and save a lot of money. Residents don't need or want an increase in air and noise pollution.
				The combination of road, 4.5m path and all the planting and dumping of construction spoil on Mandale is not wanted. The 'naturalistic earth mounds' created from excavated spoil will not grow healthy trees and shrubs. Central reservations will not be needed if there is no Stainton Way Western Extension. No road through Mandale, just a loop road through the new development.

Name	Organisation	Agent	Organisation	Please provide any comments you may have on Chapter 4.0 Land Principle
	(where applicable)			
				*p51, it isn't clear where the SuDs etc in the map on p51 are going to be, hopefully not on Mandale mean
				meadow are vital for wildlife. Councillors may just see long grass on a map, it isn't what residents and wi
				*p52, the 4.5 m multi use path is far too wide for a rural country park look.
Trevor King				We can't control what happens on privately owned land but we want NO ROAD THROUGH MANDALE MEADOW/WOODS.
Val Young				No road through the meadow

eadow. All the grasses and plants in Mandale wildlife see.

Name	Organisation (where applicable)	Agent	Organisation	Please provide any comments you may have on Chapter 4.0 Land Principle
	Story Homes	Chris Smith	Lichfields	<ul> <li>Play Provision</li> <li>3.1 Page 42 sets out the proposed approach to play provision which has been influenced by the Fields in 'shows the proposed locations for the NEAP (Neighbourhood Play Area), LEAPs (Local Equipped Play Area)</li> <li>Whilst the importance of providing play areas and equipment is recognised, the plan suggests an onerous justified. It is logical to position a NEAP centrally within the site and close to the proposed community hul agree with this approach. However, the number and location of LEAPs and LAPs requires further attentio 3.3 For instance, the plan on page 42 shows a LEAP in the northern part of the site and it is evident that o number of properties will benefit from this. It is considered that the two LEAPs could be replaced with on development cells in the northern part of the site. Furthermore, this could also be located towards the ear Country Park.</li> <li>3.4 Similarly, there also appears to be considerable overlap in the LAP 'zones' which indicates that the am page 43 of the document, LAPs can be small areas of open space to allow play which are available within 3.5 The location of small areas of open space within the development cells is for the detailed design stage Masterplan.</li> <li>3.6 There is also a concern that the play provision has been shown without any consideration of viability. considered to be necessary it should be evidenced and supported by a viability assessment.</li> </ul>

n Trust approach. The plan on page 42 ea) and LAPs (Local Play Areas).

bus approach which does not appear to be nub/local centre and the Developer Group ion.

t only two development cells and a limited one LEAP and its 'zone' would still cover the eastern edge to allow access from the

amount is not justified. As explained on in a short walk from the doorstep. age and goes beyond the purpose of this

y. Should this level of provision be

## Question 6 – Please provide any comments you may have on Chapter 5.0 Central Hub Study

Name	Organisation (where applicable)	Agent	Organisation	Please provide any comments you may have on Chapter 5.0 Central Hub Study
Alexander Henegan				An "aspirational centre" is a curious term but perhaps it suggests a place where people want to live an amenities are essential to give the housing estate some identity as a place where life can be fulfilling.
Aiden Woodward				All of the pictures look good and it looks like a nice local area, though there is a risk of anti social behave people off using the area.
				Is there a possibility of having a smaller concrete sports area as well as the sports field e.g. with basket for use when the fields get muddy during the wetter times of year?
Aji Varghese		Aji Varghese		Good
Alan Liddle	Stainton and Thornton Parish Council	, , , , , , , , , , , , , , , , , , , ,		The central hub is important and a suitable meeting venue/community hall should be incorporated in t putting in Electric Charging Points as part of the development.
Andrea Spooner				The community centre on Trimdon avenue closed due to lack of use and youths hanging around causin problem. Sad, but unfortunately, a sign of the times. The existing area provides far more benefits to the centre would. Existing facilities such as the library in Acklam and other existing spaces such as empty sl to use if deemed necessary.
angela barber				AS a resident of this area, I fear my house value will lower so close to this new road. There will be No where to walk my dog There would be Little or no space for children to play safety in area An area to exercise my self and enjoy picnics with the family Local wild life will loose there home and endangered species plants and animals will loose there enviro Why should be suffer ill health because of further pollution We pay council tax for green space- will our council tax lower-expect not Increased noise during the day and night- lack of sleep and depression result All you want to do is provide new access road to the estate- why cannot they come around down down has happened. I feel the new road will increase traffic into Middlesbrough through our area. I do not want or need the road as I do not drive- I doubt it will be included on the bus route, so it does In fact everything about it is BAD
Angela O'Byrne				Hands off our meadow!
Barbara Keville				Central Hub
				Area for youths to congregate. Local shopsmore takeaways.
Barry Jobson	South Tees Green Party			However, we still oppose this development, and consider the Stainsby scheme to be unsustainable, wit residents to move around, as other than the primary school and shops, there are no employment oppo
Barry pinkney				Country park no
Bethany Thatcher				I understand the surrounding primary schools are already very high in numbers and it is therefore imper This, together with a shops parade, will be necessary to serve the local community.

and work. A school, shops and other

naviour if left unchecked which would put

etball hoops and smaller goals for 5 a side

n the development. It should also consider

sing trouble so we are just moving the the local community than a community v shops on Acklam road would be available

ronment

wnside and Acklam road instead as always

es me no good.

with it being too reliant on car usage for portunities for residents.

perative for a primary school to be built.

Name	comments you may have Organisation (where	Agent	Organisation	Please provide any comments you may have on Chapter 5.0 Central Hub Study
	applicable)		8	
Carol Newmarch				I object to the whole plan
Carolyn Dodds				I would like to see provision for a Community Centre with activities for both young and seniors alike. It might be advantageous to site CCTV around the hub and children 's Play areas. It is often found that education facilities are neglected in proposed housing developments. I am requesting the developers stick to the Plan and construct a school as this is a large housing development of 1670 homes making this a necessity. Added to the fact the houses proposed next to the Sporting Lodge will also need education facilities. The Acklam primary schools are full to capacity and I understand this can change but looking ahead it seems necessary.
Catherine Howell (Boyle)				5.2 Traffic on Acklam Road caused by access to secondary and primary schools is already excessive. An additional school is being built at Sandy Flatts. How will the development of another school help with these issues? How is the increased traffic to be accommodated? Is access via sustainable transport encouraged from the outset to embed it into the culture of the school?
Chris King				<ul> <li>'The hub is ideally located to serve all local residences providing education, retail, amenities and appropriate built infrastructure to the Country Park. A transport 'super-stop' will be strategically placed to promote high-quality sustainable travel featuring real time displays for transport links and cycle parking for door to door connections.'</li> <li>Yes, if we could encourage alternative modes of transport, but given the number of houses and the subsequent number of cars, I remain</li> </ul>
				uncertain as to how increasing traffic flow into congested existing routes can enhance things. Indeed the term 'super stop' is in danger of meaning something quite different for the many car owners likely to be stuck in queues whether on existing routes or indeed from within the proposed development.
Christine King				We can't control what happens on privately owned land but we want NO ROAD THROUGH MANDALE MEADOW/WOODS.
Claire Boyd				We can't control what happens on privately owned land but there should be NO ROAD THROUGH MANDALE MEADOW/WOODS.
CLAIRE KANE				The pictures are misleading it will be a black tarmac road for people to speed up and down destroying the habitats and wildlife - we already have foxes owls and bats around the area that are walking and flying around our 40 + year old estate because they have had their habitats destroyed by the new houses on Jack Simon Way estate

Name	Organisation (where applicable)	Agent	Organisation	Please provide any comments you may have on Chapter 5.0 Central Hub Study
Claire Welsh	Acorians Forest School Childcare			We would like to propose that as part of the central hub an addition of a day care facility be added to development and surrounding areas. We have developed a hybrid program of learning that links closel hygge approach, creating a warm, safe, home from home environment while developing a sustainable our next generation. The nursery will aim to create a sense of community and belonging within the ner instilling that deep rooted community spirit that sadly seems to be missing from the current climate. As well as giving children the tools they need to tend and care for the natural world around them, gain fauna which are important to those seasons and the importance of natural habitats it will develop their the future. As part of the nursery ethos, mental health plays a large role. Mental health in children is soothed in the experience. The program we have created hopes to be able to provide the development of resilience in health in general, focusing on good eating habits and regular exercise which we hope will avoid the mat facing in the modern world. Play is the most vital work a child can do, it is how they develop all the skil their educational journey but their adult one too. As the program we have developed is a hybrid versis Framework while still holding on to the Forest School ethos of nurturing nature and the natural world. weeks to 5 years, both funded and non-funded places will be available. As the business grows it would have already developed links with colleges and training centers so would be able to offer placements fi We would love to be considered as part of the development, we believe that our business model refler development and we would love the opportunity to work with you to help to develop the proposed pla If you would like more information about our business model please don't hesitate to get in touch.
Claire Wilks				No hun due to houses not being developed. Already in area: the Acorn Centre and The Acklam Green C
Colin and Morag Bailey				*p55, 5.1 It's impossible to tell from the pictures exactly what the Central Hub will look like but one is a is just hoped the developers will actually produce one and the promised green spaces - but they freque *p56, 5.2. any new school within a 'parkland' setting should be designed so all children can walk to sch *p57,5.3. There should be no road exiting at Mandale so any public transport should enter and exit via exiting at Mandale it means people can commute by cycle or mobility scooter/wheelchair.
Dennis Mccabe				This is a great addition to the area, this will help form a community
Emily quinnt				No road necessary. Do you want people and animals to get run over?
Francine Kenny				Yes to Country Park Yes to houses yes to road

o provide childcare for the new housing ely with the Forest School ethos and a le and environmentally nurturing outlook for ew development, creating strong links and

in insight in to seasons and the flora and eir understanding and critical thinking for

the outdoors, we know this from our own e in our children and a good basis to their nany common pit falls our children are kills they need to progress not just through sion it is compatible with the EYFS d. Catering for all children aged from 6 ld create job and training opportunities. We

s for training.and more.

ects your aims and goals for the Stainsby blan.

Centre which are local.

s certainly needed for a large new estate, it uently fail to deliver. chool safely. *v*ia the loop road. If there is a cycle path

Name	Organisation (where applicable)	Agent	Organisation	Please provide any comments you may have on Chapter 5.0 Central Hub Study
Gill Mollard				This housing allocation is not necessary and should stop.
				Any 'country park elements' should remain within the site already under construction and NOT damage Meadow or the connecting green spaces by the addition of landscaping features, footpaths, cycle paths
Glen Instone				Such places attract youths and the usual anti-social behaviour.
Graham Loughborough				Local shops, coffee/bistro bar micro pub. Will create local jobs for the estate.
Helen McGregor				The road for these facilities should come back out onto Low Lane.
Hilary Morley		Hilary Morley	Resident	Refer to chapter 1.0
Ian Etherington				Agree should prioritize non-motorised traffic.
Jacqueline Jones				I see no need for a vistor center .The central hub facility should contain the playground aspect of the sc
Jacqueline Young				Who will be paying for this hub and how much will it cost?
james wilson				shortage of school place's, when you consider the struggle middlesbrough , stockton , redcar all had mo doctor[s, dentist's and probably more infrastructure than i have mentioned
jamie barber				frankly, none of this should go ahead. you're planning to destroy natural green space and animal habita Middlesbrough.
Jenny McCullagh				Central hub just equals school. Increased traffic to the area, no doubt MacDonalds and Subway. More s disrespect to our area.
Jill Hadfield				No road through Mandale Meadows
Joan Pollak				I think that the proposed primary school should be placed as far away from the A 19 as is reasonably populution. There appears to be a relatively small area allocated to the school on the plan and I feel that many schools have faced recently, when social distancing has become necessary.

age the area on Mandale Meadow, Newfield ths, play equipment or 'desire lines'.

scheme

more pupil's than available place's, plus

pitats that are at a premium in

e standing traffic, more pollution, more

possible to prevent harm from nat this is insufficient, given the difficulty

Name	Organisation (where applicable)	Agent	Organisation	Please provide any comments you may have on Chapter 5.0 Central Hub Study
Joanne Mitchell				The A19 has already been widened at some cost in terms of physical and mental health and the general which require resolution regarding noise and air pollution and ought not to be made worse still by this The road would destroy the meadow. These sad plans they have to ruin one of the most beautiful parts of Middlesbrough not to mention the without the meadow. Greenspaces are very precious and need to be kept as they are. Years of conservation invested. People moved close to the meadow being given to understand it is protected, a greenbelt where take place. It may never have been a designated greenbelt but it was the subject of a Deed of Cover people of Middlesbrough in perpetuity. A road is being planned through the meadow to service a house At the end of the day destroying a pristine meadow which is rich in biodiversity and has never been 'tree nothing short of ecocide and vandalism and makes a laughing stock of the council's One Planet Living at
				There was always another option, the 'developers' could create an estate loop road similar to the one a The council has stated they won't even pay local residents a penny in compensation for taking our publi increased air and noise pollution, damaging our health. the disruption, destruction, the irreparable damage, and the blatant disregard for people who have live during many years in the care and preservation, and who will have their lives destroyed, just beggars be constant excessive traffic noiseand the pollution inflicted upon them. To think that there are those wit the understanding, or thought and consideration for people who use the meadow and those who live of The residents in the Ayresome ward would no longer be able to access Mandale meadow from Mandale Ayresome ward, including those of us who live a 2 minute walk from the current entrance to Mandale re walking straight across two lanes of the proposed roundabout. The road on OUR meadow stopping us a this nonsense about "you are getting extra greenspace" is an insult when you are planning something we
				green space. The remarkable thing about this is some of the language used in the document to describe the propose etc when one already exists that will be destroyed by the building of so many houses. The plan to create has been polluted by herbicides, pesticides and pollution from the building process while destroying a p diverse ecosystem containing Red and Orange endangered species marked on this map of Mandale mer and the legend were included in the Greenstuff response to the 2018 LP. The area is home to rare species flora and fauna, which have taken decades to fully establish, all of this The faux manufactured country park, cannot, and will never, as if by magic, replace this. Mandale Meadow is well used and loved by many, an accessible place in which we are able to walk and Residents currently suffer excessive noise and air pollution levels 24/7 owing to the proximity of the A1 any way acceptable to bring yet another road even closer to homes. When the A19 was widened residents received compensation for the loss in value of their homesbut of even closer we are told we would not receive any such award for all of our lossesthe loss of peace, ar of course can never be compensated for. It is not what we want.
				The notice delivered to each resident shows a basic outline of the area concerned, part of which is Man notice gives the impression that the entire area will be Country Park, along with which would come 170 Relief Road, to ' relieve' congestion on the A19 and serve the 1700 new homes. The plan actually show which would discharge traffic onto Mandale Road, at a junction adjacent to residents homes where the at the foot of their gardens.

ral well being of residents. Issues exist s imposition.

he habitat of wildlife that will disappear vation and preservation work has been where no building or any development may venant, the land having been gifted to the using estate.

reated' with pesticides and herbicides, is and green strategies.

at Trimdon.

blic amenity from us and subjecting us to

ived here and who have been involved belief. Residents already suffer the with the power who lack the empathy and close by is unbelievable.

ale Road.It will impossible for people in the e meadow is because it would involve accessing OUR meadow is the issue. All which prevents us from accessing OUR

sed plan: "To create a diverse ecosystem" ate this "diverse ecosystem" on land which a pristine meadow which is genuinely a headow. They know this because the map

is would be destroyed.

nd relax. A19...how can it possibly be considered in

t despite the proposed road being routed and of mental and physical health. .. These

andale Meadow at the top of the 'plan'. The 700 houses, not forgetting the so called ws the road through Mandale Meadow he current car park is now situated, actually

Name	Organisation (where applicable)	Agent	Organisation	Please provide any comments you may have on Chapter 5.0 Central Hub Study
John and Janet Roebuck				Central Hub
NOEDUCK				There is no indication as to when the central hub retail facilities will be built, other than the primary sc occupation of 50% of the dwellings.
				• What assurance can be put in place that these retail facilities will also be developed?
				• Why isn't a similar assurance provided?
				• Where are the costings and funding streams for these elements of the development?
John David Duffy				Central Hib looks brilliant and will provide facilities needed to support such a development. School, co
				scheme looks to have been designed with everything in mind.
				The school and community can share sport fields etc. and having the visiotrs centre close by will create
Judith Harbron				No development
Judith Maunder	Friends of Mandale,			No objections to a central hub in the proposed estate. A school should be built asap as current schools
	Greenstuff, resident			have a repeat of the problem when approx 100 children could not be allocated a school place because
	very local to Mandale Meadow			p57, happy with those plans. such a vast development needs basic facilities.
Julia Povey				We can't control what happens on privately owned land but there should be
Julia i Ovcy				NO ROAD THROUGH MANDALE MEADOW/WOODS.
Julie Riley				NO ROAD THROUGH MANDALE
Kabaser Ajaib	Retailing	Kabaser Ajaib	Retailing	No through road
Keith Russell				No road through Mandale Meadow
Keith Young				No road through Mandale, you can do what you like on the private land
Laura McGregor				Construction materials and methods for the hub should go above and beyond BREEAM credit points or example of sustainable design.
Leah Davey				This housing allocation is not necessary and should stop.
				Any 'country park elements' should remain within the site already under construction and NOT damage
				Meadow or the connecting green spaces by the addition of landscaping features, footpaths, cycle paths
Liam Harris				Please see sheet 1
Linda Barker				This housing allocation is not necessary and should stop.
				Any 'country park elements' should remain within the site already under construction and NOT damage
				Meadow or the connecting green spaces by the addition of landscaping features, footpaths, cycle paths This site allocation will cause SIGNIFICANT detrimental impacts to the existing wildlife site at this location
Lynn Blagg				Leave site as it is to enable residents and others to use it in its natural state for exercise and pleasure a

chool, which would be required before
ommunity centre, shops. To me the
te a superb hub for the scheme.
s are already full and it would be unfair to e of migration to Middlesbrough.
or equivalent and provide an excellent
ge the area on Mandale Meadow, Newfield hs, play equipment or 'desire lines'.
ge the area on Mandale Meadow, Newfield hs, play equipment or 'desire lines'. tion.
and avoid destruction of wildlife habitats

applicable)			
			<ul> <li>*p55, 5.1 It's impossible to tell from the pictures exactly what the Central Hub will look like but one is certainly needed for a large new estate, i is just hoped the developers will actually produce one and the promised green spaces - but they frequently fail to deliver.</li> <li>*p56, 5.2. any new school within a 'parkland' setting should be designed so all children can walk to school safely.</li> <li>*p57,5.3. There should be no road exiting at Mandale so any public transport should enter and exit via the loop road. If there is a cycle path exiting at Mandale it means people can commute by cycle or mobility scooter/wheelchair.</li> </ul>
			Like many people I have neither the time nor inclination to be able to read and absorb the information contained in all these chapters unlike yourselves who are being paid to do it. A Visitors Centre, will there be displays of what the area used to look like prior to desecration?
	+		please see comments in attached file
			Don't want this. I walk in mandale meadow. Middlesbrough is lacking in green space and you want to build a road through to facilitate new housing. Middlesbrough Council you are a disgrace.
			No road through Mandale Meadow. Use the loop road option. If a road needs to be there make it a narrower road of 20mph. My children cannot play near the huge 30mph road planned. They can play now in the meadow. They will be hit by a car in this 'country park'. Please don't put all the footpaths in. We like to follow the natural winding dirt tracks. There is only lip service paid to these. We don't want artificial paths. It's beautiful, muddy and filled with nature.
			Do not build on this land. This is much needed green space. There are no parks in this area and nowhere for people to walk, kids to play and people to live their lives. I find it disgusting that you propose to build on this beautiful piece of land. Also, who wants to live right next to the A19? These house will be worth literally nothing The land is also a buffer zone from the A19 to the residents of Heythrop Drive and beyond.
Miller Homes and Avant Homes	Mr Neil Morton	Savills	It is noted that Policy H21(d) requires the development to provide a local retail centre and primary school to be provided when need arises. Ou clients are fully committed to contributing appropriately and proportionally to the delivery of these facilities as part of an overall sustainable armixed community.
			Our clients now agree with the location of the Central Hub within the masterplan and its proportional split in terms of land-take between the southern and northern ownerships. This should be retained in the final masterplan.
			Whilst we acknowledge the high aspirations of the Council in terms of the Central Hub and its contribution towards achieving Country Park Status, care must be taken that the bar is not set so high that it contravenes the planning requirements of the site. For example, the masterpla identifies a Visitor Centre which appears to go beyond the scope of the development plan policy requirements of the allocated site. Clearly our client has no objection with such a facility being delivered at the site, however the contribution of individual planning applications must remain in accordance with planning requirements. It is envisaged that these matters will be examined in greater detail through the planning application process. Chapter

arrower road of 20mph. My children cannot n this 'country park'. Please don't put all se. We don't want artificial paths. It's

hool to be provided when need arises. Our acilities as part of an overall sustainable and

Name	Organisation (where applicable)	Agent	Organisation	Please provide any comments you may have on Chapter 5.0 Central Hub Study
Nichola Davey				This housing allocation is not necessary and should stop.
				Any 'country park elements' should remain within the site already under construction and NOT damage Meadow or the connecting green spaces by the addition of landscaping features, footpaths, cycle paths
Nicola Smith				We DO NOT WANT IT!!!!
				WHY can't you build on areas where you have flatted hundreds of houses but not rebuilt? Keith Road of green space we have in Acklam and hundereds of residents rely on this being walking distance. Pre covi and levick Cresent is bad enough at peak times without further traffic. You have Acklam Grange Second meadow with 1200+ students that also use these roads. This is already a very busy junction without div adults and children's mental health?? Has the past year taught you nothing?? I think having a open gree room to exercise and get much needed fresh air and been an absolute saviour to hundereds of local res anything but money. Looking at the plans there will be very little green left and it will be surrounding a nothing like we have now. This is NOT ACCEPTABLE FROM ANYONE I KNOW WHO LIVES IN ACKLAM
Nicolas Mitchell				This is another area where a bit of care is needed to avoid looking like a new town development, and ag concerned. Less concrete, more use of the kind of more natural walkways and please plenty of tree plan
Peter Davey				This housing allocation is not necessary and should stop.
				Any 'country park elements' should remain within the site already under construction and NOT damage Meadow or the connecting green spaces by the addition of landscaping features, footpaths, cycle paths

age the area on Mandale Meadow, Newfield ths, play equipment or 'desire lines'.

d or Marton Burn Road??? This is the only ovid the traffic on mandale Road, Acklam Rd ondary school round the corner from the diverting more traffic to it. What about preenspace with all the wildlife and plenty of residents. This project has not considered g a road and housing estate. Absolutely

l again less may be best and cheaper for all planting to encourage wildlife.

age the area on Mandale Meadow, Newfield ths, play equipment or 'desire lines'.

Name	Organisation (where applicable)	Agent	Organisation	Please provide any comments you may have on Chapter 5.0 Central Hub Study
Poppy Bowyer				What is the long term goal for the hub?
				How will the unorthodox school and visitor centre be funded long term?
				Is there any car parking for the pitches/visitors centre?
				Will the artwork featured be locally sourced?
				Will the school work in conjunction with MIMA?
				Will the hub buildings be made from recycled or reclaimed materials?
				Will they have a living roof?
				Lots of community centres within the area were closed down over the last 10 years for lack of use. Is t might cater for?
				What local investment will this encourage?
				Will small business owners get an opportunity to set up here?
				How will this build be sustainable and help to boost local sustainability?
Rob Atkin				No road through Mandale.
Sean Marshall				Incorporate a youth club to keep kids off the streets which will help with crime
Sofia Torre				What I can't comprehend is that you are not building something like this alongside the river tees, so th middlesbrough, there is enough unused land and being by the water is a healthier option than building area. Really shocking vision on behalf of all the cross parties
Sonia Bowler				This can happen without building a road through Mandale Meadow.
				No road through Mandale Meadow!
Stephanie Atkin				No development on Mandale Meadow. Do what you will as part of the private scheme as long as all the accommodated within. Loop the road, no road through Mandale Meadow.
Stephen Connors				Thoughts previously mentioned
Steve Gorman				I love the idea of this central hub and believe it will add fantastic value to the whole masterplan. The id functions will add to the whole concept of the plan. From education to little cafes, bars, restaurants so the right mix of something for everyone, this could be a great addition for the area. I do think though t end up with 2 or 3 takeaways there It would raise concerns over litter etc.
stewart jones				I see no reason for a visitor center

there interest or plans for the activities it
there interest or plans for the activities it
hat those facilities are available to all of
hat these facilities are available to all of
ng and littering of what is left of the green
that development entails (ie access) can be
idea of an area which has multi use and
o it becomes a go to place for locals with
that we have to get the balance right. If we

Please provide any	comments you may have	on Chapter 5	.0 Central Hub Study	1
Name	Organisation (where applicable)	Agent	Organisation	Please provide any comments you may have on Chapter 5.0 Central Hub Study
Thomas Maunder				*p55, 5.1 It's impossible to tell from the pictures exactly what the Central Hub will look like but one is condered to avoid isolation and increased car use. It is to be hoped that the developers will actually produce but they frequently fail to deliver.
				*p56, 5.2. any new school within a 'parkland' setting should be designed so all children can walk to scho
				*p57,5.3. There should be no road exiting at Mandale so any public transport should enter and exit via t exiting at Mandale it means people can commute by cycle or mobility scooter/wheelchair.
Trevor King				We can't control what happens on privately owned land but we want NO ROAD THROUGH MANDALE MEADOW/WOODS.
Val Young				No road through the meadow

s certainly needed for a large new estate in uce one and the promised green spaces -

hool safely.

ia the loop road. If there is a cycle path

#### Question 7 – Please provide any comments you may have on Chapter 6.0 Urban Principles

Name	Organisation (where applicable)	Agent	Organisation	Please provide any comments you may have on Chapter 6.0 Urban Principles
Alexander Henegan				"A Transportation Hub will be hosted as part of the Central Hub facility The creation of a 'super s for transport" This is one example, of a number within the document, where the use of a style gu use of a proof-reader would have helped make The Stainsby Country Park and Masterplan proposa Size of garage can cause problems. Instances of garages that cannot accommodate large cars or ev noted about recent housing developments in the Acklam area.
Adam Merritt				As the masterplan below states on 6.0 URBAN STRATEGY, 6.7 Parking, all houses have at least two parking on a Primary Road which JSW is. With this in mind could the council please follow their ov parking on JSW before an accident occurs. This could be done by placing double yellow lines on the surface, but it would solve the problem until it's adopted and get residents used to parking elsewh
Aiden Woodward				House styles all look good with a modern look. For houses on the spine road easy access to off stree Simon Way there are a significant number of cars parked on the street as their drives are a the bac minimal congestion currently but will worsen as the area gets busier and traffic increases.
Aji Varghese		Aji Varghese		Good
Alan Liddle	Stainton and Thornton Parish Council			The primary traffic route should have a weight restriction on it to reduce the amount of potential also be parking restrictions on the primary route to allow buses to operate efficiently. We query the need for "low rise apartments", as the recent pandemic has shown all people need t though they will be very close to the new country park, apartments should not be part of the deve
Alan Turley				<ul> <li>Necessity: The development of a new spine road only becomes necessary if the additional phases of the current phases are adequately served by Jack Simon Way giving quick access to the A174 and the A19 is controlled by automatic traffic signals at peak times providing for free flow of traffic. The parallel to the existing route and from what I can see no impact assessment has been conducted or end, a route that is already congested at peak times. The proposed new route will do nothing to all routes such as the Oval, Trimdon Avenue and Acklam Road as many of the estates children attend</li> <li>Road Safety: The existing portion of Jack Simon Way from the Low Lane roundabout to the junction only parking situated at the rear. As a result many residents park their vehicles along this stretch or makes the road narrow for vehicles travelling in either direction and presents a danger to the children with the context of the context of the context of the context of the round narrow for vehicles travelling in either direction and presents a danger to the children with the context of the contex</li></ul>
				playing in the vicinity. Their is no scope to widen this stretch of road without removing a footpath increase the volume of traffic and introduce busses to the route will only serve to increase the exis pedestrians. The existing section of road is poorly lit which again adds to the level of risk during the hours of da

r stop' will featuring (sic) real time displays guide for clear, accurate writing and the osal more effective.

even medium-sized saloons have been

vo parking spaces and there is to be no own guidelines and make sure nobody is the road. I know it's not a permanent where.

treet parking is a must, currently on Jack back of the house, which only causes

al heavy traffic using the route. There should

d their own outside green space and even velopment.

es of housing development are permitted. Ind A19 via Low Lane. The A174 junction of The proposed new road will run almost d on the likely congestion at the Mandale o alleviate the flow of traffic through existing and schools serviced by those routes.

tion of Hampstead Way has housing with n of road in some cases double parked. This hildren in the area who are frequently th in front of the existing houses. To existing level of risk to both drivers and

darkness.

Name	Organisation (where applicable)	Agent	Organisation	Please provide any comments you may have on Chapter 6.0 Urban Principles
angela barber				AS a resident of this area, I fear my house value will lower so close to this new road. There will be No where to walk my dog There would be Little or no space for children to play safety in area An area to exercise my self and enjoy picnics with the family Local wild life will loose there home and endangered species plants and animals will loose there e Why should be suffer ill health because of further pollution We pay council tax for green space- will our council tax lower-expect not Increased noise during the day and night- lack of sleep and depression result All you want to do is provide new access road to the estate- why cannot they come around down always has happened. I feel the new road will increase traffic into Middlesbrough through our are I do not want or need the road as I do not drive- I doubt it will be included on the bus route, so it o In fact everything about it is BAD
Angela O'Byrne				Hands off our meadow!
Barbara Keville				6.7 Parking Are the builders going to provide sufficient off street parking for each household? These days most more. Parking on pavements is unacceptable but is the normgarages are for storage or redevelo
Barry pinkney				Country park no
Barry, Ann and Craig Pearson	Stainsby Hill Farm	Michael Mealing	Michael Mealing Planning	Over recent years, in discussion with Planning Officers and accepting that it would represent deve has been agreed that there is potential for the provision of additional dwellings within the Stainsb conversion of outbuildings and the demolition and redevelopment of farm buildings. In that context, it has, again, been agreed that, within the Masterplan, there should be provision for access purposes to the adjacent new housing development to the east. This will enable the current access to the farmstead, across a bridge over the A19, to be dedicated connection with my clients' land ownership to the western side of the A19, both to the north of St the south of the Stainsby Medieval Village and Open Field System Scheduled Ancient Monument. The Masterplan should include provision for a road access to be created into the proposed wider h former farmstead complex which will enable the segregation of agricultural vehicles and machiner within the 'former' farmstead.

environment

n downside and Acklam road instead as rea.

it does me no good.

ost families have a least 2 vehicles if not elopment.

velopment of previously developed land, it sby Hill Farm farmstead by way of both the

n for the 'farmstead complex' to be linked

ed specifically to agricultural use in Stainsby Grange Equestrian Centre and to t.

er housing area from what will become the nery from residential activity generated

Name	Organisation (where applicable)	Agent	Organisation	Please provide any comments you may have on Chapter 6.0 Urban Principles
Barry, Ann and Craig Pearson		Michael Mealing	Michael Mealing (Planning)	Over recent years, in discussion with Planning Officers and accepting that it would represent devel has been agreed that there is potential for the provision of additional dwellings within the Stainsby conversion of outbuildings and the demolition and redevelopment of farm buildings. In that context, it has, again, been agreed that, within the Masterplan, there should be provision fo for access purposes to the adjacent new housing development to the east. This will enable the current access to the farmstead, across a bridge over the A19, to be dedicated connection with my clients' land ownership to the western side of the A19, both to the north of St the south of the Stainsby Medieval Village and Open Field System Scheduled Ancient Monument. The Masterplan should include provision for a road access to be created into the proposed wider h former farmstead complex which will enable the segregation of agricultural vehicles and machiner within the 'former' farmstead.
Ben Stephenson	Persimmon Homes Teesside			<ul> <li>Section 6.7 Parking</li> <li>Persimmon Homes agree that the careful integration of car parking within the streetscene is an im imposition of additional requirements above and beyond those contained within the Tees Valley D at odds with this by excluding suitably sized garages from contributing to the parking provision, the within a scheme at the expense of the streetscene.</li> <li>Given these additional requirements it is imperative that the 'indicative' solutions offered by the ir otherwise there will be major discrepancies between expectation and reality when the detailed plate For example, the top image of the four properties served from a private drive does not illustrate early designated parking spaces, excluding the garage.</li> <li>At a conservative estimate, the middle image of the three shows a block of 6 houses (minimum –b corner with only 9 spaces identified to the rear. To compound matters some of the plots do not ap to the front or rear due to the parking, something which would immediately be highlighted as an is addition, the block of 8 parking spaces in the left of this image would also fail another requirement cases the width of the driveway at the point where it meets the footpath or road cannot be greated</li> </ul>
				These examples are therefore potentially misleading and we would suggest that they are replaced solutions. We would also suggest that the document allows sufficient flexibility for individual plots outlined above where it cannot be achieved otherwise it risks excluding smaller 2, 3 and potentiall width as they will be unable to accommodate two car parking spaces side by side whilst retaining 2 despite otherwise being fully space-standard compliant. To overcome this single width driveways verseverely hamper the density and viability of the development. There also appears to be no justification or reasoning as to why "frontage parking may occur only to and only where plots have sufficient depth (8m minimum from curtilage edge to front of dwelling) standard car parking space is 6m long and whilst the Council reference the need to provide a 1m la additional 1 metre is justified, or how the Council will maintain control of this 1m wide landscaping • What justification is there to exclude garages from contributing towards the overall parking provi • Has the impact of restricting traditional integral garages such as those identified on page 69 of th to housing needs / purchaser's wishes? • Has the requirement for no more than 75% of a plot frontage to be car parking been considered i suitable housing mix? • Is the document sufficiently flexible to allow a suitable housing mix to be achieved?

velopment of previously developed land, it sby Hill Farm farmstead by way of both the

n for the 'farmstead complex' to be linked

ed specifically to agricultural use in Stainsby Grange Equestrian Centre and to

r housing area from what will become the ery from residential activity generated

important consideration for any layout. The / Design Guide & Specification is therefore thereby requiring more parking spaces

e images supporting this section are realistic planning applications come forward. e each dwelling having a minimum of 2

-based on footpath links) on a chamfered appear to have a private garden area either n issue at the detailed planning stages. In ent of the document when is states, "In all ater than 75% of this property boundary".

ed with accurate illustrations of parking ots to deviate from the 75% requirement ally some 4 bedroom properties due to their g 25% of the frontage as garden area vs would need to be 12m long which would

ly to one side of secondary or tertiary roads og) to enable integration of landscape." A n landscaping strip it is unclear how the ing strip once the properties are occupied. ovision?

the document been considered in relation

in relation to the sites ability to provide a

m long when parking spaces are required to

Name	Organisation (where applicable)	Agent	Organisation	Please provide any comments you may have on Chapter 6.0 Urban Principles
	, , , , , , , , , , , , , , , , , , , ,			be 6m long? • What controls are in place for the Council to manage and maintain the 1m landscaping strip at th
				Are there any constructed examples of parking solutions which the document can refer to rather t · What analysis has been done to identify the viability impact of the parking strategy on the overal
				Section 6.10.3 Feature Walls Whilst we understand the design aspect of wishing to provide feature walls, the suggested 'featur the boundary. Whilst the aesthetic qualities of the design can be appreciated our experience woul estate would rather have privacy in their rear gardens and therefore there is a risk that any holes of materials which will ultimately result in a disjointed appearance throughout the estate. • Has potential purchaser's requirements / expectations for privacy been considered? • How can the Council adequately control the retention of feature walls once constructed? Section 6.11 Boundary Treatment Indicative Study Again our experience suggests that residents would prefer privacy within their rear gardens. The g trellis in rear gardens is therefore at odds with resident's expectations and will likely be changed. I with the development block, out of the view of the public areas control of these boundaries will b nothing to the general character of the estate. We therefore suggest standard 1.8m high fencing s • Has potential purchaser's requirements / expectations for privacy been considered? • What evidence is there to justify this requirement given that the boundaries will not be visible fro • How can the Council adequately control the retention of these boundaries once constructed? Section
Carol Newmarch				I object to the whole plan
Catherine Howell (Boyle)				<ul> <li>6.1 I do not agree with building the SWWE and believe the access road should be looped through the within this scheme to be used safely by cyclists and pedestrians and also encourages motorists to a A19/A174.</li> <li>"Future resilience of the local road network." We should be moving to a strategy to reduce car used mode of transport. Accommodating increasing traffic numbers by widening/expanding roads has a numbers. This does not sit within MBC's green strategy for sustainability. Can roads be restricted transport, electric vehicles only?</li> <li>6.6 Are sustainable design features being incorporated into housing? Solar panels, passivhaus star</li> </ul>
Charlotte McAdam				One access point through Jack Simon Way would be sufficient - 'impacts of roads should be minim Mandale Meadow cannot be minimised.

he	end	of	driveways?	
iii C	Cilu	01	unvervays.	

r than the unrealistic images? rall development?

ure' appears to be consist of holes or gaps in ould suggest that future residents of the s or gaps will be infilled with an array of

e guidance suggesting timber fence within d. Given the position of these boundaries be difficult and the original design will add g should be acceptable in these locations.

from any public areas?

h the estate. 30mph is too high for any road o use it to avoid congestion on the

usage by making it the least convenient as been proved to increase still further car ed to use just by sustainable/public

tandards etc? If not, why not?

imised' - impact of building a road on

Name	Organisation (where applicable)	Agent	Organisation	Please provide any comments you may have on Chapter 6.0 Urban Principles
Chris King				The primary route, also known as the Stainton Way
				Western Extension, will run north-south through
				the Stainsby site, providing vehicular access to the
				development as a whole as well as improving the
				future resilience of the local road network.
				I suspect the word resilience here may be suitable for those wishing to gain access to the project bu challenging given the current levels of traffic flow along Mandale road and indeed future projection
				'Crossing Points
				A series of crossing points have been developed in
				conjunction with Middlesbrough Council which aim
				to encourage pedestrian priority movement whilst
				creating natural traffic calming features at intervals
				between the paths and road intersections throughout
				the masterplan.'
	Pedestrians including children walking to school from Thornaby along Mandale Rd. In what ways w enhanced by a further road junction from the proposed development?			
Christine King				We can't control what happens on privately owned land but we want
				NO ROAD THROUGH MANDALE MEADOW/WOODS.
Claire Boyd				We can't control what happens on privately owned land but there should be
				NO ROAD THROUGH MANDALE MEADOW/WOODS.
Claire Di Cicco				No to a road.
CLAIRE KANE				The pictures are misleading it will be a black tarmac road for people to speed up and down destroyi
				have foxes owls and bats around the area that are walking and flying around our 40 + year old estat
				destroyed by the new houses on Jack Simon Way estate
Claire Wilks				Traffic will be busy as mentioned in point 5 above, causing pollution and dangers to those using the
				have a road running through it causing noise and pollution to the air and wildlife.

ct but exiting the site may be a lot more ctions over the next 10 years.
ys will their safety be maintained or indeed
troying the habitats and wildlife - we already estate because they have had their habitats
the area. A 'natural' country park cannot

Name	Organisation (where applicable)	Agent	Organisation	Please provide any comments you may have on Chapter 6.0 Urban Principles
Colin and Morag Bailey				<ul> <li>*p59, 6. It isn't possible to prioritise pedestrians where there are roads. No road through Mandal vehicular accidents and lung and heart damage from toxic emissions. It has been calculated that I electric cars by 2040 so that is a lot of people's health the council will damage through toxic emissi you do not need them on the existing open public green spaces. A spine road through Mandale is have deer, hedgehogs and a variety of small mammals on Mandale woodland and Farley Copse wh protecting nature and wildlife for the sake of residents and the planet.</li> <li>*p60,6.1, 30mph is far too fast for the new estate, it should be 20mph or less on all roads. 'Strateg drivers see it as a form of a Brands Hatch race course.</li> <li>No Stainton Way Western Extension through Mandale meadow.</li> <li>'improving the future resilience of the local road network' This is not necessary as people will not the covid pandemic, more work will be done at home rather than commuting to an office.</li> <li>*p61, 6.2 It's interesting that the combined width of the multi use path and the green wedge in be enough to create a dual carriageway at some future date. Pual Clarke is on record as saying a dual is a significant increase in house building in South Middlesbrough. No Road through Mandale, a lo</li> <li>*p63, 6.3. residents of the Ayresome ward do not want buses coming over the meadow and certa meadow. This is ecocide No road through Mandale.</li> <li>*p64. the multi use path is not a good idea.</li> <li>*p65, 6.5.1, it's hard to see how pedestrians have priority on a 30mph road with no zebra crossing.</li> <li>*p68, p69, 6.7, the parking designs seem clunky and unrealistic and look like a throwback to Victo to garages/stables via the back alleys. These days households generally have multiple cars and sho the front aspect of their homes. All new homes should have electric charge points for EVs at the front aspect of their homes. All new homes should have electric charge points for EVs at the front aspect of their homes</li></ul>

lale meadow ensures public safety from t less than 50% of people will be using ssions. You need roads on a housing estate, is dangerous for residents and wildlife. We which will die on the road. We need to start

egies' to slow traffic don't work as feckless

ot return to the same way of working due to

between the road and the path are wide al carriageway is a future possibility if there loop road to serve the new estate only.

tainly not a bus hub in the middle of the

ngs. No road over Mandale meadow.

torian housing when people only had access hould be able to access drives/garages from front of their homes.

Name	Organisation (where applicable)	Agent	Organisation	Please provide any comments you may have on Chapter 6.0 Urban Principles
David John Parker	Stagecoach North East			We have a number of observations regarding the Masterplan, which we outline below:
				Our greatest concern regarding the Stainsby masterplan is the absence of a firm binding requirement to establish a definitive s106 developer "pump-priming" funding contribution commitment towards public transport revenue support, until such time as public transport provision can become commercially self-sustaining.
				Whilst we note page 63 of the masterplan offers warm words: "Connectivity is central to the design focus at Stainsby. Bus routes will be integrated along the main Primary Road and Secondary road to ensure that no dwelling is more than 400m from a bus stop. These route will form part of the larger Middlesbrough network creating a sustainable transport network for door to door connections Bus routes a details will be advanced with key partners throughout the detailed transport network development process," we are concerned that this commitment is entirely infrastructure based, and as such makes no recognition of the necessary bus service revenue support that will be required.
				We consider that, ultimately, a development of some 1,125 units should be sufficient to sustain a commercial bus service once it is built and occupied. However, we equally recognise it will be many years before the development reaches such a point of sustainability. We ar thus greatly concerned that the masterplan does not seek to ring fence a firm public transport revenue support commitment for the many years associated with the construction phase of the development, and we consider this element really should be codified as an explicit requirement for planning consent approval within the masterplan.
				By way of comparison, there are a number of housing development sites being established elsewhere across the region, many of which a much smaller than the Stainsby site, where such a developer contribution is a core dependency within the masterplan framework.
				We therefore wish to express the considered view that the Stainsby masterplan must be amended to incorporate a definitive developer commitment as part of its framework. Without such a binding requirement, the provision of public transport will undoubtedly be compromised, and resultant travel choices to, from, and within the development will be pre-determined towards unsustainable modes. only would this be contrary to national planning policies, it would also present a great disservice to the wider sustainability ambitions of development.
				I would note that Stagecoach has a strong proven track-record in the development and delivery of such 'pump-primed' bus services. Our standard operating model has been to offer quotations to developers on a "minimum subsidy" basis, with revenues taken on the bus service accruing to Stagecoach. This sharing of the risk profile has many practical benefits, but most particularly it offers stronger incentive for both parties to encourage sustainable and increased public transport demand. As the quantum of build increases and occupancy rises the defined developer contribution so reduces; this is achieved by Stagecoach offsetting the revenue generated by customer yield against the costs associated in providing the bus service. Such a proven methodology has been very attractive to sustainable housing developers and local authorities elsewhere in the region, and we can see no impediment as to why such a methodology should also not be adopted this most significant development at Stainsby.
				We are encouraged the masterplan provides opportunity for both primary and secondary highways facility through the development. We recognise these primary and secondary streetscapes afford highways gauges of 7.3m and 6m respectively. We would however, respective highlight that the rigid width of a modern low floor bus is 2.55m, and that this calculation excludes the vehicle's wing mirrors, which on a low floor bus can be quite substantial. Once these wing mirrors are included, the effective width of the bus is only fractionally under 3m. We therefore consider that an overall highways gauge of 6m may well prove problematic in the context of comparatively frequent bus journey flows, especially if there is a curvature in the highway. As an aspect of general design, we would assert that any highways travers by bus services are designed to allow for as commodious an approach as practical, with the offer of gradual turning manoeuvres, with ideally no vertical traffic calming features (or where considered absolutely necessary, to be of a design which is accommodating to regula bus operations): We especially highlight that more commodious highway designs ensure reduced transit times for public transport, and thereby reduce otherwise avoidable delays, ensuring the public transport offer can be as attractive as possible to potential customers, ar those moving on to the development. As such, we would be far more comfortable with secondary carriageway gauges of at least 3.3m

ment to establish a definitive s106 support, until such time as public transport

sign focus at Stainsby. Bus routes will be than 400m from a bus stop. These routes door to door connections.... Bus routes and ent process," we are concerned that this bus service revenue support that will be

a commercial bus service once it is built out ches such a point of sustainability. We are evenue support commitment for the many really should be codified as an explicit

where across the region, many of which are within the masterplan framework.

ed to incorporate a definitive developer blic transport will undoubtedly be ermined towards unsustainable modes. Not to the wider sustainability ambitions of the

of such 'pump-primed' bus services. Our basis, with revenues taken on the bus nost particularly it offers stronger incentives um of build increases and occupancy rises, enue generated by customer yield against active to sustainable housing developers nethodology should also not be adopted at

ays facility through the development. We spectively. We would however, respectfully les the vehicle's wing mirrors, which on a of the bus is only fractionally under 3m. context of comparatively frequent bus e would assert that any highways traversed r of gradual turning manoeuvres, with design which is accommodating to regular d transit times for public transport, and ive as possible to potential customers, and

Name	Organisation (where applicable)	Agent	Organisation	Please provide any comments you may have on Chapter 6.0 Urban Principles
				(6.6m total).
				We are supportive that the masterplan affords vehicular access at the northern and south-eastern the scale of the development, we support the suggestion that the roundabout link at Mandale Roa upgraded to signalised traffic control. We would also suggest that a similar methodology may well corner of the development at Jack Simon Way/ A1044, as it could be expected that this will also re
				We would also be grateful if further consideration could please be given towards the establishmer gate" between the development and the Baldoon Sands area (perhaps as an extension of the Mall recognising there is already a regular, well established, bus service to Baldoon Sands, we consider the wider Stainsby development could offer a very cost-effective way of developing public transpo- phases. Alternatively, if such a bus link were considered inappropriate, we would request the impo- pedestrian/ cycling links between the development and Baldoon Sands than the masterplan current linkage would be towards the upper end of 400m between the development and the existing bus nonetheless consider such an improved east-west connectivity would provide greater connectivity masterplan currently offers.
Dennis Mccabe				The principles of this development will meet the need for the people living in the area
Emily quinnt				No road necessary. Do you want people and animals to get run over?
Francine Kenny Gill Mollard				Yes to Country Park Yes to houses yes to road         This housing allocation is not necessary and should stop.
				Any 'country park elements' should remain within the site already under construction and NOT day Newfield Meadow or the connecting green spaces by the addition of landscaping features, footpat lines'.
Helen McGregor				A primary road going north to south through the estate will enable traffic to travel at greater spee volume of traffic which will only have 3 miles to travel onto the A19 before readhing Mandale rou
Hilary Morley		Hilany Marloy	Resident	Refer to chapter 1.0
Hilary Morley Ian Etherington		Hilary Morley	Resident	Would like to see the council push for better house style designs from housebuilders. Would also h possible.
lan Marron				Under section 6.1 of the primary route, in the first chapter change the speed limit to a max of 20 n area. Remove reference to A1130 North road.

ern extents of the development site. Given Road/ Levick Crescent is enlarged, and is ell also be appropriate at the south-eastern require a strong degree of access/ egress.

nent of a dedicated public transport "bus alltraeth Sands residential road?). In er that the extension of this bus service to port links, at least during the development aportance of establishing stronger rent affords. Whilst such a pedestrian us stop provision on Baldoon Sands, we ity and sustainability to the site than the

damage the area on Mandale Meadow, baths, cycle paths, play equipment or 'desire

eed. A loop road will limit speed and also pundabout.

o hope to discourage vehicle use as much as

) mph as per the other roads in the Acklam

Name	Organisation (where applicable)	Agent	Organisation	Please provide any comments you may have on Chapter 6.0 Urban Principles
jamie barber				frankly, none of this should go ahead. you're planning to destroy natural green space and animal h
				Middlesbrough.
Jill Hadfield				No road through Mandale Meadows
Joanne Mitchell				The A19 has already been widened at some cost in terms of physical and mental health and the ge
				which require resolution regarding noise and air pollution and ought not to be made worse still by
				The road would destroy the meadow.
				These sad plans they have to ruin one of the most beautiful parts of Middlesbrough not to mentio
				without the meadow. Greenspaces are very precious and need to be kept as they are. Years of cor
				been invested. People moved close to the meadow being given to understand it is protected, a gre
				development may ever take place. It may never have been a designated greenbelt but it was the s
				having been gifted to the people of Middlesbrough in perpetuity. A road is being planned through
				At the end of the day destroying a pristine meadow which is rich in biodiversity and has never bee
				is nothing short of ecocide and vandalism and makes a laughing stock of the council's One Planet I
				There was always another option, the 'developers' could create an estate loop road similar to the
				The council has stated they won't even pay local residents a penny in compensation for taking our
				to increased air and noise pollution, damaging our health.
				the disruption, destruction, the irreparable damage, and the blatant disregard for people who have
				during many years in the care and preservation, and who will have their lives destroyed, just begg
				constant excessive traffic noiseand the pollution inflicted upon them. To think that there are the
				and the understanding, or thought and consideration for people who use the meadow and those
				The residents in the Ayresome ward would no longer be able to access Mandale meadow from Ma
				the Ayresome ward, including those of us who live a 2 minute walk from the current entrance to N
				involve walking straight across two lanes of the proposed roundabout. The road on OUR meadow
				issue. All this nonsense about "you are getting extra greenspace" is an insult when you are plannin
				accessing OUR green space.
				The remarkable thing about this is some of the language used in the document to describe the pro-
				ecosystem" etc when one already exists that will be destroyed by the building of so many houses.
				ecosystem" on land which has been polluted by herbicides, pesticides and pollution from the build
				meadow which is genuinely a diverse ecosystem containing Red and Orange endangered species r
				They know this because the map and the legend were included in the Greenstuff response to the
				The area is home to rare species flora and fauna, which have taken decades to fully establish, all o
				The faux manufactured country park, cannot, and will never, as if by magic, replace this.
				Mandale Meadow is well used and loved by many, an accessible place in which we are able to wal
				Residents currently suffer excessive noise and air pollution levels 24/7 owing to the proximity of t
				in any way acceptable to bring yet another road even closer to homes.
				When the A19 was widened residents received compensation for the loss in value of their homes.
				routed even closer we are told we would not receive any such award for all of our lossesthe loss
				health These of course can never be compensated for. It is not what we want.
				The notice delivered to each resident shows a basic outline of the area concerned, part of which is
				'plan'. The notice gives the impression that the entire area will be Country Park, along with which
				the so called Relief Road, to 'relieve' congestion on the A19 and serve the 1700 new homes. The p
				Mandale Meadow which would discharge traffic onto Mandale Road, at a junction adjacent to res
				is now situated, actually at the foot of their gardens.

I habitats that are at a premium in

general well being of residents. Issues exist by this imposition.

tion the habitat of wildlife that will disappear onservation and preservation work has greenbelt where no building or any e subject of a Deed of Covenant, the land gh the meadow to service a housing estate. een 'treated' with pesticides and herbicides, t Living and green strategies. He one at Trimdon.

ar public amenity from us and subjecting us

have lived here and who have been involved ggars belief. Residents already suffer the hose with the power who lack the empathy e who live close by is unbelievable. Mandale Road.It will impossible for people in o Mandale meadow is because it would w stopping us accessing OUR meadow is the hing something which prevents us from

roposed plan: "To create a diverse s. The plan to create this "diverse lding process while destroying a pristine marked on this map of Mandale meadow. e 2018 LP.

of this would be destroyed.

alk and relax. the A19...how can it possibly be considered

s..but despite the proposed road being oss of peace, and of mental and physical

is Mandale Meadow at the top of the h would come 1700 houses, not forgetting e plan actually shows the road through esidents homes where the current car park

Name	Organisation (where applicable)	Agent	Organisation	Please provide any comments you may have on Chapter 6.0 Urban Principles
Joanne Sellers				Ive noticed on the plan for the park area that theres an area for young people and children. In Oct suggestion for a separate area for teens alongside playgrounds for younger children that Id seen in different types of benches with charge points for mobiles and as it was budapest, small solar panel was an excellent idea if there was funding available and I cant see it as being massively expensive. replying however if you wish to see the photos of the benches I took whilst I was there I would be something for young people which also takes them out of the play areas meant for younger children
John David Duffy				This bit is great because it provides codes that developers will need to abide by. I am not that inte looking to purchase a property in this area, but I will be using the green open space provided by the
				The road looks to have been designed to include speed reducing measures. I really like the ideas of think twice about speeding in these areas, plis the roundabourys will provide natural speed reduct
				I think parking has also been thought about. The main road looks to have no housing served from parking facilities. I cannot see a reason why people would park on this road, meaning it will be free done.
Jonathan Hills				How will the creation of the park affect the residents currently living in the boundary?
				Will they still be dependent on private landscaping companies or green area maintenance?
Judith Harbron				No development
Judith Maunder	Friends of Mandale, Greenstuff, resident very local to Mandale Meadow			Please leave Mandale meadow alone and DO NOT put a road through it. p59, no country park has a major road through it. An estate road only was in the original plan and of phase one who were told it would be a dead end estate road are deeply unhappy about a 'spine have been lied to or misled. The spine road should not happen. Let South Middlesbrough solve it' Ayresome ward residents. there should absolutely not be a bus route through Mandale meadow. Use an estate loop road. p60, 6.1, there should only be estate roads with a maximum speed of 20 mph. 6.2.1. the herbage by the roads should be a permanent fixture and not an excuse to widen the road 6.3 putting a bus linkage on Mandale meadow is an absolute outrage. it will create further dangers p64. lighting is bad for wildlife - roosting birds etc. p65, the islands in the road could pose an even greater danger to wildlife p66, secondary roads going over green corridors stops the corridors from being green as they becco p69, how will Ayresome ward residents access the 'country park' when it is impossible to walk nea when there is no parking on the primary road - if the foolish plan to put a road through Mandale ge

Oct/Nov 99 I emailed the mayor with a n in Budapest. It was basically several nels on the top to power them. I thought it re. Unfortunately the mayor didnt bother be happy to share. I thinl we should have dren.

terested in this section as I will not be the development of these houses.

s of crossing points as this will make drivers uction.

m it and the local centre seems to provided reed up to support what it is there to be

nd that is how it should remain. Residents ne road' roaring past their houses. They it's own problems, not dump them on

oads in the future. ers and noise and air pollution for residents.

ecome death traps for wildlife ear a busy road because of lung disease e goes ahead?

Name	Organisation (where applicable)	Agent	Organisation	Please provide any comments you may have on Chapter 6.0 Urban Principles
Julia Povey				We can't control what happens on privately owned land but there should be NO ROAD THROUGH MANDALE MEADOW/WOODS.
Julie Riley				NO ROAD THROUGH MANDALE
Kabaser Ajaib	Retailing	Kabaser Ajaib	Retailing	Encourage wildlife don't endanger it
Keith Russell				No road through Mandale Meadow
Keith Young				No road through Mandale, you can do what you like on the private land
Lauren Teate				Page 60. Chapter 6.1 - Maximum speed of primary road should not exceed 20mph, especially when should not be cutting through a Country Park at all. Page 70. Chapter 6.10.1. There must be gaps put in the fencing to allow hedgehogs to move from a be held responsible for this since fragmentation of habitat is the main cause for hedgehog populat population of hedgehogs use the farm fields and Bluebell Beck and something as simple as a hole i This site offers training and advice for developers. https://www.hedgehogstreet.org/about-our-he
Leah Davey				This housing allocation is not necessary and should stop. Any 'country park elements' should remain within the site already under construction and NOT day Newfield Meadow or the connecting green spaces by the addition of landscaping features, footpat lines'.
Liam Harris				Please see sheet 1
Linda Barker				This housing allocation is not necessary and should stop. Any 'country park elements' should remain within the site already under construction and NOT day Newfield Meadow or the connecting green spaces by the addition of landscaping features, footpat lines'. This site allocation will cause SIGNIFICANT detrimental impacts to the existing wildlife site at this lo
Lynn Blagg				Leave site as it is to enable residents and others to use it in its natural state for exercise and pleasu habitats and ageing flora and fauna and avoid excess traffic in the area.

ere it enters the Country Park. A road
n garden to garden. The developers have to ation declines over recent years. A high e in the fences can benefit them incredibly. nedgehog-street-campaign/wider-work/
lamage the area on Mandale Meadow, aths, cycle paths, play equipment or 'desire
lamage the area on Mandale Meadow, aths, cycle paths, play equipment or 'desire location.
sure and avoid destruction of wildlife

Name	Organisation (where applicable)	Agent	Organisation	Please provide any comments you may have on Chapter 6.0 Urban Principles
M. E. Bailey				<ul> <li>*p59, 6. It isn't possible to prioritise pedestrians where there are roads. No road through Manda vehicular accidents and lung and heart damage from toxic emissions. It has been calculated that I electric cars by 2040 so that is a lot of people's health the council will damage through toxic emiss you do not need them on the existing open public green spaces. A spine road through Mandale is have deer, hedgehogs and a variety of small mammals on Mandale woodland and Farley Copse wh protecting nature and wildlife for the sake of residents and the planet.</li> <li>*p60,6.1, 30mph is far too fast for the new estate, it should be 20mph or less on all roads. 'Strateg drivers see it as a form of a Brands Hatch race course.</li> <li>No Stainton Way Western Extension through Mandale meadow.</li> <li>'improving the future resilience of the local road network' This is not necessary as people will not the covid pandemic, more work will be done at home rather than commuting to an office.</li> <li>*p61, 6.2 It's interesting that the combined width of the multi use path and the green wedge in b enough to create a dual carriageway at some future date. Pual Clarke is on record as saying a dual is a significant increase in house building in South Middlesbrough. No Road through Mandale, a lo *p61, 6.2. It epaths around the estate are too wide and take up to much valuable green space.</li> <li>*p64. the multi use path is not a good idea.</li> <li>*p64. the multi use path is not a good idea.</li> <li>*p65, 6.5.1, it's hard to see how pedestrians have priority on a 30mph road with no zebra crossing *p66, a road through a country park is an oxymoron and isn't safe for pedestrians or wildlife.</li> <li>*p68, p69, 6.7, the parking designs seem clunky and unrealistic and look like a throwback to Victo to garages/stables via the back alleys. These days households generally have multiple cars and she the front aspect of their homes. All new homes should have electric charge points for EVs at the fit is a specified with the specifi</li></ul>
Malcolm Chilvers				Like many people I have neither the time nor inclination to be able to read and absorb the informat yourselves who are being paid to do it. "The key aim here is to create spaces that continually link to the wider country park green network, prioritising the public pedestrian movement over vehicular access." by putting a main road through what are alread
Malcolm Watson				please see comments in attached file

dale meadow ensures public safety from at less than 50% of people will be using issions. You need roads on a housing estate, is dangerous for residents and wildlife. We which will die on the road. We need to start

egies' to slow traffic don't work as feckless

ot return to the same way of working due to

between the road and the path are wide ual carriageway is a future possibility if there loop road to serve the new estate only.

rtainly not a bus hub in the middle of the

ngs. No road over Mandale meadow.

torian housing when people only had access should be able to access drives/garages from e front of their homes.

mation contained in all these chapters unlike

ready pedestrian areas.

Name	Organisation (where	Agent	Organisation	Please provide any comments you may have on Chapter 6.0 Urban Principles
Malcolm Watson	applicable)			<ul> <li>We have seen how builders trample over the Council's plans, most recently when the number of b increased at the behest of the builder from the 115 allocated in the Local Plan to a new total of 139 are there to ensure that the same thing cannot happen with Stainsby ? At the 2019 consultation exwas told that anything the builders put forward as plans would have to be agreed by the Council's comply with the Local Plan but that is patently not always the case. Part of the justification for the mix, style and layout of the houses must create a high quality and spacious development" ( para 6. could only be achieved by lowering the tone - making them smaller, making them closer together explans, what level of veto does the Council realistically have ?</li> </ul>
Margaret Jackson				<ul> <li>6.3</li> <li>Bus Connectivity</li> <li>Although there is the intention to provide a bus service for the new development, as it currently st companies deciding it is profitable for them to provide the service. One of the difficulties non-drivi the lack of buses in the evenings, and a similar experience can be expected for this area too.</li> </ul>
Matthew Shippey				Don't want this. I walk in mandale meadow. Middlesbrough is lacking in green space and you wan housing. Middlesbrough Council you are a disgrace.
Michael Miller	Natural England			Natural England promotes the use of Green infrastructure and integration into Urban developmen
Michael Starford				6.2 Highway – the combined primary road/cycleway is wide and open. It may encourage off road " the past.
Michelle Hedger				No road through Mandale Meadow. Use the loop road option. If a road needs to be there make it a cannot play near the huge 30mph road planned. They can play now in the meadow. They will be hidon't put all the footpaths in. We like to follow the natural winding dirt tracks. There is only lip ser artificial paths. It's beautiful, muddy and filled with nature.
Mike Conyard				Do not build on this land. This is much needed green space. There are no parks in this area and now people to live their lives. I find it disgusting that you propose to build on this beautiful piece of land A19? These house will be worth literally nothing The land is also a buffer zone from the A19 to the beyond.

f buildings on the St David's site was 139 - an increase of 17%. What safeguards exhibitions I asked the same question and I's Planning Department and would have to he Stainsby development is to provide "The 6.6 ). An increase in the number of houses er etc

es, cycle paths, green spaces etc in their

stands this will depend on private iving residents of Ingleby Barwick have is

ant to build a road through to facilitate new

ent principles.

f "joy riding"; a hazard on the green area in

it a narrower road of 20mph. My children e hit by a car in this 'country park'. Please service paid to these. We don't want

nowhere for people to walk, kids to play and and. Also, who wants to live right next to the the residents of Heythrop Drive and

Name	Organisation (where applicable)	Agent	Organisation	Please provide any comments you may have on Chapter 6.0 Urban Principles
Miller Homes and Avant Homes	Miller Homes and Avant Homes	Mr Neil Morton	Savills	As a general comment, both Chapter 6 Urban Principles and Chapter 7 Urban Design Studies, provi development proposals for the allocated site which in our view goes beyond the role of the docum detail and some of the language used appears unnecessarily prescriptive. The final masterplan would the information is for illustrative purposes only and that other forms of design which also achieve lequally acceptable. Planning applications and their housebuilders who have strong track records of permitted an appropriate level of flexibility to develop their own designs where these would also a restricted by the "requirements" and "bars" of the masterplan. As paragraph 126 of the NPPF make their level of detail and degree of prescription should be tailored to the circumstances in each place variety where this would be justified." With this in mind, we do not provide another response to a information and specifications set out (we do however enclose a copy of previous representations site developers which should be taken forward as submissions to this consultation as the points re primary and secondary footpath/roads widths, homes zones, private drives, pavements, cycle rout parking, garages, boundary treatments, etc., other than to say that these are all matters which will planning application process and the masterplan, as design guidance, should not dictate or prescri also acceptable and achieve good design. Chapter
Nichola Davey				This housing allocation is not necessary and should stop. Any 'country park elements' should remain within the site already under construction and NOT day Newfield Meadow or the connecting green spaces by the addition of landscaping features, footpat lines'.
Nicola Smith				We DO NOT WANT IT!!!!!         WHY can't you build on areas where you have flatted hundreds of houses but not rebuilt? Keith Ro         only green space we have in Acklam and hundereds of residents rely on this being walking distance         Acklam Rd and levick Cresent is bad enough at peak times without further traffic. You have Acklam         corner from the meadow with 1200+ students that also use these roads. This is already a very busy         to it. What about adults and children's mental health?? Has the past year taught you nothing?? I th         wildlife and plenty of room to exercise and get much needed fresh air and been an absolute saviou         project has not considered anything but money. Looking at the plans there will be very little green         housing estate. Absolutely nothing like we have now. This is NOT ACCEPTABLE FROM ANYONE I KN         Dealer all all all all all all all all all al
Nicolas Mitchell				Would an underpass rather than the crossing planned avoid cars and people clashing as is the case know that needs cheering up and lighting maybe restoring but it this a pedestrian route over the Not sure that will enhance the appearance?

ovide a significant level of detail on the iment as guidance. In our view this level of yould benefit greatly by making it clear that e high quality development would be of delivering exemplary places, should be o achieve good design without being akes clear that within plans and SPDs:

ace, and should allow a suitable degree of all of the very detailed and lengthy design ns submitted by Lichfields on behalf of the remain valid), which includes items such as utes, crossings, housing mix and layout, vill be examined in detail as part of the cribe the final details where other proposals

lamage the area on Mandale Meadow, aths, cycle paths, play equipment or 'desire

Road or Marton Burn Road??? This is the nce. Pre covid the traffic on mandale Road, am Grange Secondary school round the usy junction without diverting more traffic think having a open greenspace with all the our to hundereds of local residents. This en left and it will be surrounding a road and KNOW WHO LIVES IN ACKLAM

se of the walkway under Trimdon Avenue. I ne road as in Coulby Newham?

Name	Organisation (where applicable)	Agent	Organisation	Please provide any comments you may have on Chapter 6.0 Urban Principles
Peter Davey				This housing allocation is not necessary and should stop. Any 'country park elements' should remain within the site already under construction and NOT dar Newfield Meadow or the connecting green spaces by the addition of landscaping features, footpat lines'.
Poppy Bowyer				Will privacy of the estate be compromised?
				Could the feeling of an encroaching motorway and public access put potential buyers off? No road through Mandale.
Rob Atkin Ronald Dennison				This plan clearly shows that this is not an open Country Park: it is a housing estate with 1500 home paragraph 1.3.1), with public-access open land to the west and east. Paragraph 1.3.2 calculates tha total development area. But some of this land is grass verge, urban trees, urban bushes etc - not "C I object to the building of houses within this Country Park.
Sofia Torre				On average a house with four to five bedrooms will have more than 2 cars, my 3 bedroom semi det the garage, on the drive and infront of the house. So you will restrict the number of cars a property the coffee, its going to be one mess, green land changed into a huge carpark.
Sonia Bowler				The description of the primary road suggests a width of 7.3m with a landscaped zone either side of a cycle path of minimum width 4.5m
				At the junction with the A1130 roundabout I would expect there to be some sort of pedestrian acc width of approximately 2m on either side of this.
				That would make a total width of the entrance road, accompanying landscaped zone, cycle path ar 21.8m!
				Will there be any of Mandale Meadow left?
				No road through  Mandale Meadow!
Stephanie Atkin				No road through Mandale Meadow.
Stephen Connors				Thoughts previously mentioned
Steve Gorman				With regards to the housing mix I would like to stress, we have a fabulous opportunity her to do so design. I don't want to see a mini Ingleby Barwick, by that I mean everything looks the same. I want in hand , Eco designed with the latest technology to not only make the home look attractive, but to appearance . Do we dare to be different???

damage the area on Mandale Meadow, baths, cycle paths, play equipment or 'desire

nes ("homes within a park", according to hat the Country Park consists of 53% of the "Country Park".

detached has to have 3 parking spaces, in rty will have, come on wake up and smell

of it with a minimum width of 3m and also

ccess to the site also so then a further path

and footpaths at the A1130 junction of

something different in the way of housing ant to see design and technology work hand t to be innovative as well in design and

Name	Organisation (where applicable)	Agent	Organisation	Please provide any comments you may have on Chapter 6.0 Urban Principles
Steven Brown				6.0 URBAN STRATEGY
				6.7 Parking
				Considerate parking design is essential throughout the
				development to minimise the impact of vehicles on the
				landscaped masterplan and urban design principles.
				What provisions will be made to deter cars parking on pavements like all the other new estates.
				6.0 URBAN STRATEGY
				6.11 Boundary Treatment Indicative Study
				Stainsby Hall Farm residents and adjacent new build should have at least had trees planted not jus
stewart jones				Agree
The Countryside	CPRENY			It is considered that the parking sections within section 6 and 7 of the 'Urban Strategy' chapters sh
Charity North				electric vehicle charge points. Not all houses will have garages with suitable charge points, therefo
Yorkshire CPRENY				to electric vehicles it is considered that thought should be given to how owners should charge veh
				frontage parking is being discouraged and landscape and boundary treatments are being proposed

just a basic timber fence

should include reference to the provision of efore, given the Government's commitment ehicles, especially in those areas where sed at a detailed level.

vehicular accidents and lung and heart damage from toxic emissions. It has been calculated that electric cars by 2040 so that is a lot of people's health the council will damage through Mandale is you do not need them on the existing open public green spaces. A spine road through Mandale is have deer, hedgehogs and a variety of small mammals on Mandale woodland and Farley Copse w protecting nature and willdife for the sake of residents and the planet. *p60,6.1, 30mph is far too fast for the new estate, it should be 20mph or less on all roads. 'Strated drivers see it as a form of a Brands Hatch race course. No Stainton Way Western Extension through Mandale meadow. "improving the future resilience of the local road network" This is not necessary as people will not the covid pandemic, more work will be done at home rather than commuting to an office. *p61, 6.2 It's interesting that the combined width of the multi use path and the green wedge in b enough to create a dual carriageway at some future date. Pual Clarke is on record as saying a dua is a significant increase in house building in South Middle/sbrough. MoRolad e, the *p63, 6.3. residents of the Ayresome ward do not want buses coming over the meadow and cert meadow. This is cocide. No road through Mandale. *p64, for a trud use path is not a good idea. *p66, 6.5, 1, it's hard to be ach wedget in beak and you subsolods generally have multiple cars and sh the front aspect of their homes. All new homes should have electric charge points for EVs at the free to the aspect of their homes. All new homes should have electric charge points for EVs at the for aspect of their homes. All new homes should have electric charge points for EVs at the for aspect of their homes. All new homes should have electric charge points for EVs at the form targage/stables via the back alleys. These days households generally have multiple cars and sh the front aspect of their homes. A	Name	Organisation (where applicable)	Agent	Organisation	Please provide any comments you may have on Chapter 6.0 Urban Principles
	Thomas Maunder				<ul> <li>*p60,6.1, 30mph is far too fast for the new estate, it should be 20mph or less on all roads. 'Strateg drivers see it as a form of a Brands Hatch race course.</li> <li>No Stainton Way Western Extension through Mandale meadow.</li> <li>'improving the future resilience of the local road network' This is not necessary as people will not the covid pandemic, more work will be done at home rather than commuting to an office.</li> <li>*p61, 6.2 It's interesting that the combined width of the multi use path and the green wedge in be enough to create a dual carriageway at some future date. Pual Clarke is on record as saying a dual is a significant increase in house building in South Middlesbrough. No Road through Mandale, a lo</li> <li>*p61/62, the paths around the estate are too wide and take up to much valuable green space.</li> <li>*p63, 6.3. residents of the Ayresome ward do not want buses coming over the meadow and certa meadow. This is ecocide No road through Mandale.</li> <li>*p64. the multi use path is not a good idea.</li> <li>*p65, 6.5.1, it's hard to see how pedestrians have priority on a 30mph road with no zebra crossing.</li> </ul>
No No/LD THROUGH M/ND/LE ME/LDOW/ WOODS.	Trevor King				We can't control what happens on privately owned land but we want NO ROAD THROUGH MANDALE MEADOW/WOODS.

dale meadow ensures public safety from at less than 50% of people will be using issions. You need roads on a housing estate, is dangerous for residents and wildlife. We which will die on the road. We need to start

egies' to slow traffic don't work as feckless

ot return to the same way of working due to

between the road and the path are wide al carriageway is a future possibility if there loop road to serve the new estate only.

rtainly not a bus hub in the middle of the

ngs. No road over Mandale meadow.

torian housing when people only had access should be able to access drives/garages from e front of their homes.

Name	Organisation (where applicable)	Agent	Organisation	Please provide any comments you may have on Chapter 6.0 Urban Principles
	Story Homes	Chris Smith	Lichfields	Urban Strategy Road Types 3.7 The document includes considerable detail in the specification for road types but then references on page 61 that "All designs will be developed in conjunction with Highway Designers & Transport Engineers to ensure quality for the future". It is therefore unclear if the proposed specifications in the Masterplan are technically sound. 3.8 Page 60 in the document refers to 'Manual for Streets 2' as the guidance which should be used as a basis to inform the internal layout. It is also unclear if the Masterplan supersedes the requirements in the Manual for Streets 2 guidance or if there is a hierarchy in which the Masterplan stands against other guidance documents. At the detailed design stage, there is likely to be conflicting information in the various guidance documents which should be avoided and simplified. 3.9 Pages 61-62 include the required road widths for the various road types. 6m for secondary roads and 5m for tertiary roads seems excessive when 4.7m tends to be the standard road width within residential layouts. The wider roads set out in the document also conflict with the text on page 60 which seeks secondary and tertiary roads to be designed to "naturally restrain vehicles speeds". Increasing the road widths beyond standard is unlikely to contribute towards this. 3.10 In addition, these specifications also exceed the road widths in the development which has already been completed in the southern part of the site. It would be logical for the Masterplan to deliver a consistent approach throughout the whole site. Crossing Points 3.11 Pages 64-66 set out the specifications for footpaths and crossing points. It is unclear if bus operators have had any input into these designs. For instance, as shown on page 65, there appear to be a number of crossing points on the primary road but it is important to
				<ul> <li>ensure these designs do not prejudice bus movements.</li> <li>Parking</li> <li>3.12 Page 68 states that:</li> <li>All properties must be provided with parking in accordance with the Tees Valley Design Guide &amp; Specification. In addition to these guidelines the following rules apply: <ul> <li>Regardless of size all houses must have a minimum of 2 designated parking spaces.</li> <li>Garages cannot be counted as a parking space.</li> <li>Integrated covered parking and open garages can be included within the parking provision.</li> </ul> </li> <li>3.13 There does not appear to be any justification to deviate from the Tees Valley Design Guide &amp; Specification and, as explained above, it is unclear if there is a hierarchy in which the Masterplan stands against other guidance documents. It also seems odd that garages cannot be counted as parking space whereas integrated covered parking and open garage type matrix with the garage types which will be acceptable within each part of the road hierarchy. Story Homes (and the wider Developer Group) does not agree with the approach to dictate the design principles to this extent. In complying with this matrix it could actually result in street scenes with very little variation or interest. It is standard practice for applicants to submit street scene images or visualisations of key areas within a development proposal and this would allow the Council to assess the appearance of a development proposal at the application stage. The Masterplan could instead encourage the submission of street scene visualisations for areas of the site to be agreed with the Council.</li> </ul>
				Boundary Treatments 3.15 Pages 70-73 details the approach for boundary treatments. Whilst the designs on page 70 are logical, page 71 includes some feature wall examples with holes (in walls) and missing panels (in fences). 3.16 Story Homes (and the wider Developer Group) does not consider that this will be effective in practice. Boundary treatments essentially serve a purpose to define and provide privacy to private spaces and, if implemented, these holes are likely to be covered up. 3.17 If these designs are to be retained in the Masterplan, it should be made explicit that they are optional and not mandatory.

## Question 8 – Please provide any comments you may have on Chapter 7.0 Urban Strategy Studies

Name	Organisation (where applicable)	Agent	Organisation	Please provide any comments you may have on Chapter 7.0 Urban Strategy Studies
Aji Varghese		Aji Varghese		Good
angela barber				AS a resident of this area, I fear my house value will lower so close to this new road. There will be No where to walk my dog There would be Little or no space for children to play safety in area An area to exercise my self and enjoy picnics with the family Local wild life will loose there home and endangered species plants and animals will loose there env Why should be suffer ill health because of further pollution We pay council tax for green space- will our council tax lower-expect not Increased noise during the day and night- lack of sleep and depression result All you want to do is provide new access road to the estate- why cannot they come around down do always has happened. I feel the new road will increase traffic into Middlesbrough through our area. I do not want or need the road as I do not drive- I doubt it will be included on the bus route, so it do In fact everything about it is BAD
Angela O'Byrne				Hands off our meadow!
Barry pinkney				Country park no
Ben Stephenson	Persimmon Homes Teesside			<ul> <li>Section 7.1.3 Secondary Road Condition 1</li> <li>There are discrepancies between what is explained within the text, what has previously been explained respect of Secondary Roads and what is shown in the section drawing accompanying the text in relawidths and shared footpath surfaces widths. The Masterplan should be clear in its expectations.</li> <li>Section 7.1.6 Home Zone Condition Usually as the priority of the road reduces within the hierarchy so does the width of the street to creare to encourage slower vehicular speeds. As evidenced by the various section drawings the hiera Persimmon Homes would query whether this is intentional. Section 7.2.4 Landscape Edge Condition 4 Whilst it is appreciated that this section aims to primarily deal with the transition of properties arou image and section drawing fail to identify how suitable parking provision can be integrated within the gardens of 4m in depth will be acceptable on plots fronting out over the public open space.</li></ul>
Carol Newmarch				I object to the whole plan

nvironment

downside and Acklam road instead as ea. does me no good.

lained earlier within the document in elation to parking requirements, verge

create more enclosed, pedestrian focused erarchy is this case is expected to widen.

ound a corner with the open space, the this arrangement. It suggests that rear

Name	Organisation (where applicable)	Agent	Organisation	Please provide any comments you may have on Chapter 7.0 Urban Strategy Studies
Chris King				Roads (Circulation and Access)
				A series of studies have been undertaken to give examples for application of the varying road hierar
				in relation to defining the development. The extent
				of possible applications haven't been exhausted but
				begin to set a standard of guidance that is acceptable
				for developments. Further options can be developed
				alongside this guidance to be reviewed by Middlesbrough Council.
				I understand that this is largely concerned with details within the proposed development but the ec
				project interacts with neighbouring areas. Information on such access points, such as the one with informative.
Christine King				We can't control what happens on privately owned land but we want
				NO ROAD THROUGH MANDALE MEADOW/WOODS.
Christopher Bieda				AS PER THIS QUOTE FROM THE DOCUMENT
				"Where building frontages face on to a Primary Road,
				there should always be a private access road or
				shared surface access set back from the Primary road
				behind a min 6m landscaping zone. This landscaping
				buffer will create separation so no dwellings can be
				access directly from any Primary Road. No front of
				house parking is permitted in these areas, all parking should be in-curtilage."
				Housing already faces onto the main road so this point is both out of date and irrelevant. Thus the rand acceptable. A reduction in speed limit is required.
Claire Boyd				We can't control what happens on privately owned land but there should be NO ROAD THROUGH MANDALE MEADOW/WOODS.
Claire Di Cicco				No to a road.
CLAIRE KANE				The pictures are misleading it will be a black tarmac road for people to speed up and down destroyi
				have foxes owls and bats around the area that are walking and flying around our 40 + year old estat
				destroyed by the new houses on Jack Simon Way estate
Claire Wilks				No road

archies
edges also include those areas in which the h Mandale would have been most
road study cannot be considered complete
Toad study cannot be considered complete
ying the habitats and wildlife - we already ate because they have had their habitats
,

Name	Organisation (where applicable)	Agent	Organisation	Please provide any comments you may have on Chapter 7.0 Urban Strategy Studies
Colin and Morag Bailey				<ul> <li>*p76 7.1.1. There should be no primary road through Mandale meadow.</li> <li>'Where building frontages face on to a Primary Road, there should always be a private access road of Primary road behind a min 6m landscaping zone.' This is a good strategy for the aesthetics of an est wildlife refuge and as green coridoors they are really not sufficient, 15 to 20m would be more realis *p84, 7.2.1. New homes should have green energy heating as standard as it will not be possible to I (2025), this should be done before drives are constructed.</li> <li>*p86, not keen on drives behind houses, many people will not be prepared to pay a high price for a 10m rear garden is very small, they ought to be larger.</li> <li>*p90, 7.3. and 7.3.1 there should be no nodal points on Mandale meadow. No spine road through I *92, it's not a good idea to have car parking in or next to back gardens because of toxic pollution in</li> </ul>
Emily quinnt				No road necessary. Do you want people and animals to get run over?
Francine Kenny				Yes to Country Park Yes to houses yes to road
Gill Mollard				This housing allocation is not necessary and should stop. Any 'country park elements' should remain within the site already under construction and NOT dam Newfield Meadow or the connecting green spaces by the addition of landscaping features, footpath lines'.
Helen McGregor				Instead of the primary road cutting through Mandale meadow and woods, I suggest it is built at a lo development which would not interfere with the housing plans. This would also preserve the cheris Mandale roundabout.
Hilary Morley		Hilary Morley	Resident	Refer to chapter 1.0
lan Marron				Under sectio 7.1 page 75 remove reference to North and show proposed 2nd South link primary roa farm. Adjust figures/ diagrams to remove any link to Mandale Road.
jamie barber				frankly, none of this should go ahead. you're planning to destroy natural green space and animal ha Middlesbrough.

or shared surface access set back from the state but not sure it is sufficient for a istic.
b buy new gas boilers in just four years time
a new home with shared rear parking. A
n Mandale meadow. n private seating areas.
mage the area on Mandale Meadow, ths, cycle paths, play equipment or 'desire
loop round the edges of the new rished wooded and meadow area near the
oad onto B1363 adjacent Stainsby hall

habitats that are at a premium in

Name	Organisation (where applicable)	Agent	Organisation	Please provide any comments you may have on Chapter 7.0 Urban Strategy Studies
janice slater				Urban strategy studies roads 7.1 potential expansion position
				An extension to the proposed road may be required to serve the site as a whole, accessing the site f to AREA TRAFFIC ASSESSMENTS AND CONSULTATION WITH THE HIGHWAYS. As highways have already been consulted with and the SWWE road has been confirmed necessary s gleaned If it hasn't then highways has not completed its site assessment and this consultation is a unnecessary . If highways has completed its assessment then this information should be available no myself are given the whole information regarding to the roadits extension and, or potential width In the consultation report from Lewis Young dated 23/1/19 Stainsby draft it was mentioned that one of the positives from the event consultation was that officers were able to tackle the misinformation that the SWWE would be dual carriageway. It was also stated that the proposed width of the SWWE road was 7.3 metres. Could confirmation of these two statements be forthcoming to allow the public to actually visual especially with reference to the item above which is in the new plan and refers to extension of the n Referring to traffic speeds within the country park and housing estate As the whole of Middlesbrough has undergone a 20 MPH speed limit in All residential areas which Is it correct in assuming that this whole estate(especially as it is not only a family housing estate bu enjoyed by residents and locals and visitors )will also be a 20 MPH zone throughout the whole ar all this information should be made available to the public prior to any formal acceptance of the Sta
Jill Hadfield				No road through Mandale Meadows

e from its northern boundary. This is subject
surely this information has already been s actually premature and therefore now and I request that the public and th prior to the acceptance of this plan.
alize the extent and size of the road e new road.
ch is now also enforceable. but will also be a well visited country park area.??????? tainsby country park master plan.

Name	Organisation (where applicable)	Agent	Organisation	Please provide any comments you may have on Chapter 7.0 Urban Strategy Studies
Joanne Mitchell				The A19 has already been widened at some cost in terms of physical and mental health and the gene which require resolution regarding noise and air pollution and ought not to be made worse still by the second seco
				The road would destroy the meadow.
				These sad plans they have to ruin one of the most beautiful parts of Middlesbrough not to mention
				without the meadow. Greenspaces are very precious and need to be kept as they are. Years of conse
				invested. People moved close to the meadow being given to understand it is protected, a greenbelt
				may ever take place. It may never have been a designated greenbelt but it was the subject of a Deed
				to the people of Middlesbrough in perpetuity. A road is being planned through the meadow to servi
				At the end of the day destroying a pristine meadow which is rich in biodiversity and has never been
				nothing short of ecocide and vandalism and makes a laughing stock of the council's One Planet Living
				There was always another option, the 'developers' could create an estate loop road similar to the or
				The council has stated they won't even pay local residents a penny in compensation for taking our p
				to increased air and noise pollution, damaging our health.
				the disruption, destruction, the irreparable damage, and the blatant disregard for people who have
				during many years in the care and preservation, and who will have their lives destroyed, just beggar
				constant excessive traffic noiseand the pollution inflicted upon them. To think that there are those
				and the understanding, or thought and consideration for people who use the meadow and those wh
				The residents in the Ayresome ward would no longer be able to access Mandale meadow from Man
				the Ayresome ward, including those of us who live a 2 minute walk from the current entrance to Ma
				involve walking straight across two lanes of the proposed roundabout. The road on OUR meadow st
				issue. All this nonsense about "you are getting extra greenspace" is an insult when you are planning
				accessing OUR green space.
				The remarkable thing about this is some of the language used in the document to describe the prop ecosystem" etc when one already exists that will be destroyed by the building of so many houses. The second
				on land which has been polluted by herbicides, pesticides and pollution from the building process w
				is genuinely a diverse ecosystem containing Red and Orange endangered species marked on this ma
				because the map and the legend were included in the Greenstuff response to the 2018 LP.
				The area is home to rare species flora and fauna, which have taken decades to fully establish, all of t
				The faux manufactured country park, cannot, and will never, as if by magic, replace this.
				Mandale Meadow is well used and loved by many, an accessible place in which we are able to walk
				Residents currently suffer excessive noise and air pollution levels 24/7 owing to the proximity of the
				in any way acceptable to bring yet another road even closer to homes.
				When the A19 was widened residents received compensation for the loss in value of their homesb
				routed even closer we are told we would not receive any such award for all of our lossesthe loss of
				health These of course can never be compensated for. It is not what we want.
				The notice delivered to each resident shows a basic outline of the area concerned, part of which is N
				The notice gives the impression that the entire area will be Country Park, along with which would co
				called Relief Road, to 'relieve' congestion on the A19 and serve the 1700 new homes. The plan actu
				Meadow which would discharge traffic onto Mandale Road, at a junction adjacent to residents home
				situated, actually at the foot of their gardens.

neral well being of residents. Issues exist this imposition.

n the habitat of wildlife that will disappear iservation and preservation work has been It where no building or any development ed of Covenant, the land having been gifted vice a housing estate.

n 'treated' with pesticides and herbicides, is ing and green strategies.

one at Trimdon.

public amenity from us and subjecting us

ve lived here and who have been involved ars belief. Residents already suffer the use with the power who lack the empathy who live close by is unbelievable. andale Road.It will impossible for people in Andale meadow is because it would

stopping us accessing OUR meadow is the g something which prevents us from

posed plan: "To create a diverse The plan to create this "diverse ecosystem" while destroying a pristine meadow which nap of Mandale meadow. They know this

f this would be destroyed.

k and relax. ne A19...how can it possibly be considered

but despite the proposed road being of peace, and of mental and physical

Mandale Meadow at the top of the 'plan'. come 1700 houses, not forgetting the so tually shows the road through Mandale mes where the current car park is now

Name	Organisation (where applicable)	Agent	Organisation	Please provide any comments you may have on Chapter 7.0 Urban Strategy Studies
John and Janet				Urban strategy – Roads, circulation and access p60 / Urban strategy studies p75
Roebuck				<ul> <li>There is no reference to traffic volumes likely to use the primary road, either from the north or the</li> <li>Does the initial stretch of the Jack Simon Way meet the requirements set out in paragraph 6.1. Prifeatures and landscape features, given that there is no separate cycle path</li> <li>Does the initial stretch of the Jack Simon Way, comply with the Primary Road Condition 1 set out of be made to that part of the road, to address any shortcomings identified?</li> </ul>
				Bus linkages
				<ul> <li>There are no bus stops shown in relation to the existing development on Jack Simon Way. Do the development meet this requirement of being within 400m?</li> <li>Please explain how a bus priority road will work in relation to the Primary Road, given it is a single</li> <li>Does the plan allow for Bus lay-bys to be provided on the Primary Road?</li> </ul>
John David Duffy				This bit is great because it provides codes that developers will need to abide by. I am not that interest to purchase a property in this area, but I will be using the green open space provided by the develop
Judith Harbron				No development
Judith Maunder	Friends of Mandale, Greenstuff, resident very local to Mandale Meadow			concept: the more green spaces around housing the better but the planting should have some prop p90. a lot of semi mature trees and native shrubs should be planted from the outset.
Julia Povey				We can't control what happens on privately owned land but there should be NO ROAD THROUGH MANDALE MEADOW/WOODS.
Julie Riley				NO ROAD THROUGH MANDALE
Kabaser Ajaib	Retailing	Kabaser Ajaib	Retailing	No through road
Keith Russell	Ŭ	,	Ŭ	No road through Mandale Meadow
Keith Young				No road through Mandale, you can do what you like on the private land
Leah Davey				This housing allocation is not necessary and should stop. Any 'country park elements' should remain within the site already under construction and NOT dam Newfield Meadow or the connecting green spaces by the addition of landscaping features, footpath lines'.
Liam Harris				Please see sheet 1
Linda Barker				This housing allocation is not necessary and should stop. Any 'country park elements' should remain within the site already under construction and NOT dam Newfield Meadow or the connecting green spaces by the addition of landscaping features, footpath lines'. This site allocation will cause SIGNIFICANT detrimental impacts to the existing wildlife site at this loc

he south access points rimary, including gateway and crossing
t on page 76? If not, are alterations going to
e dwellings on the initial stage of the
e carriageway?
rested in this section as I will not be looking opment of these houses.
north wild along onto far the calls of wildlife
perly wild elements for the sake of wildlife.

amage the area on Mandale Meadow, aths, cycle paths, play equipment or 'desire

amage the area on Mandale Meadow, aths, cycle paths, play equipment or 'desire

location.

Name	Organisation (where applicable)	Agent	Organisation	Please provide any comments you may have on Chapter 7.0 Urban Strategy Studies
Lynn Blagg				Leave site as it is to enable residents and others to use it in its natural state for exercise and pleasur habitats and ageing flora and fauna and avoid excess traffic in the area.
M. E. Bailey				<ul> <li>*p76 7.1.1. There should be no primary road through Mandale meadow.</li> <li>'Where building frontages face on to a Primary Road, there should always be a private access road of Primary road behind a min 6m landscaping zone.' This is a good strategy for the aesthetics of an est wildlife refuge and as green coridoors they are really not sufficient, 15 to 20m would be more realis</li> <li>*p84, 7.2.1. New homes should have green energy heating as standard as it will not be possible to b (2025), this should be done before drives are constructed.</li> <li>*p86, not keen on drives behind houses, many people will not be prepared to pay a high price for a 10m rear garden is very small, they ought to be larger.</li> <li>*p90, 7.3. and 7.3.1 there should be no nodal points on Mandale meadow. No spine road through N</li> <li>*92, it's not a good idea to have car parking in or next to back gardens because of toxic pollution in</li> </ul>
Malcolm Chilvers				Like many people I have neither the time nor inclination to be able to read and absorb the information yourselves who are being paid to do it.
Malcolm Watson				please see comments in attached file
Matthew Shippey				Don't want this. I walk in mandale meadow. Middlesbrough is lacking in green space and you want housing. Middlesbrough Council you are a disgrace.
Michelle Hedger				No road through Mandale Meadow. Use the loop road option. If a road needs to be there make it a cannot play near the huge 30mph road planned. They can play now in the meadow. They will be hit don't put all the footpaths in. We like to follow the natural winding dirt tracks. There is only lip servi paths. It's beautiful, muddy and filled with nature.
Mike Conyard				Of all of the areas of waste land in Middlesbrough which are ripe for regeneration, why choice an ar redevelop along the river?? Wouldn't that make more sense?
Miller Homes and Avant Homes	Miller Homes and Avant Homes	Mr Neil Morton	Savills	See comments above and enclosures in relation to Chapters 6 and 7.
Nichola Davey				This housing allocation is not necessary and should stop. Any 'country park elements' should remain within the site already under construction and NOT dam Newfield Meadow or the connecting green spaces by the addition of landscaping features, footpath lines'.

### ure and avoid destruction of wildlife

d or shared surface access set back from the estate but not sure it is sufficient for a listic.

buy new gas boilers in just four years time

a new home with shared rear parking. A

Mandale meadow.

in private seating areas.

ation contained in all these chapters unlike

nt to build a road through to facilitate new

a narrower road of 20mph. My children nit by a car in this 'country park'. Please rvice paid to these. We don't want artificial

area of beauty to destroy? Why not

amage the area on Mandale Meadow, hths, cycle paths, play equipment or 'desire

Name	Organisation (where applicable)	Agent	Organisation	Please provide any comments you may have on Chapter 7.0 Urban Strategy Studies
Nicola Smith				We DO NOT WANT IT!!!!! WHY can't you build on areas where you have flatted hundreds of houses but not rebuilt? Keith Roa green space we have in Acklam and hundereds of residents rely on this being walking distance. Pre of Rd and levick Cresent is bad enough at peak times without further traffic. You have Acklam Grange S the meadow with 1200+ students that also use these roads. This is already a very busy junction with about adults and children's mental health?? Has the past year taught you nothing?? I think having a plenty of room to exercise and get much needed fresh air and been an absolute saviour to hundered considered anything but money. Looking at the plans there will be very little green left and it will be Absolutely nothing like we have now. This is NOT ACCEPTABLE FROM ANYONE I KNOW WHO LIVES I
Peter Davey				This housing allocation is not necessary and should stop. Any 'country park elements' should remain within the site already under construction and NOT dama Newfield Meadow or the connecting green spaces by the addition of landscaping features, footpaths lines'.
Poppy Bowyer				Is the amount of bus stops within the estate too ambitious?
				Will the area be able to comfortably manage the potential volume of traffic moving through it?
				Has the amount of traffic that may use the through road at peak times been considered?
				Will permeable paving, roads and driveways be used?
				Will greenery and the ponds be the mains sources of drainage?
				Will feature walls be used for privacy or screening?
				The design for the street lined green zones, have these been calculated for the project and the1500
				Will all the green edging and open spaces (even on private drives) be council property and responsib
				Will care be taken to not over manage green zones?
				420 places within the school and nursery. Was this a good plan? Does this provide a suitable solution With the potential for a much larger volume of applications of children from the estate will this created with the potential for a much larger volume of applications of children from the estate will the created with the potential for a much larger volume of applications of children from the estate will the created with the potential for a much larger volume of applications of children from the estate will the created with the potential for a much larger volume of applications of children from the estate will the created with the potential for a much larger volume of applications of children from the estate will the created with the potential for a much larger volume of applications of children from the estate will the created with the potential for a much larger volume of applications of children from the estate will the created with the potential for a much larger volume of applications of children from the estate will the created with the potential for a much larger volume of applications of children from the estate will the created with the potential for a much larger volume of applications of children from the estate will the created with the potential for a much larger volume of applications of children from the estate will the created with the potential for a much larger volume of applications of children from the estate will be applied with the potential for a much larger volume of applications of children from the estate will be applied with the potential for a much larger volume of applications of children from the estate will be applied with the potential for a much larger volume of applied with the potential for a much larger volume of applied with the potential for a much larger volume of applied with the potential for a much larger volume of applied with the potential for a much larger volume of applied with the potential for a much larger volume of applied with the potential for a much larger volu
				Does this address the issues of suitable schooling faced within the area for many years now? Or cou overcrowding within the area? What are all the alternatives?

bad or Marton Burn Road??? This is the only e covid the traffic on mandale Road, Acklam e Secondary school round the corner from thout diverting more traffic to it. What a open greenspace with all the wildlife and eds of local residents. This project has not be surrounding a road and housing estate.

mage the area on Mandale Meadow, hs, cycle paths, play equipment or 'desire

00 homes or is it a generic design idea?

sibility?

ion to the brief? eate problems further down the line?

uld this lead to further problems of

Name	Organisation (where applicable)	Agent	Organisation	Please provide any comments you may have on Chapter 7.0 Urban Strategy Studies
Rob Atkin				No road through Mandale.
Sofia Torre				encourage ownership of the public realm : excuse me we had that area for the people of Middlesbro what you wanted. The only way you are going to encourage ownership is to have high walled and ga not pick up litter, but hey ho initially you will have the service and then remove it becuase its not co revenue you are going to make, what about our streets, we have residents doing your job. Frontages so that the green open space feels like it isn't limited to outside of the development lines green space not only for non diverse residents but cluttered with a polluting spine road
Sonia Bowler				The primary road and pathways appear to be extremely close to the exiting properties near the junc
				No road through Mandale Meadow!
Stephanie Atkin				No road through Mandale Meadow.
Stephen Connors				Thoughts previously mentioned
stewart jones				Agree
Thomas Maunder				*p76 7.1.1. There should be no primary road through Mandale meadow.
				<ul> <li>'Where building frontages face on to a Primary Road, there should always be a private access road o Primary road behind a min 6m landscaping zone.' This is a good strategy for the aesthetics of an est wildlife refuge and as green corridors they are really not sufficient, 15 to 20m would be more realist *p84, 7.2.1. New homes should have green energy heating as standard as it will not be possible to b (2025), this should be done before drives are constructed.</li> <li>*p86, not keen on drives behind houses, many people will not be prepared to pay a high price for a 10m rear garden is very small, they ought to be larger.</li> <li>*p90, 7.3. and 7.3.1 there should be no nodal points on Mandale meadow. No spine road through N *92, it's not a good idea to have car parking in or next to back gardens because of toxic pollution in parking in the park of the agond idea to have car parking in or next to back gardens because of toxic pollution in parking in the park of the agond idea to have car parking in or next to back gardens because of toxic pollution in parking in the park of t</li></ul>
Trevor King				We can't control what happens on privately owned land but we want NO ROAD THROUGH MANDALE MEADOW/WOODS.
Val Young				No road through the meadow
	Story Homes	Chris Smith	Lichfields	Urban Strategy Studies 3.18 Pages 76-88 include images and sections for the various road types and landscaped areas within principles are generally logical, the measurements and widths should be removed from the sections for this stage of the design. 3.19 As set out above, it is clear that the roads will be designed in conjunction with Highway Designer need to specify the road widths. There is also no justification to apply a measurement to the size of There needs to be an acceptance that some details can only be established at the detailed design sta application.

prough and when we said no, you still did gated with a security patrolling. People will cost effective and not part of the £3million
es. We had that now you are cluttering our
nction of Heythrop Drive and the A1130!
d or shared surface access set back from the estate but not sure it is sufficient for a istic. o buy new gas boilers in just four years time
a new home with shared rear parking. A
n Mandale meadow. n private seating areas.

thin the development. Whilst the design ons so that they remain sufficiently indicative

gners & Transport Engineers so there is no of the dwellings and gardens.

stage through the preparation of a planning

### Question 9 – Please provide any comments you may have on Chapter 8.0 Masterplan Summary

Name	Organisation (where applicable)	Agent	Organisation	Please provide any comments you may have on Chapter 8.0 Masterplan Summary
Aji Varghese		Aji Varghese		Good
Allison Gibbons				An alternative road must be considered as the destruction of Mandale Meadow is not only criminal b Our green spaces are so limited in Middlesbrough. Our children have a right to protect these areas for Wildlife conservation is surely to be of paramount importance
				Mandale road is a traffic jam every day and will be intolerable for existing residents. Middlesbrough C this.
Amanda Stevenson				If this development must go ahead, please try to ensure there is minimal impact on the Medow. It does should be protecting the diminishing number of green spaces left in the borough, not developing the
Andrea Spooner				The overall masterplan does not fit the area suggested, the local community use the existing area with To build yet again on natural habitat eliminating the health benefit it provides is criminal. Health statist extremely poor with lower than average life expectancies. To further increase air pollution in a depriv health conditions such as asthma , heart disease and strokes in my eyes is not acceptable whatever the concentrate on regenerating the town centre and local area to make that a more attractive and vibrat both live and socialise. This is what makes a town a city, not a town that you dare not walk in. Visit ot centre are more expensive rather than being no go areas , boarded up. The council need to have a go needs and more housing on an A road is not the way to go. Regenerate deprived areas, build a city, th congested nightmare which is what this will become. Traffic on Mandale road is already unacceptably A174 or A66 or A19 (yes those 3 busy roads already all circling Acklam) then most of Middlesbrough g vehicles then navigate that! Disgusted that these are your plans for a green open space and hope you who pay their council tax and so should be heard.
Andy Brown				No buildings of any kind on Mandale field & no new road!!

l but will break environmental laws. for their future.

Council please support your community on

doesn't need paths and roads, the Council hem.

with all of the health benefits that provides. atistics in Middlesbrough are already prived area where residents already suffer r the cost. Middlesbrough Council should orant area to attract people to the town to other cities , house prices closer to the city good hard look at what Middlesbrough , theatres, a good traffic system not a bly busy and if there is an accident on the h grinds to a halt. How do emergency you listen to the people of Middlesbrough

Name	Organisation (where applicable)	Agent	Organisation	Please provide any comments you may have on Chapter 8.0 Masterplan Summary
angela barber				AS a resident of this area, I fear my house value will lower so close to this new road. There will be No where to walk my dog There would be Little or no space for children to play safety in area An area to exercise my self and enjoy picnics with the family Local wild life will loose there home and endangered species plants and animals will loose there envir Why should be suffer ill health because of further pollution We pay council tax for green space- will our council tax lower-expect not Increased noise during the day and night- lack of sleep and depression result All you want to do is provide new access road to the estate- why cannot they come around down dow has happened. I feel the new road will increase traffic into Middlesbrough through our area. I do not want or need the road as I do not drive- I doubt it will be included on the bus route, so it does In fact everything about it is BAD
Angela O'Byrne				Hands off our meadow!
Barbara Keville				It all looks good on paper but some of us have to live with it. I cannot see how all theses houses, roads built in such a small areaanother Ingleby Barwick.
Barry pinkney				No to country park
Ben Stephenson	Persimmon Homes Teesside			Summary As set out above there are a number of areas of the Masterplan Document, particularly in respect of p in order to ensure a justified, implementable guide is created to inform the future development of the The overall impact this Masterplan is to raise the design bar for applications on the site and whilst via for the allocation as part of the 2014 Local Plan adoption, the additional financial burdens identified in tested cumulatively with all other requirements and the impact upon delivery is not known. It is for the SPDs should not be used to add unnecessarily to the financial burdens on development. We would therefore recommend that viability testing is undertaken and published before the docume
Bethany Thatcher				I think the existing access via Jack Simon Way needs to be looked at as a priority. As mentioned in the road is not wide enough to accommodate large amounts of traffic (particularly as the link road is not e development is already very large and has just this one entrance via Jack Simon Way. The roundabout re-shaped (or the lanes revised) to allow safer access.
Brad Raistrick				Hideous. Please spend the capital on something worth doing.
Brian Casson				It is a sham to call this housing development a 'country park'. The country park already exists and will I object to the building on green spaces in a town where we already have one of the smallest percenta also object to the subterfuge and deception in attempting to describe a new road and housing develo
Carol Newmarch				I object to the whole plan

vironment

ownside and Acklam road instead as always

pes me no good.

ads ,school, hub, car parks paths etc can be

of parking, which we feel should be clarified the site.

viability testing has already been undertaken d in the draft Masterplan have not been r this very reason that the PPG makes it clear

ment is formally adopted.

the previous section, the entrance to the ot expected to be completed until 2027). The out at the entrance to the estate needs to be

vill be cut in half by the spine road. Intages of green spaces in the country, and I elopment as a country park.

Name	Organisation (where applicable)	Agent	Organisation	Please provide any comments you may have on Chapter 8.0 Masterplan Summary
Catherine Howell (Boyle)				8.3.2 SWWE This road is required to relieve traffic caused by the development. If the development was no not be required. Is a more sustainable option, given the changing parameters of the climate crisis, to prove transport, cyclists and pedestrians? What is the anticipated change in road usage by 2027 and beyond, and
Charles Rooney				The Masterplan is almost exactly the same as previous plan already consulted upon
Chris King				'Strategic Highways/Transport
				The Local Plan identified the need for strategic highways improvements to enable the delivery of the
				housing allocations contained within it. This included
				the Stainton Way Westward Extension (SWWE), and
				the Longlands to Ladgate Link Road (LLLR). The realisation of these two schemes will provide the necessary be delivered
				in full. All residential developments are expected to
				make a contribution towards the delivery of these
				schemes. The provision of the SWWE is also key
				to opening up the Stainsby site for development as
				it also acts as the main distributor road serving the
				housing.'
				It would be interesting to know what the estimated traffic flow would be in respect of entrance and exit to access points when completed and fully operational, clearly from my perspective from the Mandale side.

was not to take place then the road would to provide the SWWE as only open to public ond, and how has this been factored in?

cessary mitigation to enable the housing to

d exit to the project from the two main e side.

Name	Organisation (where applicable)	Agent	Organisation	Please provide any comments you may have on Chapter 8.0 Masterplan Summary
Christine King				<ul> <li>The natural greenspace of Mandale meadows and woods should be preserved. The natural habitats i exist there cannot be replaced by the proposed so-called 'country park'. Having looked in detail at th way be a 'country' park : its design shows a town park, with numerous paths and cycle paths cutting green patches of grass. Any manufactured open spaces will not sustain the wildlife that exists now in small trees cannot compensate for the loss of semi-mature trees and the habitats they provide. In th now have about creating an imbalance in our ecosystems, it is unacceptable and unforgivable to dest way for housing and roads, when there are alternative solutions.</li> <li>The increased traffic caused by the proposed road will bring further air pollution and noise pollution. Air pollution of respiratory problems and can exacerbate the conditions of people who already suffer from such come for the welfare of its residents and the future residents of the town – our children. The death of the found to be caused by air pollution, should move all councils into finding alternative solutions to new air pollution.</li> <li>The planned 'quiet areas' will never provide the peace and tranquility and consequently the benefits greenspace like the meadows can. The current pandemic should have taught us all that these spaces health and well-being.</li> <li>The area of Mandale meadows is publicly owned; it belongs to the people of Middlesbrough. A deed mean that we will always be able to enjoy its beauty and the creatures that depend on it for their hal children of Middlesbrough should be able to continue to enjoy a natural greenspace with their childr have manmade parks like Albert Park and other similar parks in the town with mown greens and path something we have to travel miles to experience and enjoy!</li> <li>We can't control what happens on privately owned land but we want NO ROAD THROUGH MANDALE MEADOW/WOODS.</li> </ul>
Christopher Bieda				I am happy with the Master plan except for the highlighted points on the road network. If these are a plan and give my full support.
christopher Eddon				<ul> <li>i feel that all you are doing here is building a road to ease congestion then building the houses to pay congestion by building these houses so its a never ending circle with the only added bonus of you cremore headaches to follow.</li> <li>so why dont you just scrap the whole idea if you cant afford it or think of better ideas to improve the tram system.</li> <li>the river tees needs a new crossing but its already a bit stuck for space to use so why dont you build a come and go ill leave that to you because thats what you get paid for.</li> </ul>

s it provides and the flora and fauna that the plans for the country park, it will in no g through small patches of small, mown in natural meadow land. Newly planted the current climate and the knowledge we estroy these natural habitats only to make

n. The council should be aiming to improve a can cause people to suffer from a range of nditions. The council have a responsibility e 9 year girl in London, whose death was ew roads that would certainly create more

s are) and the speed that traffic will travel at

ts to mental health that a natural, open es are more important than ever for our

d of covenant, given in perpetuity, should abitat should always be able to do so. The dren and thier grandchildren etc; we already aths. Natural greenspace shouldn't be

e addressed I would be happy to approve the

ay for this road and then adding to the reating more council tax on the back of

ne traffic situation in the area maybe like a

a tunnel under it instead, where it will

Name	Organisation (where applicable)	Agent	Organisation	Please provide any comments you may have on Chapter 8.0 Masterplan Summary
Claire Boyd				Mandale meadow/woods is a very precious green space that should be preserved. The natural species the so called 'country park'; and change to the meadow will result in a change in habitat that cannot so There are alternative solutions that could be proposed in order to keep the meadow road free. Increased traffic will lead to way more traffic, noise and light pollution and lead to a potential increase meadow who bought traditional housing near to the meadow under the promise of a covenant to prove responsibility to protect it's residents. after all, they were elected in by them. Any increase in traffic may lead to more deaths on the roads of wildlife and deem it unsafe for childre something that is enjoyed there currently. I played a huge part personally in the current pandemic as a frontline NHS worker and found peace ar mental health. I know others have very similar feelings. Natural green spaces are vital for future gener contrived, heavily managed areas such as a current parks. Please reverse this decision and keep Mandale Meadow (or 'Ottos field' as our family affectionately care
Claire Di Cicco				You need to go back to the drawing board as this is not a MASTER plan. It's a plan that is going to dest
CLAIRE KANE				The pictures are misleading it will be a black tarmac road for people to speed up and down destroying have foxes owls and bats around the area that are walking and flying around our 40 + year old estate l destroyed by the new houses on Jack Simon Way estate
Claire Wilks				Part of the Governments 25 Year Environment Plan, targets highlighted are: clean air, thriving plants a policies focus on recovering nature and enhancing the beauty, heritage and engagement of the natura road through the natural and unspoilt landscapes, completely goes against what the governments pla trees takes many, many years to develop and build up. The air pollution will increase from traffic whic for cleaner air. The housing is not happening and the road is not needed to develop these plans any more. The Local highways improvements' to enable housing to be developed. The houses are not being developed so the road will support traffic build up on the A19 leading onto the A174, is delusional. There will be more be road as well as all of the already mentioned hazards such as air pollution, noise pollution and accident As mentioned by the current prime minister at the time in their Environment Plan, 'Our natural enviror For the current and future residents of Middlesbrough, this area needs to be kept unspoilt, untouched explored freely and naturally.

ies that exist there cannot be replaced by t support the species present currently.

ase in respiratory for those local to the protect it. The local council has a

ren to play or dogwalkers to frequent it;

and solace at the meadow, so vital for my nerations of Middlesbrough residents, not

call it) and Woods untouched.

estroy a valuable, much used greenspace!

ing the habitats and wildlife - we already te because they have had their habitats

s and wildlife and to reduced flooding. Their ural environment. This proposal to build a plans are. Once habitats are lost, planting nich also will not meet government targets

al Plan identified the need for 'strategic to the road is not needed. The idea that the bottle necks created along the proposed ent problems.

ironment is our most precious inheritance'. ed and undeveloped a a to be enjoyed and

Name	Organisation (where applicable)	Agent	Organisation	Please provide any comments you may have on Chapter 8.0 Masterplan Summary
Colin and Morag Bailey				The masterplan fails to address all the concerns lodged with the council over a road through Mandale early stage of planning and can be discarded it is the option the council should go for, the road should has the evidence to justify a change in direction so should have no fear of a legal challenge. The coun Climate Emergency plans, One Planet Living and a Zero Carbon policy. Given that ONS data suggests a over the next decade, the number of houses planned for the new estate is excessive and all new hous the considerable amount of brownfield sites Middlesbrough has.
				<ul> <li>p10. A loop road through the new estate will be perfectly adequate, an exit point on the A1130 is not to be reduced as the LP provides 1,342 dwellings over expected needs and most of these can be delive p10. Flood risk will be increased by too much building on farm land which currently acts as a soakawa p11, site access - A road is not needed at Mandale to exit onto the A1130, there should be a loop road purchasers of homes at Brookfield.</li> <li>p12. PROW and informal paths. The informal paths around Mandale meadow are greatly prized by lo closeness to nature giving the opportunity to see flora and fauna up close. One such prized, ungravel fairy path'. It cannot be seen on aerial maps.</li> </ul>
				<ul> <li>p13, trees and hedges. While it is laudable and desirable to plant more hedges and trees it is ridiculou Mandale meadow as doing so releases all their stored carbon, as is the case if the meadow land is chu Furthermore, the trees on Mandale have taken 30 to 40 years to reach their current height and are not each per day as well as producing oxygen. Again, a chainsaw massacre of the Mandale woodland goe to become carbon neutral and it isn't possible to replace semi mature trees with 30cm whips as they woxygen, act as an easement for traffic air and noise pollution or soak up gallons of water.</li> <li>p14. The existing woodland at Farley Copse ( the semi mature woodland which runs across the back or provide easement of traffic noise pollution and adding another road so close to residents back garden pollution. If the Mandale woodland is axed down that would also create an increase in traffic air and intolerable.</li> </ul>
				p14 sewerage system. has it been calculated whether the system could cope with 1670+ more houses p15, summary. Mandale meadow should be designated a Conservation Area or even an SSSI because found there. Doing a full and proper wildlife survey after the plans are passed is too late.
Dennis Mccabe				Looking at the masterplan, this has set the bench mark very high for any future housing developments
Edna Reddy				Page 6 of Summary, paragraph 38 says the scheme will "enhance and extend" existing habitats. If Ma carrying 3000+ vehicles this will not extend habitats but vastly reduce them as wildlife will be killed or will deter deer, foxes etc. Children and dogs can no longer run free. The air and noise pollution will co wildlife and humans. How is this enhancement?
Emily quinnt				No road necessary. Do you want people and animals to get run over?
Francine Kenny				Yes to Country Park Yes to houses yes to road
Gill Mollard				This housing allocation is not necessary and should stop. Any 'country park elements' should remain within the site already under construction and NOT damage Newfield Meadow or the connecting green spaces by the addition of landscaping features, footpaths, lines'.

ale meadow. As the masterplan is at a very uld not go through Mandale and the council uncil has signed up to the government as a decline in Middlesbrough's population busing needs can, and should be, built on

- not needed. The quantity of housing needs livered on brown field sites.
- way for rainfall.
- bad only as was promised to the first
- locals because of their wildness and velled path, so enchanting, is known as 'the
- lous to axe the existing woodland on churned up during construction. now capable of absorbing gallons of water oes entirely against the Council's declaration ey won't be capable of storing carbon, emit
- k of the gardens on Farley Road) does not lens will increase both noise and air nd noise pollution making residents lives

ses?

se of the endangered wildlife which can be

nts in Middlesbrough

Mandale meadow is bisected by a main road on the road and the noise and movement considerably degrade the habitat for

nage the area on Mandale Meadow, ns, cycle paths, play equipment or 'desire

Name	Organisation (where applicable)	Agent	Organisation	Please provide any comments you may have on Chapter 8.0 Masterplan Summary
Helen McGregor				The area at Mandale meadows and woods would be better used as a totally natural area rather than h I feel strongly that a loop road round the edge of the new estate should be built.
Hilary Morley		Hilary Morley	Resident	Residents don't want this It will destroy a natural grenspace that is sorely needed and very much use
lan Etherington				I am happy overall with the masterplan as long as it is delivered as described. I would like to see an alt however as I feel this would have a major effect on wildlife in the area.
				I would like to see motor traffic reduced as much as possible and active travel like cycling & walking er both to the existing estate and to Thornaby.
lan Marron				In section 8.3.2 remove reference to Stainton Way western extension (SWWE) and describe alternativ adjacent Stainsby hall farm.
Ian Rogers				I find the lack of detail regarding the existing habitats and the protected species that exist within them species are likely to be killed off in the name of progress! There are already multiple housing projects taking place across the borough, more than enough to me reassess the 2014 Local Plan, during the pandemic more people are likely to work from home, reducin increasing the need for open space. We live in Acklam because we enjoy the natural open space and the sterile vision with a major road running through it. I am appalled that the council removed a protective covenant from Mandale Meadow to allow the protoce in traffic to Mandale interchange will increase congestion throughout Acklam and the no increase significantly. During lockdown thousand of people have re-engaged with nature by exercising in this natural space, health, but this is to be taken away from us. Listen to your residents, build on the brownfield sites, like All have been flattened ready for development but left because builders prefer greenfield sites! The Riverside Stadium opened on Middlehaven in 1995, other than Middlesbrough College and the od there in the past 25 years. Meanwhile every bit of green space in the south of the town is disappearing destruction of our greenspaces and rebuild our town centre.
Jacqueline Young				Whilst we cannot stop developers building houses on their own land we should not be giving away gre
jamie barber				frankly, none of this should go ahead. you're planning to destroy natural green space and animal habit Middlesbrough.

n having a road built through it. That is why

used

alternative route for the relief road

encouraged, with better access provide

tive proposal of 2nd link onto B1363

em quite shocking. Several endangered

meet projected demands, it is time to cing the need for yet more roads but also d the existing wildlife, not the manufactured

proposed spine road to be considered. noise and pollution levels around here will

ce, great for both their physical and mental like Gresham, Grove Hill and Middlehaven.

odd office block, little else has been built ing under concrete. Please stop this

greenspaces for a road for access

bitats that are at a premium in

Name	Organisation (where applicable)	Agent	Organisation	Please provide any comments you may have on Chapter 8.0 Masterplan Summary
janice slater				<ul> <li>8.3.2 Strategic highways/transport</li> <li>the local plan identified the need for strategic highways improvements to enable the delivery of hous included the Stainsby Way Western Extension and the Ladgate Lane to Longlands Road. The realization necessary mitigation to enable the housing development to be delivered in full.</li> <li>As Paul Clarke planning officer has recently explained in the Nunthorpe Infrastructure Document on 1 anticipated to deliver the improvements and alternative solutions are being consideredas it does not to the local housing development could you please reassess the need for the SWWE? once a roa necessity may not be an actuality. These two roads have been deemed to be the critical answers to the and yet suddenly one main aspect of such is deemed unsuitable. Have any Legal restraints been in pla SWWE)?</li> <li>If so what and how are these decided and how and why have they been displaced?</li> <li>What has changed the requirements for the LLLR ?</li> <li>Why is it still stated in the plan as a necessity?</li> <li>are there any other potential out takes of this plan that are not deemed necessary or have not been on ro to us the public?</li> <li>I formally request answers to these pertinent questions ASAP, and definitely prior to any formal decised.</li> </ul>
Jean Franklin Jennifer A Alderson				The only option for the new road is option 1 an internal loop road.         Are MBC able to consult residents whose property back onto Mandale Meadow about the country parclose to the property. I am hesitant around the time frame of the road and country park build. How loop in stone so that subsequent councils are able to either stop the plan for the park or change the plans
Jenny McCullagh				I think the whole thing is incredibly misleading. I'm not sure which members of the community this we everyone seems to be of the same opinion as me. Nobody wants this road here. Please take it elsewh
Jill Hadfield				No road through Mandale Meadows

using allocations contained within it. This ion of these two schemes will provide the

n 19th May 2020 that the LLLR is no longer s not appear to be the necessary mitigation oad is built it is there eternally ...but the the problems of the towns infrastructure... place (as we are told is the situation with the

explained to fully to either the Executive

cisions being made on this plan.

park and its boundary regarding planting / long is it expected to take? Is this plan set ns in the future?

was developed with but pretty much where.

Name	Organisation (where applicable)	Agent	Organisation	Please provide any comments you may have on Chapter 8.0 Masterplan Summary
Joanne Mitchell				The A19 has already been widened at some cost in terms of physical and mental health and the gener which require resolution regarding noise and air pollution and ought not to be made worse still by this The road would destroy the meadow.
				These sad plans they have to ruin one of the most beautiful parts of Middlesbrough not to mention the without the meadow. Greenspaces are very precious and need to be kept as they are. Years of conservinvested. People moved close to the meadow being given to understand it is protected, a greenbelt we may ever take place. It may never have been a designated greenbelt but it was the subject of a Deed to the people of Middlesbrough in perpetuity. A road is being planned through the meadow to service At the end of the day destroying a pristine meadow which is rich in biodiversity and has never been 't nothing short of ecocide and vandalism and makes a laughing stock of the council's One Planet Living There was always another option, the 'developers' could create an estate loop road similar to the one The council has stated they won't even pay local residents a penny in compensation for taking our pu increased air and noise pollution, damaging our health. the disruption, destruction, the irreparable damage, and the blatant disregard for people who have lid during many years in the care and preservation, and who will have their lives destroyed, just beggars constant excessive traffic noiseand the pollution inflicted upon them. To think that there are those the service of the ser
				<ul> <li>the understanding, or thought and consideration for people who use the meadow and those who live</li> <li>The residents in the Ayresome ward would no longer be able to access Mandale meadow from Manda</li> <li>the Ayresome ward, including those of us who live a 2 minute walk from the current entrance to Man</li> <li>walking straight across two lanes of the proposed roundabout. The road on OUR meadow stopping us</li> <li>this nonsense about "you are getting extra greenspace" is an insult when you are planning something</li> <li>green space.</li> <li>The remarkable thing about this is some of the language used in the document to describe the proposed</li> </ul>
				<ul> <li>etc when one already exists that will be destroyed by the building of so many houses. The plan to creat which has been polluted by herbicides, pesticides and pollution from the building process while destroy genuinely a diverse ecosystem containing Red and Orange endangered species marked on this map of because the map and the legend were included in the Greenstuff response to the 2018 LP.</li> <li>The area is home to rare species flora and fauna, which have taken decades to fully establish, all of th The faux manufactured country park, cannot, and will never, as if by magic, replace this.</li> </ul>
				<ul> <li>Mandale Meadow is well used and loved by many, an accessible place in which we are able to walk ar Residents currently suffer excessive noise and air pollution levels 24/7 owing to the proximity of the A any way acceptable to bring yet another road even closer to homes.</li> <li>When the A19 was widened residents received compensation for the loss in value of their homesbut even closer we are told we would not receive any such award for all of our lossesthe loss of peace, These of course can never be compensated for. It is not what we want.</li> </ul>
				The notice delivered to each resident shows a basic outline of the area concerned, part of which is Ma The notice gives the impression that the entire area will be Country Park, along with which would com called Relief Road, to ' relieve' congestion on the A19 and serve the 1700 new homes. The plan actual Meadow which would discharge traffic onto Mandale Road, at a junction adjacent to residents homes situated, actually at the foot of their gardens.

eral well being of residents. Issues exist his imposition.

the habitat of wildlife that will disappear ervation and preservation work has been where no building or any development d of Covenant, the land having been gifted ce a housing estate.

'treated' with pesticides and herbicides, is g and green strategies.

ne at Trimdon.

ublic amenity from us and subjecting us to

lived here and who have been involved s belief. Residents already suffer the e with the power who lack the empathy and ve close by is unbelievable.

dale Road.It will impossible for people in andale meadow is because it would involve us accessing OUR meadow is the issue. All ng which prevents us from accessing OUR

osed plan: "To create a diverse ecosystem" eate this "diverse ecosystem" on land troying a pristine meadow which is of Mandale meadow. They know this

this would be destroyed.

and relax. A19...how can it possibly be considered in

ut despite the proposed road being routed e, and of mental and physical health. ..

Mandale Meadow at the top of the 'plan'. ome 1700 houses, not forgetting the so ually shows the road through Mandale es where the current car park is now

Name	Organisation (where applicable)	Agent	Organisation	Please provide any comments you may have on Chapter 8.0 Masterplan Summary
John and Janet Roebuck	аррисалеј			Masterplan summary         a) Stainsby s106 and infrastructure requirements
				<ul> <li>When will these costs and contributions be ascertained?</li> <li>What viability modelling has been undertaken to demonstrate that the masterplan is a viable proposition</li> </ul>
				<ul> <li>b) Education</li> <li>What modelling has been undertaken on traffic flows to the school from the north and south access</li> <li>What scenario planning / modelling has been undertaken in relation to a requirement for a larger sc</li> <li>What additional number of pupils may be needed to be catered for?</li> <li>What is the impact on traffic flows at the peak times in morning and afternoon?</li> </ul>
				<ul> <li>c) Strategic Highways and transport</li> <li>Can the Council confirm its position on the Longlands to Ladgate Link road?</li> <li>What assumptions have been made in relation to the cost of the link road?</li> <li>Is the FORE Initial appraisal document correct in estimating the capital cost of the SWWE at £50-£10</li> <li>How is the Stainsby scheme viable at this level of cost for the SWWE.</li> <li>How much are developers expected to contribute?</li> <li>What funding has been committed by TVCA and Middlesbrough Council to fund the SWWE?</li> </ul>
John Baines				I fully support the idea of a country park but without a the new vehicle road which will destroy much a congestion on Mandale road.
John campbell				This proposal if approved will only provide another rat run from Martin to the A19 which will not only love and visit but will be detrimental to those who already live their and future residents and the broa
John David Duffy				My summary is that the council are looking to provide a document to hold developers to account and the town will be proud of. Yes we all would love the road to miss mandale meadow, but unfortunatel at the bigger picture. Loss of small element of green space to provide an additional 40+ ha.
Jonathan Hills				How will the creation of the park affect the residents currently living in the boundary? Will they still be dependent on private landscaping companies or green area maintenance?
Judith Harbron				No development please think of the people who live in the area and use the space, not much grass lar get out and see how well used the land is, it is been a lifeline to a lot of people especially during the part to be considered we need this space for our well-being.
Judith Maunder	Friends of Mandale, Greenstuff, resident very local to Mandale Meadow			No Road through Mandale. p91. the green corridors are too narrow

position

ess points? r school?

100 million

ch needed green space and increase traffic

nly harm and remove something that we all roader community.

nd to hopefully provide a development that itely this cant happen. People need to look

land left we need to protect. You need to e pandemic. The plant life and wildlife need

Name	Organisation (where applicable)	Agent	Organisation	Please provide any comments you may have on Chapter 8.0 Masterplan Summary
Julia Povey				The natural greenspace of Mandale meadows and woods should be preserved. The natural habitats i exist there cannot be replaced by the proposed so-called 'country park'. Having looked in detail at th way be a 'country' park : its design shows a town park, with numerous paths and cycle paths cutting: green patches of grass. Any manufactured open spaces will not sustain the wildlife that exists now in small trees cannot compensate for the loss of semi-mature trees and the habitats they provide. In the now have about creating an imbalance in our ecosystems, it is unacceptable and unforgivable to dest way for housing and roads, when there are alternative solutions. The increased traffic caused by the proposed road will bring further air pollution and noise pollution. air quality and the quality of lives of the residents by reducing air and noise pollution. Air pollution for respiratory problems and can exacerbate the conditions of people who already suffer from such cond for the welfare of its residents and the future residents of the town – our children. The death of the found to be caused by air pollution, should move all councils into finding alternative solutions to new air pollution. The speed limit on the proposed road will be exceeded by drivers (as all other speed limits on roads a will not create a safe place for children to play and people to exercise their dogs. The planned 'quiet areas' will never provide the peace and tranquility and consequently the benefits greenspace like the meadows can. The current pandemic should have taught us all that these spaces health and well-being. The area of Mandale meadows is publicly owned; it belongs to the people of Middlesbrough. A deed mean that we will always be able to enjoy its beauty and the creatures that depend on it for their hal children of Middlesbrough should be able to continue to enjoy a natural greenspace with their children have manmade parks like Albert Park and other similar parks in the town with mown greens and path something we have to travel mile
Julie Riley				NO ROAD THROUGH MANDALE MEADOW
Kabaser Ajaib	Retailing	Kabaser Ajaib	Retailing	Leave it naturally
Keith Russell				No road through Mandale Meadow
Keith Young				Destroying natural habitats and trees and dispersing the wildlife is unforgiveable. It is impossible to g council should be expanding the natural greenspace we have at Mandale. I am also against more trad inexusable to expect residents to suffer this pollution and inconvenience for the Jewel in the Crown c after the welfare and well-being of all residents. Look at the case of Ella Kissi Debrah's death, 9 yrs of No road through Mandale, you can do what you like on the private land.
Lauren Teate				It does not seem very positive that only the road has a definite timing put on it. The Stainton Way Ext build up through Acklam and cause more problems on Mandale Roundabout. It will become a rat run A19. During this pandemic, more people are working from home and less people are using the roads.

s it provides and the flora and fauna that the plans for the country park, it will in no g through small patches of small, mown in natural meadow land. Newly planted the current climate and the knowledge we estroy these natural habitats only to make

n. The council should be aiming to improve a can cause people to suffer from a range of nditions. The council have a responsibility e 9 year girl in London, whose death was ew roads that would certainly create more

s are) and the speed that traffic will travel at

ts to mental health that a natural, open as are more important than ever for our

d of covenant, given in perpetuity, should abitat should always be able to do so. The dren and thier grandchildren etc; we already aths. Natural greenspace shouldn't be

o grow a man made country park, the raffic which brings noise and pollution, its n country park estate we need to be looking old killed by the pollution from the roads.

Extension will simply cause more traffic to un for people trying to avoid the A174 and Is. We do not need this spine road at all.

Please provide any	comments you may ha	-		
Name	Organisation (where applicable)	Agent	Organisation	Please provide any comments you may have on Chapter 8.0 Masterplan Summary
Leah Davey				This housing allocation is not necessary and should stop. Any 'country park elements' should remain within the site already under construction and NOT dama Newfield Meadow or the connecting green spaces by the addition of landscaping features, footpaths, lines'. This site allocation will cause SIGNIFICANT detrimental impacts to the existing wildlife site at this loca openness of the agricultural landscape and loss of visual amenity. Mandale meadow is frequently use NOT properly consulted prior to the 2014 local plan publication. This housing development is wholly unnecessary given the large supply of deliverable sites elsewhere last irreplaceable areas of major open space. It is also adjacent to an existing green wedge. Developm significant detrimental impact. Serious thought needs to be given to the validity of this entire scheme. Times have changed and resic should be designed given up-to-date circumstances, evidences and policies, including the revised Nat recent five year housing land supply assessment, in the light of a post Covid Middlesbrough.
Leigh Martin Sayers				Public transport?
Liam Harris				Please see sheet 1
Linda Barker				Please see sheet 1 Please take into full consideration the representation you have received from CPRE and the open lett The current road at Jack Simon should loop through the current housing. Further development should greenfield sites in Coulby Newham and Nunthorpe. This would then not impact on infrastructure and This housing allocation is not necessary and should stop. Any 'country park elements' should remain within the site already under construction and NOT dama Newfield Meadow or the connecting green spaces by the addition of landscaping features, footpaths, lines'. This site allocation will cause SIGNIFICANT detrimental impacts to the existing wildlife site at this loca openness of the agricultural landscape and loss of visual amenity. Mandale meadow is frequently use NOT properly consulted prior to the 2014 local plan publication. This housing development is wholly unnecessary given the large supply of deliverable sites elsewhere last irreplaceable areas of major open space. It is also adjacent to an existing green wedge. Developm significant detrimental impact. Serious thought needs to be given to the validity of this entire scheme. Times have changed and resid should be designed given up-to-date circumstances, evidences and policies, including the revised Nat recent five year housing land supply assessment, in the light of a post Covid Middlesbrough.

nage the area on Mandale Meadow, ns, cycle paths, play equipment or 'desire

cation. It will destroy the character and sed and much loved by resident, who were

ere on brownfield. This remains one of the oment adjoining green wedges can have a

sidents are not happy. The new local plan ational Planning Policy Framework and

etter from Greenstuff Middlesbrough. uld be halted at this site and other nd Highways England would not disapprove.

nage the area on Mandale Meadow, hs, cycle paths, play equipment or 'desire

cation. It will destroy the character and used and much loved by resident, who were

ere on brownfield. This remains one of the pment adjoining green wedges can have a

sidents are not happy. The new local plan ational Planning Policy Framework and

Organisation (where	Agent	Introanication	
applicable)		Organisation	Please provide any comments you may have on Chapter 8.0 Masterplan Summary
			No road through mandale medow, no country park
			Leave site as it is to enable residents and others to use it in its natural state for exercise and pleasure a and ageing flora and fauna and avoid excess traffic in the area.

## re and avoid destruction of wildlife habitats

ale meadow. As the masterplan is at a very uld not go through Mandale and the council buncil has signed up to the government ts a decline in Middlesbrough's population ousing needs can, and should be, built on

Name	Organisation (where applicable)	Agent	Organisation	Please provide any comments you may have on Chapter 8.0 Masterplan Summary
				<ul> <li>p10. A loop road through the new estate will be perfectly adequate, an exit point on the A1130 is not to be reduced as the LP provides 1,342 dwellings over expected needs and most of these can be delip p10. Flood risk will be increased by too much building on farm land which currently acts as a soakaw p11, site access - A road is not needed at Mandale to exit onto the A1130, there should be a loop road purchasers of homes at Brookfield.</li> <li>p12. PROW and informal paths. The informal paths around Mandale meadow are greatly prized by lic closeness to nature giving the opportunity to see flora and fauna up close. One such prized, ungrave fairy path<sup>1</sup>. It cannot be seen on aerial maps.</li> <li>p13, trees and hedges. While it is laudable and desirable to plant more hedges and trees it is ridiculd Mandale meadow as doing so releases all their stored carbon, as is the case if the meadow land is ch Furthermore, the trees on Mandale have taken 30 to 40 years to reach their current height and are re each per day as well as producing oxygen. Again, a chainsaw massacre of the Mandale woodland go to become carbon neutral and it isn't possible to replace semi mature trees with 30cm whips as they oxygen, act as an easement for traffic air and noise pollution or soak up gallons of water.</li> <li>p14. The existing woodland at Farley Copse ( the semi mature woodland which runs across the back provide easement of traffic noise pollution and adding another road so close to residents back garde pollution. If the Mandale woodland is axed down that would also create an increase in traffic air and nitolerable.</li> <li>p14 sewerage system. has it been calculated whether the system could cope with 1670+ more house p15, summary. Mandale meadow should be designated a Conservation Area or even an SSSI becaus found there. Doing a full and proper wildlife survey after the plans are passed is too late.</li> </ul>
Malcolm Chilvers				Like many people I have neither the time nor inclination to be able to read and absorb the information yourselves who are being paid to do it. Basically you are presenting the public with a document filled to the brim with legalese, buzzwords a waffle unless they have training in town & country planning in order to push this development throut Whilst pretending to listen to the people, you already had a secondary plan ready for when you knew set of plans. I wholeheartedly disagree with these plans and would consider in the current economic climate that put on hold until a) traffic movement is monitored post covid and b) all brownfield sites are being but
Malcolm Watson				please see comments in attached file
Martin Hammond				This is an exercise in greenwash. Teesside has abundant brownfield land which could be redeveloped with more potential for cycling and public transport e.g. Grove Hill. This will be another car-centred c needed green corridor fragmented, hemmed in by housing and subject to so much recreational press greatly dimished.

not needed. The quantity of housing needs livered on brown field sites. way for rainfall. bad only as was promised to the first locals because of their wildness and velled path, so enchanting, is known as 'the lous to axe the existing woodland on churned up during construction. now capable of absorbing gallons of water oes entirely against the Council's declaration ey won't be capable of storing carbon, emit k of the gardens on Farley Road) does not lens will increase both noise and air nd noise pollution making residents lives ses? se of the endangered wildlife which can be

tion contained in all these chapters unlike

s and technical terms which to most is just bugh.

ew there would be an outcry over the first

at it should be scrapped or at the very least puilt upon - not planned, built.

ed, in locations closer to the town centre l commuter suburb which will leave a muchessure that its environmental value will be

Name	Organisation (where applicable)	Agent	Organisation	Please provide any comments you may have on Chapter 8.0 Masterplan Summary
Matthew Shippey				Don't want this. I walk in mandale meadow. Middlesbrough is lacking in green space and you want to b housing. Middlesbrough Council you are a disgrace.
Matthew Waterfield				The exit road will destroy the Mandale Meadow. The community that use that area each and every day and replaced with a road through it. The exit road needs to be placed elsewhere, not ripping through es and leading on to one of the busiest roundabouts off the A19. There are various exit points available without effecting the lives of a community who have lived there f heavily used area.
Michael Miller	Natural England			Natural England offers the following general advice:
				Protected Species Natural England has produced standing advice to help planning authorities understand the impact of pa species. We advise you to refer to this advice. Natural England will only provide bespoke advice on prote SSSI or in exceptional circumstances.
				Priority habitats and Species are of particular importance for nature conservation and included in the Ensection 41 of the Natural Environment and Rural Communities Act 2006. Most priority habitats will be a Scientific Interest, on the Magic website or as Local Wildlife Sites. List of priority habitats and species can does not routinely hold species data, such data should be collected when impacts on priority habitats or are considered likely. Consideration should also be given to the potential environmental value of brown and former industrial land, further information including links to the open mosaic habitats inventory can
				Ancient woodland and veteran trees You should consider any impacts on ancient woodland and veteran trees in line with paragraph 118 of the Ancient Woodland Inventory which can help identify ancient woodland. Natural England and the Forest advice for planning authorities in relation to ancient woodland and veteran trees. It should be taken int determining relevant planning applications. Natural England will only provide bespoke advice on ancient form part of a SSSI or in exceptional circumstances.
				Environmental enhancement Development provides opportunities to secure a net gain for nature and local communities, as outlined NPPF. We advise you to follow the mitigation hierarchy as set out in paragraph 118 of the NPPF and first environmental features on and around the site can be retained or enhanced or what new features could proposal. Where onsite measures are not possible, you may wish to consider off site measures, includin Opportunities for enhancement might include:
				<ul> <li>Providing a new footpath through the new development to link into existing rights of way.</li> <li>Restoring a neglected hedgerow.</li> <li>Creating a new pond as an attractive feature on the site.</li> <li>Planting trees characteristic to the local area to make a positive contribution to the local landscape.</li> <li>Using native plants in landscaping schemes for better nectar and seed sources for bees and birds.</li> <li>Incorporating swift boxes or bat boxes into the design of new buildings.</li> <li>Designing lighting to encourage wildlife.</li> <li>Adding a green roof to new buildings.</li> </ul>
				You could also consider how the proposed development can contribute to the wider environment and h

to build a road through to facilitate new
day are having an area ripped from them gh established land, next to a housing estate
ere for years and without destroying a
of particular developments on protected protected species where they form part of a
he England Biodiversity List published under be mapped either as Sites of Special es can be found here . Natural England
ats or species ownfield sites, often found in urban areas y can be found here.
B of the NPPF. Natural England maintains the orest Commission have produced standing in into account by planning authorities when incient woodland/veteran trees where they
ined in paragraphs 9, 109 and 152 of the d firstly consider what existing could be incorporated into the development duding sites for biodiversity offsetting.
e.
and help implement elements of any

Name	Organisation (where applicable)	Agent	Organisation	Please provide any comments you may have on Chapter 8.0 Masterplan Summary
				Landscape, Green Infrastructure or Biodiversity Strategy in place in your area. For example:
				<ul> <li>Links to existing greenspace and/or opportunities to enhance and improve access.</li> <li>Identifying opportunities for new greenspace and managing existing (and new) public spaces to be r flower strips)</li> <li>Planting additional street trees</li> </ul>
				<ul> <li>Planting additional street trees.</li> <li>Identifying any improvements to the existing public right of way network or using the opportunity on network to create missing links.</li> <li>Restoring neglected environmental features (e.g. coppicing a prominent hedge that is in poor conditional street and the strength of the str</li></ul>
				Access and Recreation Natural England encourages any proposal to incorporate measures to help improve people's access to as reinstating existing footpaths together with the creation of new footpaths and bridleways should be networks and, where appropriate, urban fringe areas should also be explored to help promote the cro Relevant aspects of local authority green infrastructure strategies should be delivered where appropri- Rights of Way, Access land, Coastal access and National Trails Paragraph 75 of the NPPF highlights the important of public rights of way and access. Development s access land, common land, rights of way and coastal access routes in the vicinity of the development. potential impacts on the any nearby National Trails. The National Trails website www.nationaltrail.co details for the National Trail Officer. Appropriate mitigation measures should be incorporated for any Biodiversity duty Your authority has a duty to have regard to conserving biodiversity as part of your decision making. C
Michael Starford				<ul> <li>restoration or enhancement to a population or habitat.</li> <li>8.3.2 Highways; I would observe that as a lateral thinking exercise, if a through road is imperative the be to construct a split carriageway borrowing junction from the farm originating practically near the second se</li></ul>
				existing farm crossing for one carriage way, and the other following the A19 line. I cannot comment o politics, but if it were acceptable and practical, the impact on existing junctions is lessened. Cycleway access to the Park area from Mandale road should still be incorporated and the line of this of the park area from Mandale road should still be incorporated.
Michelle Hedger				No road through Mandale Meadow. Use the loop road option. If a road needs to be there make it a na cannot play near the huge 30mph road planned. They can play now in the meadow. They will be hit b put all the footpaths in. We like to follow the natural winding dirt tracks. There is only lip service paid It's beautiful, muddy and filled with nature.

e more wildlife friendly (e.g. by sowing wild
y of new development to extend the
dition or clearing away an eyesore).
s to the natural environment. Measures such d be considered. Links to other green creation of wider green infrastructure. opriate.
t should consider potential impacts on nt. Consideration should also be given to the co.uk provides information including contact ny adverse impacts.
Conserving biodiversity can also include
hen our European Neighbours logic would e start of A19(S) slip roads and use the t on the civil engineering of this nor the
is can suit the space.
narrower road of 20mph. My children t by a car in this 'country park'. Please don't nid to these. We don't want artificial paths.

Name	Organisation (where applicable)	Agent	Organisation	Please provide any comments you may have on Chapter 8.0 Masterplan Summary
Mike Conyard				Do not build on this land. This is much needed green space. There are no parks in this area and now he people to live their lives. I find it disgusting that you propose to build on this beautiful piece of land. A A19? These house will be worth literally nothing The land is also a buffer zone from the A19 to the re
Miller Homes and Avant Homes	Miller Homes and Avant Homes	Mr Neil Morton	Savills	8.1- Development Quantum – our clients welcome the masterplan's recognition that densities will get reflecting the style of the recently constructed development.
				8.2 – Masterplan Summary – the plan on p.96 attempts to present in layers the information provided items which results in a plan which is not legible and incredibly difficult to interpret by users of the do and applicants. This perhaps best illustrates our principal concern that the masterplan has provided a well beyond its remit as design guidance.
Mrs D M Hornby				Environment Masterplan Development summary page 3 "climate change resilience". Surely mitigation and reversal importance than resilience? Planting trees and bushes, yes , of course. Dense bushes all along the road edge are an absolute 'mus and mature to lessen the effects of pollution, both air and noise. Trees are not required in the open grass field as this would change the character of that environment and the creatures that eat them need open space. Pockets and stands of trees, scattered along the becks, link areas together to provide corridors and sh bats, owls and other species. In the housing developments, every fence must have a 'hedgehog highway', to facilitate easy access for the devastating effects of loss of habitat. And promote hedges rather than fences or walls.
Nichola Davey				This housing allocation is not necessary and should stop. Any 'country park elements' should remain within the site already under construction and NOT damagenergy Newfield Meadow or the connecting green spaces by the addition of landscaping features, footpaths, lines'.

where for people to walk, kids to play and I. Also, who wants to live right next to the e residents of Heythrop Drive and beyond.

generally be higher in the south of the site,

ed by the masterplan. The key denotes 58 document, including the local community d a level of detail which unnecessarily goes

sal of climate change should be of far more

nust'. With 'upper storeys' of trees to grow

ent. Ground nesting birds, insects breeding

shelter for larger wildlife, and roosts for

s for small wildlife to forage, thus lessening

nage the area on Mandale Meadow, hs, cycle paths, play equipment or 'desire

Name	Organisation (where applicable)	Agent	Organisation	Please provide any comments you may have on Chapter 8.0 Masterplan Summary
Nicola Smith				We DO NOT WANT IT!!!!! WHY can't you build on areas where you have flatted hundreds of houses but not rebuilt? Keith Road green space we have in Acklam and hundereds of residents rely on this being walking distance. Pre co Rd and levick Cresent is bad enough at peak times without further traffic. You have Acklam Grange Se the meadow with 1200+ students that also use these roads. This is already a very busy junction witho adults and children's mental health?? Has the past year taught you nothing?? I think having a open gr of room to exercise and get much needed fresh air and been an absolute saviour to hundereds of loca considered anything but money. Looking at the plans there will be very little green left and it will be s Absolutely nothing like we have now. This is NOT ACCEPTABLE FROM ANYONE I KNOW WHO LIVES IN
Peter Davey				This housing allocation is not necessary and should stop. Any 'country park elements' should remain within the site already under construction and NOT damagenergy Newfield Meadow or the connecting green spaces by the addition of landscaping features, footpaths, lines'.
Poppy Bowyer				Will adjacent roads and potentially the A19 be disrupted or unusable for much of the decade long build management problems? Has this been considered?
				What are the potential issues with having the school and hub built and in use before other stages of t
				Are the costs for the highway and transport schemes and estate maintenance an additional annual co
				Have considerations been made for changes to design further into the build? Could this alter the over development? And would conflicts surrounding potential slipping standards and false advertising cau vision and expectation?
Rob Atkin				No road through Mandale.
Robert Teate				I strongly disagree with the comments stating that the council have no authority over the building of who give planning permission with any building on any land. There was no consiltation back in 2014 for the now called Stainsby area. At the time it was called Broo building in Brookfield at the time.
Sofia Torre				The vision for the allocated housing site at Stainsby is a sustainable, mixed and balanced community s landscape, that includes the creation of a new country park, providing over 1500 new homes. 1500 ho then say that its 3 per home that is 4500 cars running around in your estate, are you utterly complete handle another 1500 cars never mind 3000 if they all took there cars out.
Sonia Bowler				No road through Mandale Meadow!
	· · · · · · · · · · · · · · · · · · ·	•	•	· ·

ad or Marton Burn Road??? This is the only covid the traffic on mandale Road, Acklam Secondary school round the corner from hout diverting more traffic to it. What about greenspace with all the wildlife and plenty ocal residents. This project has not e surrounding a road and housing estate. IN ACKLAM ©©©©©©©©©

nage the area on Mandale Meadow, ns, cycle paths, play equipment or 'desire

ouild? Will this create further traffic

the development?

cost for the residents?

verall integrity, cohesion of the design and ause issues for buyers with this specific

of housing on private land. It is the council

rookfield leading to confusion due to

y set within an outstanding and engaging homes with 2 cars each that is 3000 cars, etely mad, look at Teesside Park, it can't

Name	Organisation (where applicable)	Agent	Organisation	Please provide any comments you may have on Chapter 8.0 Masterplan Summary
Stephanie Atkin				<ul> <li>Masterplan is a misnomer.</li> <li>Country park is a smokescreen.</li> <li>No road through Mandale Meadow.</li> <li>Protect and preserve.</li> <li>'If you build it, they will come' is more aptly applied to describe traffic volume. We are creating the public brochure images have limited appeal compared to the natural beauty that is already there. It is also be cars???</li> <li>Loop the road. Build on brownfield. Cut the profits and protect what needs protecting. No road through the profits and protect what needs protecting.</li> </ul>
Stephen Connors				Thoughts previously mentioned.
Steve Gorman				Overall I love the whole concept, I agree the road entrance is going to cause an issue for many people to that . Building a link on the A19 is not going to happen, so from Mandale road that looks to be the the other end of the site where the new house are, however that will not get the traffic issues there a really only Hemlington and Coulby Newham and Brookfield.
Steven Brown				The principles of the development I fully understand My concerns are the way it has been thrown upon the residents of Stainsby Hall Farm I have continually voiced my opinion by all methods and to say that I have had no response from the understatement.
				My question is to all concerned, how would you feel having a major building development built right o has had the decency to have a meeting with us regarding our concerns. Yes there was local exhibitions of proposed development but not with us as the only houses that are o
stewart jones				I think another master plan was a waste of money this scheme has already undergone enhanced cons
Thomas Maunder				The masterplan fails to address all the concerns lodged with the council over a road through Mandale early stage of planning and can be discarded it is the option the council should go for, the road should has the evidence to justify a change in direction so should have no fear of a legal challenge. The coun Climate Emergency plans, One Planet Living and a Zero Carbon policy. Given that ONS data suggests a over the next decade, the number of houses planned for the new estate is excessive and all new hous the considerable amount of brownfield sites Middlesbrough has.
Tim Allen				I'm just a little confused Re country park emphasis . Seems mainly houses , roads and some grass and really just be similar to how Ingleby Berwick is set out?

e problem we are seeking to solve. o blindingly unrealistic. Where are the

nrough Mandale Meadow.

ole, but I cannot think of an easier solution ne only viable entrance. Its ok having one at e as there is not much beyond that point

ne council or the builders is an

on your doorstep and no one concerned

re directly effected by the development.

### onsultation

ale meadow. As the masterplan is at a very uld not go through Mandale and the council uncil has signed up to the government ts a decline in Middlesbrough's population ousing needs can, and should be, built on

nd trees around such houses n roads? Will it

Name	Organisation (where applicable)	Agent	Organisation	Please provide any comments you may have on Chapter 8.0 Masterplan Summary
Trevor King				The natural greenspace of Mandale meadows and woods should be preserved. The natural habitats it exist there cannot be replaced by the proposed so-called 'country park'. Having looked in detail at the way be a 'country' park : its design shows a town park, with numerous paths and cycle paths cutting t green patches of grass. Any manufactured open spaces will not sustain the wildlife that exists now in n small trees cannot compensate for the loss of semi-mature trees and the habitats they provide. In the now have about creating an imbalance in our ecosystems, it is unacceptable and unforgivable to destrive any for housing and roads, when there are alternative solutions. The increased traffic caused by the proposed road will bring further air pollution and noise pollution. Air pollution car equilty and the quality of lives of the residents by reducing air and noise pollution. Air pollution car respiratory problems and can exacerbate the conditions of people who already suffer from such cond for the welfare of its residents and the future residents of the town – our children. The death of the S found to be caused by air pollution, should move all councils into finding alternative solutions to new air pollution. The speed limit on the proposed road will be exceeded by drivers (as all other speed limits on roads a will not create a safe place for children to play and people to exercise their dogs. The planned 'quiet areas' will never provide the peace and tranquility and consequently the benefits t greenspace like the meadows can. The current pandemic should have taught us all that these spaces a health and well-being. The area of Mandale meadows is publicly owned; it belongs to the people of Middlesbrough. A deed of mean that we will always be able to enjoy its beauty and the creatures that depend on it for their hab children of Middlesbrough should be able to continue to enjoy a natural greenspace with their childre have manmade parks like Albert Park and other similar parks in the town with mown greens and path s
Val Young	Story Homes	Chris Smith	Lichfields	No road through the meadowMasterplan Summary3.21 Page 96 includes a Design and Principles Summary and a plan which perhaps best articulates the document. This plan includes 58 layers of information and as a result it is unfortunately ineligible. Stor Group) are concerned that there could be a requirement to accord with principles on a plan which are 3.22 In contrast, there is a plan on page 48 which sets out a level of information appropriate for the principles for the Landscape Strategy and is much easier to understand. The plan on page 48 is cle Park and other shared areas of the site but, importantly (and subject to removing the LAPs as discussed development cells to allow flexibility for each developer to apply creativity to the design process.

it provides and the flora and fauna that he plans for the country park, it will in no through small patches of small, mown n natural meadow land. Newly planted he current climate and the knowledge we stroy these natural habitats only to make

 The council should be aiming to improve can cause people to suffer from a range of nditions. The council have a responsibility
 9 year girl in London, whose death was
 w roads that would certainly create more

are) and the speed that traffic will travel at

s to mental health that a natural, open s are more important than ever for our

d of covenant, given in perpetuity, should abitat should always be able to do so. The ren and thier grandchildren etc; we already ths. Natural greenspace shouldn't be

te concerns and comments on the cory Homes (and the wider Developer are not possible to interpret. purpose of this Masterplan. It sets out the clear about the principles for the Country sed above), it would leave the

# Question 10 – Please provide any additional comments you may have regards the draft development guidance

Name	Organisation (where applicable)	Agent	Organisation	Please provide any additional comments you may have regards the draft development guidance.
Alan Liddle	Stainton and Thornton Parish Council			A full traffic appraisal/assessment needs to be undertaken before any further sites are considered for development over and adopted Local Plan. The economic viability of building road versus revenue gained from council tax generated from the increa
Amanda Stevenson				I would like to say that I oppose the development. I also think the consultation should have taken place after the lockdown restrictions have been lifted. a lot of people, especial Carrying out the consultation now makes people think that the Council has deliberately tried to reduce the number of objecti certainly doesn't build any bridges with the people of Acklam.
Amy Lord				I sincerely hope the road through Mandale Meadow does not happen. Despite comments from the Mayor and Deputy Mayor which stated that the road would be going ahead regardless, it seems naive to ignore the changes in environmental policy sin
				This plan also states measures such as a traffic impact study of the spine road's link to Mandale roundabout have not been ca know that this road is an acceptable solution? Adding 12k cars a day on this route will cause traffic problems, pollution and re another solution.
Andy Brown				No buildings of any kind on Mandale field & no new road!!
Andy Emerson				A road on Mandale meadow will destroy a wildlife corridor on what should be green belt. There would be easy access for ille no immediate defence as measures to remove them take more than a week to implement as has been proven recently.
angela barber				AS a resident of this area, I fear my house value will lower so close to this new road. There will be No where to walk my dog There would be Little or no space for children to play safety in area An area to exercise my self and enjoy picnics with the family Local wild life will loose there home and endangered species plants and animals will loose there environment Why should be suffer ill health because of further pollution We pay council tax for green space- will our council tax lower-expect not Increased noise during the day and night- lack of sleep and depression result All you want to do is provide new access road to the estate- why cannot they come around down downside and Acklam road new road will increase traffic into Middlesbrough through our area. I do not want or need the road as I do not drive- I doubt it will be included on the bus route, so it does me no good. In fact everything about it is BAD
Angela O'Byrne				Hands off our meadow!
Anthony O'Malley				I am in favour of the overall scheme but would like the council to consider my points raised for amendment.

nd above those already included in the 2014 rease in housing needs to be proven.

cially older people do not have online access. ections to the very unpopular scheme. It

yor on social media during the consultation, since the Local Plan was approved in 2014.

carried out, therefore, how can the Council I result in the loss of biodiversity. Please seek

llegal campers against whom the council has

ad instead as always has happened. I feel the

Name	Organisation (where applicable)	Agent	Organisation	Please provide any additional comments you may have regards the draft development guidance.
Barry Jobson	South Tees Green Party			However, should the scheme go ahead, we have noted a number of positives and negatives in the proposals, and also have ac below. Positives • Commuter cycle route
				Additional ponds and swales incorporated into the site, to compliment those existing, and the proposed SUDS. This will provi for water vole expansion from Bluebell Beck.
				<ul> <li>Previously proposed housing on eastern side of Bluebell Beck have now been removed</li> <li>New woodland [including carr], grassland, and wetland habitats – including woodland understory [often overlooked]</li> <li>New foot/cycle paths</li> <li>Pedestrian-friendly crossing points</li> </ul>
				<ul> <li>Formal and informal play areas</li> <li>20mph speed limits on tertiary roads, and 10mph in 'home zones' welcomed.</li> </ul>
				Negatives • Loss of open space • Loss of open views from existing housing and green spaces • Loss of trees and grassland habitats created in the 1980s and 1990s that are only now maturing. • Loss of marsh habitat [location of original 1980s Mandale Pond – filled in in 1990s when A19 was widened] • Increased traffic noise for existing houses off Mandale Road.
				Further concerns · Consultation documents show that Middlesbrough Council will be responsible for maintenance of the country park; however own the land that is currently farmland. Will this be transferred to the council, or will this remain in private hands?
				Additional Comments <ul> <li>Wet areas on Mandale Meadow could be opportunities for additional wetland creation. Historical maps show a pond along t development. New ponds could make-up for this loss.</li> </ul>
				<ul> <li>Secondary roads should also be 20mph, with traffic calming planned in, to prevent these become rat runs when traffic builds</li> <li>New tree planting within the country park should reflect locally native species, as not all British native trees are locally native</li> <li>Seeds for grassland, woodland understory, and wetlands should be sourced from local biodiverse sites within the Tees Valley these local sites, will contribute to their management, and ensure that plants are adapted to local conditions.</li> <li>Grassland seeds should be sown on sub-soil, as this will ensure species rich grassland is not lost to more vigorous species that ensure that grassland is slow growing, and as such will save the council money by requiring mowing less-often than grassland</li> <li>Scrub should include species that were found nearby historically, but are no longer present, such as gorse and broom, which maps from the 1800s.</li> </ul>
Barry pinkney				Just leave well alone you are trying to rid us of all green belts
Beverley cooper				Plan cannot be accessed on the site
Carol Newmarc h				I have known and used this land since 1960 It is loved and used by the local community and will be ruined by the proposals
				This is not wise planning in this time of climate crisis.
				I support all the members of Greenstuff in their arguments to save this land.

additional comments, which we have noted ovide extra wetland habitat, and potential ver, there is no indication as to who will g the eastern boundary that was lost to ilds up at peak times. ive. lley. Scattering green hay, harvested from that enjoy nutrient-rich soil. This will also nd sown on top-soil. ch are referenced in field names on tithe

Name	Organisation (where applicable)	Agent	Organisation	Please provide any additional comments you may have regards the draft development guidance.
carole elizabeth mitchell				The environmental and ecological impact of the proposed route will have a huge negative impact on the area. We do not nee green space of Mandale Meadow, and nature will thrive much better without the construction proposed. In addition the addit roundabout will cause bottlenecks at already very busy junctions.
Carolyn Dodds				All in all the proposed plans look fine, together with a comprehensive breakdown covering the various elements. I trust the d outcome of this consultation. I would also like confirmation that all the fields/meadows to the east of Saphwood and Bluebell natural state. Apart obviously where the road is proposed on Mandale Meadow. I would like to see some form of screening possible for the residents of Ayresome Ward. I would suggest that an application is made to change the speed limit to 20 mph when the road enters Mandale Meadow.
Catherine Howell (Boyle)				I have spent nearly 15 years working to support the environmental sustainability of Middlesbrough, my home town, and imple framework on behalf of Middlesbrough Council. I have grave concerns that the climate crisis is not adequately accounted for being made without anticipation for the challenges that we face. I do not believe that the SWWE is an appropriate solution ar striving for a groundbreaking approach that favours cycling and pedestrians more favourably. I believe that any major road de housing and not across an area of green space that is much used, much loved and very valued by the local community. Develo detrimental effect on local residents - on their physical and mental wellbeing and their enjoyment of their homes and gardens existing wildlife value of the site has been adequately explored and documented. I would urge MBC to take an innovative app precedent for local authorities nationally by working in anticipation of climate crisis and acting accordingly.
Charles Rooney				If the road is necessary and already approved why accept comments?
Chris Brown				We reside at 118 Hesleden Av, Acklam and we are in favour of the proposed project to develop the land from Low Lane - Man We have looked at the maserplan documents and look forward to the country park been developed .

need a road or paths to be able to enjoy the dditional traffic routed to Mandale

e developers will adhere to the final bell Beck will remain as at present in their ng near the road to make it as intrusive as

pplementing aspects of the One Planet Living for in this proposal and that decisions are n and instead, as a town, we should be d development should loop through the velopment of the road will have a severely ens. Additionally, I do not believe that the approach to this development and set a

landale Road.

Name	Organisation (where applicable)	Agent	Organisation	Please provide any additional comments you may have regards the draft development guidance.
Christian wood				Rather than comment on specific parts of the master plan main document, I'd prefer to make broader comments about the whole proposal and my relationship to it. I've lived in the immediate area of the proposal for the last 27 years. 13 of those years were spent on Endsleigh Drive, just north of the SWWE, and currently in Stainton, just south of the SWWE. While I was in opposition of the original plan for Mandale Meadow which included a housing development, I am completely in favour of the new master plan. As both a family man and a small business owner, the benefits of the new country park and relief road are unending. As a small general builder, I spend many hours on the roads local to the SWWE. Regardless of the new houses to be developed immediately surrounding the proposed road, it's been clear for several years that a new route has been needed. While I understand the view of those objecting to the new exit onto Mandale roundabout, my own believes are that this will actually reduce congestion in that areas olong as that the roundabout is upgraded and traffic lights are introduced there. As a family man, have and do spend many hours walking with my children and dogs along the acklam green belt and Mandale Meadow. The meadow in-particular is a stunning area and I'm relieved to see that there are no houses to be built there. That said, the new road will take very little of the field and I believe the benefits far outweigh the costs. In addition, the creation of the new Country Park will permit far improved access to the green belt and Saa result, we need to ensure that loca My only concern for the proposal is one of access. It's clear that the park will become an area of frequent use by local families. As a result, we need to ensure that loca families can safely and easily walk to the park. I really hope that enough safe pathways are introduced linking ALL surrounding areas to the new parks to that my children and those of other families can walk to it rather than be driven to it. As the situation stands now, t
Christine King				Mandale meadow was gifted to the people of Middlesbrough. A deed of covenant, left in perpetuity. It should remain ours as a natural green space forever. Future generations should benefit from this place as a natural green space, not a manufactured one, that can never bring the same benefits as a natural beautiful area. And once it is lost, it is lost forever! We can't control what happens on privately owned land but NO ROAD TSHOULD EVER BE BUILT HROUGH MANDALE MEADOW/WOODS.
Christine Ward				Whilst at first glance, the headline for this development seems positive, it will involve the desecration of an existing green space enjoyed by many for years. I grew up in Acklam and the area under threat is one of the few natural spaces in that area - increasingly already encroached on by housing infill since I moved away. It must be protected.

Name	Organisation (where applicable)	Agent	Organisation	Please provide any additional comments you may have regards the draft development guidance.
Christoph				In conclusion I would like to recommend the following for the plan.
er Bieda				a) the full adoption of the site upto and including the Low Lane Roundabout as per the original 2014 plan.
				b) The installation of a MAX ROAD SPEED OF 20MPH in keeping with the residential area and in keeping with the majority of A etc)
				c) The installation of traffic calming measures between the Low Lane Roundabout and the proposed first roundabout from thi residential zone.
				d) Controlled crossing points (lights or Zebra Crossing) between the above mentioned roundabouts to aid pedestrians.
				e) Cycle lanes installed between the above mentioned points.
				Many thanks for your time and understanding. I am available to discuss further if required.
christoph er Eddon				you cant have it all your own way and sometimes you have to listen to what people in the boro want, i have to ask where do you at all and would you think differently about it if it did.
				i also think that building a 7 storey office block in the town centre, thats supposedly going to create 1800 jobs is only going to so another headache to be had in the future if this gets the go ahead.
				i think you need to realise that this town can only accommodate a certain amount before it becomes full up so you need to ac its problems.
Claire				Mandale was a gift to the residents of Middlesbrough who use it daily for their recreational and personal needs. This should b
Boyd				Once it has goneit is gone forever. Please leave it alone. NO ROAD THROUGH MANDALE MEADOW.
Claire Di Cicco				Regenerate the town and Middlehaven first. Regeneration done correctly makes the area desirable to live in.
CLAIRE KANE				We do not want this to happen to our beautiful area I regularly walk on the land with my dogs for my mental health, I lve in t and the lovely natural environment I live in for my own peaceful retreat and mental health I also have children which I want to one is going to be built on my door step

f Acklam residential roads (Trimdon avenue this point to control vehicle speed in a high o you live and does this development affect to increase more traffic congestion. address that situation first before adding to bequeathed to our future generations. in the area i do as i like the peace and quiet t to be safe away from busy roads and then

Name	Organisation (where applicable)	Agent	Organisation	Please provide any additional comments you may have regards the draft development guidance.
Claire Luke	Subject Leader for English			I would like to express my disappointment and vehement opposition to this proposal. I live in the Kader Area (Kader Farm Road) and moved here chiefly for the safe and green space to bring up my family. I have and raised a wonderful family here: I had hoped my grandchildren would be able to benefit from the beautiful beck, woodlan vicinity. There are obvious environmental concerns that come with this dreadful proposal - apart from the excess pollution (when gov abundance of wildlife in this area, whose habitat will be destroyed. Moreover, as I type, Middlesbrough has one of the worst COVID infection rates in the country. A densely populated town NEE lockdowns has been an absolute haven for walkers, runners,cyclists and the meadow sees families playing games. In an area t healthy, active lifestyle why would you even consider wiping out this wonderful natural space. I urge you to reconsider
craig Llewellyn				Why bother sending out letters for a consultation when according to Antony High and Andy Preston it's a done deal so letter money. Lots of wildlife some of which are endangered will be displaced or killed off in the area. Around other developments to roads due to displacement. Also all the paths your talking about putting in are unrequired, what about drainage and flooding.
Damian McKinley				Only Option 1 Loop Road
Deborah Evans				I have lived in the Acklam area for 60 years. I played on the green belt between Mandale and Malvern Drive as a child. My chi It is a beautiful place, a little bit of heaven in town. The flowers are amazing, the frogs and newts in the pond, the deer and fo We have always felt so lucky to have such an amazing place on our doorstep. Even with the arrival of the A19 and then the wi wildlife has remained. Residents litter pick and look after the area regularly, we all feel the need to look after it and preserve it. There are dozens of dog walkers there everyday, kids play there and during lockdown it's been a place to visit for everyone's Do not destroy this place but be proud of it. Roads and houses are everywhere but a place that's naturally wild and full of wild Just leave it as it is with it's natural beauty and woods and stream. Where will we all go? Please be proud of this beautiful area and respect what the residents want and deserve. It's ours, let it s
Dennis Mccabe				Looking at this proposal, if feel it is a fantastic improvement from the two we were shown three years ago. This shows the council has listened to the comments of the people, i am very happy with what i see on the plans and fully end road is moved as close as possible to Mandale Rd.
Derek Phillips				The road should not be built through the meadow. This green space should not be compromised by the building of this road i benefit of current and future generations.

e been here 25 years- pay full council tax and and meadows in our surrounding
ov targets zero emissions) there is an
EEDS green spaces, this area during a that is desperately in need of promoting a
r sending just wasted more government
s there's lots of dead hedgehogs on the g.
-
hildren have grown up playing down there.
foxes and the birds.
videning of the A19, the beauty and the
s sanity.
ildlife is rare and special.

it stay as we want it.

endorse this development as long as the

d it should be preserved for the use and

Name	Organisation (where applicable)	Agent	Organisation	Please provide any additional comments you may have regards the draft development guidance.
Dylan Currey				I will provide more general comments. The current alignment for the spine road would cause even more congestion in Thorna Mbro Council, still should be considered.
Edna Reddy				In the design code Gradon says it's "about people". The people who already live here do not want their environment degraded meadow for the people and wildlife already existing in this precious open space. We reject the air and noise pollution, the disturbance of all the animals, birds and plants. The congestion at the Mandale rour vehicles will create jams especially when A19 accidents will redirect heavy traffic across the meadow. How can the car park be when the area will not be safe to let children and dogs run free? At present this green open space provides vital help for our space as it is now is why we came to live here. It has already been reduced once, removing the pondLeave our home environ
Emily quinnt				Don't do it. Can't we have any nature round here anymore?
Francine Kenny				Yes to houses yes to road
Gill Mollard				This site allocation will cause SIGNIFICANT detrimental impacts to the existing wildlife site at this location. It will destroy the c landscape and loss of visual amenity. Mandale meadow is frequently used and much loved by resident, who were NOT proper publication. This housing development is wholly unnecessary given the large supply of deliverable sites elsewhere on brownfield. This rem major open space. It is also adjacent to an existing green wedge. Development adjoining green wedges can have a significant Serious thought needs to be given to the validity of this entire scheme. Times have changed and residents are not happy. The up-to-date circumstances, evidences and policies, including the revised National Planning Policy Framework and recent five ye the light of a post Covid Middlesbrough.
Graeme Brooks				In summary of my question regarding the additional service charge i would just like the council to be extremely clear when the exact costs that the new home owners will have to pay if indeed the service chargers will be required.

rnaby which, while not under the purview of

ded by the spine road ruining Mandale

oundabout is already bad, 3000+more < be "enhanced" as "access for dog walkers" our mental health and is in continual use, this ronment alone!

e character and openness of the agricultural perly consulted prior to the 2014 local plan

emains one of the last irreplaceable areas of nt detrimental impact.

he new local plan should be designed given e year housing land supply assessment, in

they comment on this new proposal the

Name	Organisation (where applicable)	Agent	Organisation	Please provide any additional comments you may have regards the draft development guidance.
Graeme				Having read the supporting information:
Brooks				
				<ul> <li>Stainsby Country Park &amp; Masterplan background information (page 10)</li> <li>Stainsby Country Park &amp; Masterplan frequently asked questions (How will the green space be managed?)</li> </ul>
				I am still a little unclear as to whether the council will be adopting the green space or not.
				Background information it states:
				Should the Stainsby Country Park & Masterplan not be adopted by the Council as Development Guidance the following risks h
				a) the alignment of the road through the private land could be developed with a route that the Council will have no control ov b) developers could look to maximise the density and volume of housing;
				<ul> <li>c) the Council will have little control over the quality of the housing delivered;</li> <li>d) level of green space provided for the creation of the Country Park may be reduced to accommodate a larger built environm</li> </ul>
				e) quality of the local centre may be affected and not be provided in the ideal position on the site;
				f) typically on developments like Stainsby, each developer will appoint its own agent to manage the green space provided, lear agents managing the Country Park; and,
				g) the Masterplan is developed following a full public consultation and takes into account the desires of the community, without developers and will not be reflected in the development.
				Am I correct in thinking this means that as of yet no decision has yet been made on who will maintain the green areas yet sho
				Also in FAQ
				How will the green space be managed?
				Usually developers will look to appoint private companies to manage and maintain public green space created by new develop seek
				to take on the ownership and management of the Country Park to ensure it is maintained and protected moving forward.
				Again this reads to me that as of yet no decision has been made on who will both own and maintain the land?
				Surely these decisions need to be made before anything is given the go ahead as the potential costs to the house owners could concerns is that the prospective house owners are not made aware of these additional costs that would come their way throu
				standard fee may well only be £69 a year to start with but cost could very well escalate that the house owners would be liable

have been identified:

over;

ment;

eading to a number of different

hout it they are not heard by

hould the housing development go ahead?

lopments. For Stainsby, the Council will

ould be rather large and one of my main ough addition service charges. The ple for.

Name	Organisation (where applicable)	Agent	Organisation	Please provide any additional comments you may have regards the draft development guidance.
Helena Gordon				I believe that by allowing a road and housing to carve up the natural space, Middlesbrough Council have demonstrated tha housing first. Any consideration towards promoting the area as a green space is laughable. Due to the road it will not be an a playing and the noise levels and subsequent pollution will make it a no go area except for the poor people who buy those house always the intent of the Council to build the road but to dress it up under the guise of a woodland park beggers belief. Until you address the infrastructure no housing should be built as it inevitably creates more problems. The Marton crawl be roundabout the new road leads onto to give access to the A19 is already problematic during rush hours so this new road lead decision has already been made so this "consultation" is a total sham. It will be done and the Council is just dressing it up by
				woodland park . We are all familiar with artists impressions of how wonderful the area will be and the reality is never the sar I feel you may as well build the road as you have already decided to, but dont take us, your tax paying public for granted . We have been served and will have our say at the next opportunity. Ben Houchen is fighting to create a green environmental ar area and the Council does this? Its high time you all sing from the same Hymn sheet and prove to everyone that we are mov Middlesbrough, greed comes first.
				I object to this debacle and feel sorry for the people who live sandwiched between the A19 and this new road Country park
Henry Cumbers	Historic England			Historic England is the Government's statutory adviser on all matters relating to the historic environment in England. We are established under the National Heritage Act 1983 and sponsored by the Department for Culture, Media and Sport (DCMS). W places, providing expert advice to local planning authorities, developers, owners and communities to help ensure our historic enjoyed and cared for. General comments Historic England welcomes the preparation of a masterplan for the delivery of a strategic site at Stainsby Park which will supp allocated under policy H21 of the Housing Local Plan (2014). Paragraph 185 of the NPPF requires plans to set out a positive strategy for the historic environment. It is important that the p appropriate take opportunities to enhance heritage assets and their setting. We are concerned by the current absence of any reference to the historic environment within the draft masterplan documen relatively few designated heritage assets within proximity of the site, the site lies within very close proximity of the Scheduleo (List UID 1016352). The site may also be of archaeological interest.
lan Marron				Please remove reference to SWWE and link to Mandale road.

hat it has put the increase of council taxable n area young families will be gathering and houses.

ef.

became the Acklam crawl and the ading directly onto it is bad planning. The by planting a few trees and calling it a same. Honesty is preferable to being lied to.

We are all tired of the lies and deception we area to attract jobs and business to our noving forward but as usual in

ark it will NOT be.

re a non-departmental public body We champion and protect England's historic ric environment is properly understood,

oport the proper planning of the site

plan seeks to both conserve and where

ent. Whilst we acknowledge that there are led Monument of Stainsby Medieval Village

Name	Organisation (where applicable)	Agent	Organisation	Please provide any additional comments you may have regards the draft development guidance.
lan Rogers				The pandemic has changed the way we work and live, as well as increasing our love and respect for the natural environment. Building on mature meadows, destroying habitats and endangered species goes against everything that a responsible council
Ina Tullo				This road is I'll thought out and will be a dangerous addition to the traffic system. The Meadow will no longer be fulfilling its p
J Duffy				I just wish to say I don't agree with the plans you have for Stainsby, it should be left alone, people are happy with it as it is and when people and dogs enjoyed the greenspace which was essential for everyone's wellbeing and mental health and still is ess long walk right from Low Lane to Mandale Road with no busy roads. The precious green space is going to be spoilt, overcrowd a concrete jungle and a dangerous busy road also close to the A19. Dog walkers will no longer be able to let their dogs off the the only precious safe green open spaces left as I have been able to do for over 45 years and people with young children will r because of the new road that is planned. The wildlife will be disrupted as well, there are deer and sparrowhawks and other will The next thing that will happen is you will build a shopping development to cater for these houses and take up even more value the next thing that will happen is you will build a shopping development to cater for these houses and take up even more value the next thing that will happen is you will build a shopping development to cater for these houses and take up even more value.
Jacqueline Jones				I would like to see the area to be considered a Nature reserve with appropriate access .cylce routes for families
Jacqueline Young				At least its a draft, go back to the drawing board and find another option for the road
jamie barber				frankly, none of this should go ahead. you're planning to destroy natural green space and animal habitats that are at a premiu
Jamie Killington				As a local resident I am very concerned about the future development. Acklam has very little green space as it is; with avenue of Trees being the only outlier, (Mill Hill also potentially being fenced/s In a time where people need outdoor space for physical and mental health I feel the decision to build on Mandale meadows is I understand money needs to be made as funding is very low, but this could have many knock on affects.
Janet Jackson	South Tees Hospitals NHS Trust ( Radiographer)			This area means a lot to the local people, more so as a result of the Covid pandemic, as it has provided a very accessible place destress during what has been a very difficult time. I have visited this space in sections or walking the length of the green belt to the Tees Barrage. At certain points, there are no houses visible and very little noise from the A19 to be heard and it provide centre of population. I feel that this space needs care taking of it and that the road through the Mandale Meadow would spoi the local users, the many activities which are possible, the wildlife and the overall health of the town. I appreciate there may infrastructure but not through the green belt and Mandale Meadow. This is a decision which needs to be made with care bec the damage will be irreparable.

t. cil should be doing.

### purpose.

nd it was also a lifesaver during lockdown assential for peoples wellbeing. It is a lovely wded and congested with houses becoming he lead for a bit of safe freedom on one of I not be able to have them running carefree wildlife that go in the present woodland. aluable green space, it will never end.

ium in Middlesbrough.

I/sold off in the future).
s is pretty tone deaf.

ce to escape, exercise, socialise and elt, starting from Hemlington Lake through rides a natural country space within the poil and negatively impact on this area for ay be a need for additional road ecause if the wrong decision is taken now,

Name	Organisation (where applicable)	Agent	Organisation	Please provide any additional comments you may have regards the draft development guidance.
Janet Johnson				I have no suggestions for alternate route but strongly object to the spine road planned route. It will cause too much congestio the noise will be unbearable. My main complaint that I expressed before is the land it will destroy is so beautiful and home to of plants. This piece of land has been a safe haven for some many in this area during covid and to lose access to this amazing s When I bought my house I bought it because I was assured that this land could never be built on!
janice slater				I just wish to reiterate my request for further information relating to all of my questions and points that i have requested infor these be sent to me at janice.slater@hotmail.co.uk as soon as possible and prior to any decision being made with relation to N thank you Janice Slater
Jess Brown				To profess that Middlesbrough is going green then build a road right through a green space is just madness.
				Think about developments before granting permission. If the infrastructure isn't there then don't try and shoehorn it through
Jill Gristwood				My husband has early onset Alzheimer's disease. He still retains some independence by walking our dog on Mandale Meadow unassisted if such dramatic changes take place. We live on Preen Drive which has traffic calming measures, and trust me, these do not stop cars and motorbikes speeding dow
				confidence in the assurance that the road from the housing development will have both traffic calming and speed restrictions both 20MPH & 30MPH!) I cannot be reassured that these measures will work. Subsequently our dog walks, with the dog off the lead, will not happen. I confident that children can run around freely.
				There will be a large number of cars heading down this rd towards the A19 at all times of the day. Is there any reassurance that in 5 or 10 years time the council won't change their minds about building houses on the green at Perhaps the road is the first part of a plan to eventually build homes on the meadow as most of its regular users will be unable
Jill Hadfield				No road through Mandale Meadows

tion and the road is so close to my home to many creatures some protected and lots og space would be criminal.

formation and clarification on. please could to Mandale and or the SWWE road.

gh the few green spaces we have left.

ow. Clearly he will not be able to do this

down our road. Therefore we have no ons (although I've seen the speed limit will

n. Families with young children won't feel

n area? able to use this green area of Acklam.

Name	Organisation (where	Agent	Organisation	gards the draft development guidance Please provide any additional comments you may have regards the draft development guidance.
	applicable)			
Jim Smith	Forestry Commision			Thank you for seeking the Forestry Commission's advice about the impacts that this application may have on woodland. As a r Commission is pleased to provide you with the following information that may be helpful when you consider the application.
				Please ensure that all felling is clearly outlined in the planning documentation. Any trees subject to felling not identified in the subject to the need for a felling licence from the Forestry Commission.
				There is an existing Forestry Commission England Woodland Grant (EWGS 27585) Woodland Creation Scheme within the bour obligation, please contact the Forestry Commission for more information on this. The scheme is also in receipt of Farm Woodl
				There are several priority habitat woodlands within the boundary map provided which would be good to retain and manage in Standard https://www.gov.uk/government/publications/the-uk-forestry-standard This guidance sets out the UK government's including standards and requirements, regulations and monitoring, and reporting.
				We recommend a management plan(see https://www.gov.uk/guidance/create-a-woodland-management-plan) is developed f woodland sites, and that management is considered in relation to neighbouring or other existing woodland in the local landsca assistance in the production of both creation and management plans.
				The Forestry Commission would strongly encourage the applicant to consider climate change when developing their proposed temperature along with introduced plant pests and diseases mean that we there is a need to create and manage woodlands the structure along with introduced plant pests and diseases mean that we there is a need to create and manage woodlands the structure along with introduced plant pests and diseases mean that we there is a need to create and manage woodlands the structure along with introduced plant pests and diseases mean that we there is a need to create and manage woodlands the structure along with introduced plant pests and diseases mean that we there is a need to create and manage woodlands the structure along with introduced plant pests and diseases mean that we there is a need to create and manage woodlands the structure along with introduced plant pests and diseases mean that we there is a need to create and manage woodlands the structure along with introduced plant pests and diseases mean that we there is a need to create and manage woodlands the structure along with introduced plant pests and diseases mean that we there is a need to create and manage woodlands the structure along with introduced plant pests and diseases mean that we there is a need to create and manage woodlands the structure along with the structure alo
				<ul><li>Woodland adaption for resilience can be achieved through:</li><li>Planting a wider range of tree species.</li></ul>
				<ul> <li>Using seed from a wider range of origins and provenances, including planting native trees outside their natural range.</li> <li>Encouraging natural regeneration where it is likely to be successful, to encourage evolutionary adaptation and as the climate</li> <li>Protecting from damaging animals.</li> </ul>
				Further information can be found in the Forestry Commissions guide to "Responding to the climate emergency with new trees
				https://assets.publishing.service.gov.uk/government/uploads/system/uploads/attachment_data/file/892714/Responding_to_ es_and_woodlands.pdf
				Can the applicant please confirm that no ancient woodlands will be affected by the proposed development? One of the most i is the quality and inherent biodiversity of the soil, they being relatively undisturbed physically or chemically. This applies both (ASNW) and Plantations on Ancient Woodland Sites (PAWS). Direct impacts of development that could result in the loss or det ancient and veteran trees include:
				<ul> <li>damaging or destroying all or part of them (including their soils, ground flora or fungi)</li> <li>damaging roots and understory (all the vegetation under the taller trees)</li> </ul>
				damaging or compacting soil around the tree roots
				• polluting the ground around them
				changing the water table or drainage of woodland or individual trees
				<ul> <li>damaging archaeological features or heritage assets</li> </ul>
				It is therefore essential that any ancient woodland identified is considered appropriately to avoid the above impacts. Page 3
				Unfortunately, we have not been able to visit the site to develop our comments, although from looking at our mapping system targeting areas, it would appear that there are several opportunities to develop and improve riparian woodland that could pot water quality particularly in the area surrounding Blue Bell Brook.

a non-statutory consultee, the Forestry he planning documentation could be oundary of the red line and is still in dland Payments. e in accordance with the UK Forestry nt's approach to sustainable forestry, d for ongoing management of any new scape. The Forestry Commission can offer ed development. The predicted changes in s that are more resilient to these threats. ate changes. es and woodlands". to\_the\_climate\_emergency\_with\_new\_tre st important features of ancient woodlands th to Ancient Semi Natural Woodland leterioration of ancient woodland or

em and the Countryside Stewardship potentially benefit flood risk and potentially

Name	Organisation (where applicable)	Agent	Organisation	Please provide any additional comments you may have regards the draft development guidance.
Joan Hornby				I will email.
Joan Pollak				I did not see your letter about the Stainsby masterplan when it arrived, as it was only addressed to my husband so I did not op frame allowed for the public consultation of only 4 weeks, given the implications of the plan on the local community. As we ar the middle of a pandemic, a much longer time frame of at least 4 months should have been given. Certainly it would have been with our neighbours and fellow residents affected by this and at public meetings with your department with maps, plans and it meetings, which would have been possible if we were allowed to meet up. As the letter was unhelpful and the map on the rev long time to access the information and I have been unable to access any on line response form. . I feel that generally we need to reassess future needs following the likely changes brought about by the pandemic. It is now continue working from home which will have a considerable effect on commuting and the need for offices. There may be muc with the growth in internet banking and shopping on line. People have appreciated their local environment and outside space and offices at home. This will have an effect on what sort of development is now desirable and given the cost of the pandemic I look forward to hearing about the outcome of this consultation and seeing amended plans.
Joanne Coe				If the current plans go ahead, the whole of Mandale meadow will be destroyed. It's a place of natural beauty; a place that is I which are endangered; it is a place of quiet and calm; a place that has helped people's mental health; a place that has stood for untouched for many more. Should the current plans go ahead, the meadow will be destroyed. The noise pollution will make L increase and consequently ill health of residents will increase; children will have nowhere to play; mental health and well-beir called country park - as we all know antisocial behaviour in acklam in out of control at the moment. Traffic will be unbearable at exit point, which will back up on surrounding roads. People's commute times will increase, stress will increase. I will not fee nearby and a county park that will attract people that I don't want out the back of My house. This truly is a dreadful idea for a fully investigated - look at the loop road. I would like to see evidence / investigations into this matter.

copen it . I am disappointed at the time e are in the middle of a lockdown situation in been helpful if it could have been discussed and illustrations like we had at previous reverse lacking any detail, it has taken me a

ow likely that many more people will such less demand for travel to town centres ace more and are wanting larger gardens nic, what will be affordable.

is home to a myriad of wildlife, some of d for years and should be allowed to stand e Livng nearby unbearable; air pollution will eing will suffer; youths will abuse the so ole; the sheer volume will cause congestion feel safe in my garden with a road running or all. There's an alternative that should be

Name	Organisation (where applicable)	Agent	Organisation	Please provide any additional comments you may have regards the draft development guidance.
Joanne Mitchell				The A19 has already been widened at some cost in terms of physical and mental health and the general well being of resident regarding noise and air pollution and ought not to be made worse still by this imposition. The road would destroy the meadow.
				These sad plans they have to ruin one of the most beautiful parts of Middlesbrough not to mention the habitat of wildlife that Greenspaces are very precious and need to be kept as they are. Years of conservation and preservation work has been investe being given to understand it is protected, a greenbelt where no building or any development may ever take place. It may neve it was the subject of a Deed of Covenant, the land having been gifted to the people of Middlesbrough in perpetuity. A road is service a housing estate.
				At the end of the day destroying a pristine meadow which is rich in biodiversity and has never been 'treated' with pesticides a and vandalism and makes a laughing stock of the council's One Planet Living and green strategies. There was always another option, the 'developers' could create an estate loop road similar to the one at Trimdon. The council has stated they won't even pay local residents a penny in compensation for taking our public amenity from us and
				pollution, damaging our health. the disruption, destruction, the irreparable damage, and the blatant disregard for people who have lived here and who have care and preservation, and who will have their lives destroyed, just beggars belief. Residents already suffer the constant excess
				inflicted upon them. To think that there are those with the power who lack the empathy and the understanding, or thought a meadow and those who live close by is unbelievable.
				The residents in the Ayresome ward would no longer be able to access Mandale meadow from Mandale Road. It will impossib including those of us who live a 2 minute walk from the current entrance to Mandale meadow is because it would involve wal proposed roundabout. The road on OUR meadow stopping us accessing OUR meadow is the issue. All this nonsense about "yo
				insult when you are planning something which prevents us from accessing OUR green space. The remarkable thing about this is some of the language used in the document to describe the proposed plan: "To create a di exists that will be destroyed by the building of so many houses. The plan to create this "diverse ecosystem" on land which has and pollution from the building process while destroying a pristine meadow which is genuinely a diverse ecosystem containin marked on this map of Mandale meadow. They know this because the map and the legend were included in the Greenstuff re The area is home to rare species flora and fauna, which have taken decades to fully establish, all of this would be destroyed. The faux manufactured country park, cannot, and will never, as if by magic, replace this.
				Mandale Meadow is well used and loved by many, an accessible place in which we are able to walk and relax. Residents currently suffer excessive noise and air pollution levels 24/7 owing to the proximity of the A19how can it possibly bring yet another road even closer to homes.
				When the A19 was widened residents received compensation for the loss in value of their homesbut despite the proposed re we would not receive any such award for all of our lossesthe loss of peace, and of mental and physical health These of co not what we want.
				The notice delivered to each resident shows a basic outline of the area concerned, part of which is Mandale Meadow at the to impression that the entire area will be Country Park, along with which would come 1700 houses, not forgetting the so called F A19 and serve the 1700 new homes. The plan actually shows the road through Mandale Meadow which would discharge traf adjacent to residents homes where the current car park is now situated, actually at the foot of their gardens.
John				Will this be monitored by camera and have a fair level of security?i don't want another albert Park where you have major issu Its a great idea in principle but I don't want another no go area ruined by drug misuse and anti social behaviour.theres plenty the park which the police can't control. Its a great idea but I fear the few will spoil it for the majority of good people.
				People speeding around on off road bikes and kids littering empty cans and bottles all over every weekend will be problemati

#### ents. Issues exist which require resolution

hat will disappear without the meadow. ested. People moved close to the meadow ever have been a designated greenbelt but is being planned through the meadow to

and herbicides, is nothing short of ecocide

and subjecting us to increased air and noise

ve been involved during many years in the cessive traffic noise...and the pollution t and consideration for people who use the

sible for people in the Ayresome ward, valking straight across two lanes of the "you are getting extra greenspace" is an

diverse ecosystem" etc when one already has been polluted by herbicides, pesticides hing Red and Orange endangered species f response to the 2018 LP.

ly be considered in any way acceptable to

d road being routed even closer we are told course can never be compensated for. It is

e top of the 'plan'. The notice gives the d Relief Road, to ' relieve' congestion on the raffic onto Mandale Road, at a junction

ssues with drugs and crime. ty of issues with that at trimdon shops and

atic

Name	Organisation (where applicable)	Agent	Organisation	Please provide any additional comments you may have regards the draft development guidance.
John and Janet Roebuck				Our overall conclusions and response to the Council.
				1. We do not support the Country park and masterplan as put forward by the Council for the following reasons:
				a. The Council has not followed the requirements of the NPPF, which:
				i. requires the preparation and review of all policies to be underpinned by relevant and up to date evidence and
				<ul> <li>ii. places a duty on local planning authorities to co-operate with each other, on strategic matters that cross administrative bou</li> <li>1. Policy H21 was adopted in November 2014.</li> </ul>
				2. Its requirement for a spine road was based on evidence taken from a
				report produced in October 2013, which had used a base year of 2005
				for traffic journeys
				3. That same report required a further study to determine the extent of
				mitigation that would occur if the SWWE was undertaken
				4. Council has subsequently modified Policy H21 in relation to the
				protection of Mandale meadow from housing. However, it has not
revisited the basis of the October 2013 r	revisited the basis of the October 2013 report which is outdated, as will			
				be shown below
				<ol><li>Council has failed to address improvements to the road schemes</li></ol>
				associated with the A19/A174 junction, that occurred in 2016
				6. Council has failed to provide evidence of co-operation with Stockton
				Council in relation to the impact of their Local Plan policies on the
				Strategic Road network, key route networks and the junctions at A1130 and A174
				7. Council has failed to take account of road schemes that have not
				materialised, that have an impact on the Stainsby development. Again,
				these are referenced below
				8. Council has failed to review other relevant housing policies at Coulby
				Newham and Nunthorpe Grange, to determine whether they are still
				relevant, in light of the changing demographic nature of Middlesbrough,
				based on both the 2014 household projections, for assessing housing
				needs and the latest available 2018-based ONS population projections, for
				social and economic implications
				b. The lack of honesty, openness and transparency associated with the basis of the consultation process, given the intervention
				Deputy Mayor and senior officers of the Council, mid-way through the consultation period
				i. It is evident that responses to the consultation will not be treated objectively, given the views of senior officers, in the Coun
				ii. It is apparent that, for consultation responses to be treated fairly, an independent review team needs to be appointed to a
				officers have demonstrated their bias in relation to the country park and masterplan
				c. Insufficient evidence to substantiate the assertions made by the Council for the Country park and masterplan, e.g.
				i. Supporting evidence is required in relation to net gains in biodiversity, climate change resilience and ecosystem services to t
				ii. No reference is made to volumes of traffic likely to use the spine road, assessment of air pollution and the means by which
				achieved
				iii. Given the scale of the masterplan, consideration of financial issues is sadly lacking and has been brushed over in supporting
				repor

oundaries

tions and mixed messages from the Mayor,

uncil, that the spine road must proceed assess the responses. Clearly, Council

o the wider environment ch national emissions targets will be

ing documentation, particularly the FORE

ed populations, households, jobs, workers

Name	Organisation (where applicable)	Agent	Organisation	Please provide any additional comments you may have regards the draft development guidance.
	applicable)			and trips produced, to ensure that the original assumptions are still sound.
				i. Relevant, up to date evidence, from the Office of National Statistics (ONS) indicates that the ARUP population and househol
				to be significantly over-stated. This means that the assessment of trips produced will equally be overstated.
				Demographic projections used by the ARUP transport study in March 2014 have not materialised.
				Population Households
				Year ARUP
				Model ONS 2018- based Difference ARUP
				Model ONS
				2018- based Difference
				2020 142,478 140,423 -2055 60,051 57,078 -2973
				2030 146,513 139,361 -7152 63,652 57,330 -6322
				2035 147,943 139,070 -8873 65,349 57,809 -7540
				The 2018 based ONS projections show that the population and household numbers for Middlesbrough in 2035, are far less th
				projections. Hence, decisions based on the assumptions arising from the ARUP model, should now be disregarded and a new
				demographic and economic conditions as they stand now and projected forward.
				The Tees Valley Local Industrial Strategy Evidence Base, provides a good basis for developing a new model. This is referenced
				Implementation Plan, (LIP) which also makes the point that:
				"an integrated transport networkwill reduce dependence on the private car, thereby improving accessibility and releasing c
				need for expensive (and often unaffordable) highway improvement schemes"
				Demographic projections used by the ARUP transport study in March 2014 have not materialised.
				Population Households
				Year ARUP
				Model ONS 2018- based Difference ARUP
				Model ONS
				2018- based Difference
				2020 142,478 140,423 -2055 60,051 57,078 -2973
				2030 146,513 139,361 -7152 63,652 57,330 -6322
				2035 147,943 139,070 -8873 65,349 57,809 -7540
				The 2018 based ONS projections show that the population and household numbers for Middlesbrough in 2035, are far less th
				projections. Hence, decisions based on the assumptions arising from the ARUP model, should now be disregarded and a new
				demographic and economic conditions as they stand now and projected forward.
				The Tees Valley Local Industrial Strategy Evidence Base, provides a good basis for developing a new model. This is referenced
				Implementation Plan, (LIP) which also makes the point that:
				"an integrated transport networkwill reduce dependence on the private car, thereby improving accessibility and releasing c
				need for expensive (and often unaffordable) highway improvement schemes"
				e. The ARUP report indicated that both the Longlands to Prissick link and the SWWE improvement schemes needed to be test
				is afforded by the infrastructure.
				i. There is no evidence, provided publicly, to demonstrate that the tests have been undertaken. Council is requested to provid
				using the new strategic transport model.

old figures have subsequently been proven than those used by ARUP for its 2020 w traffic model re-run, reflecting the ed in the Middlesbrough Local capacity on the road network, without the than those used by ARUP for its 2020 w traffic model re-run, reflecting the ed in the Middlesbrough Local capacity on the road network, without the ested to identify the scale of mitigation that

vide the necessary evidence by a re-run

Name	Organisation (where applicable)	Agent	Organisation	Please provide any additional comments you may have regards the draft development guidance.
				ii. Council should make its position clear on the Longlands to Prissick link and assess the implications of not proceeding with the
				1. If this road does not go ahead, what is the alternative mitigation that is being
				planned to enable the development to go ahead in full.
				2. Alternatively, how many dwellings will not be able to be provided, if no alternative mitigation is generated?
				f. The Council has not produced a detailed, robust business case to assess the relative merits of the 4 options for the road sup required by the Transport Appraisal Guidance, referenced in the FORE report.
				i. Capital costs associated with the 4 options range from £10-£25m, for Option 1, through to £100m+ for Option 4
				ii. No indication has been given to the number of dwellings that can be supported by a loop road in Option 1.
				iii. No assessment of affordability has been provided for any of the options or any funding streams
				iv. It is essential that the Council has the full objective assessment provided by a detailed business case, before committing to
				v. The business case should assess all four options in detail
				vi. There is no reference or commitment from the TVCA Road Implementation Plan 2020, which deals with Key Route Networ
				the SWWE. Assertions in the FORE initial option assessment report, EAST assessment, are therefore invalid, in terms of its fun vii. Given the scale of investment needed in relation to the Council's preferred option, there is no specific reference in the Mi
				g. The Council has a duty to co-operate with other councils, where there are common issues. There is no evidence of consulta of the major reasons for the SWWE, is to address capacity and congestion issues on the A19 and the respective junctions at the impacted by traffic from both Middlesbrough and Stockton
				i. The ARUP report, from 2013, referenced work associated with the Portrack Relief Road and the Parkway extension, both scl
				in providing additional capacity to support the growth peaks in south west and west Middlesbrough.
				ii. Clearly, liaison on these schemes, together with the impact of any further housing and commercial development that could junctions, should be assessed and built into a new transport assessment
				h. The Council should review the need for new housing developments in the south of the town, in light of the issues associate to Prissick link and Nunthorpe park and Ride.
				<ul> <li>i. The Council already has a 10-year supply of housing based on its latest 5 year housing land supply.</li> <li>ii. Reduction in the development of housing sites in south Middlesbrough, would reduce the pressure on the A19 / A174 junct dwellings) and Nunthorpe (250 dwellings) could be de-allocated from the new Local Plan, without any significant detriment, a living sites nearer to the centre of Middlesbrough being prioritised.</li> </ul>
				i. The Executive report of 22nd December, makes a number of claims in relation to:
				<ul> <li>i. the catastrophic impact on the town's overall housing growth plans</li> <li>1. 643 dwellings have already been approved for the Stainsby site.</li> </ul>
				2. The Council itself has reduced the scale of housing development by 100
				dwellings as a result of its decision on Mandale meadow. This leaves around
				900 dwellings for future development, equivalent to 1/10th of the total
				potential housing allocations presented to the LPMWG on 22nd December
				3. The Council has not quantified the number of dwellings that would be lost as a result of a Loop road option being developed
				ii. 5-year housing land supply 1. The table below shows the current position reported by the Council
				Deliverable supply of Housing

this link upporting the Stainsby development, as to a masterplan that could be undeliverable orks across Teesside, to support funding of unding source. Aiddlesbrough LIP to this scheme tation with Stockton Council, given that one the A174 and A1130, both of which are chemes within Stockton, that would assist ld impact on the A174 / A19 or A1130 / A19 ted with road schemes at SWWE, Longlands nction. Schemes at Coulby Newham (1000 as a result of substitution of new urban

Name	Organisation (where applicable)	Agent	Organisation	Please provide any additional comments you may have regards the draft development guidance.
				Ref Number of dwellings
				A Five-year requirement 2020/21 to 2024/5, including 5% buffer 1344
				B Deliverable supply 2020/21 to 2024/5 2686
				C Deliverable supply over and above the five-year requirement (C=B-A) 1342
				D Average annual requirement 2020/21 to 2024/5 (D=A/5) 269
				E Deliverable supply expressed as a number of years (E=C/D+5) 9.99 years
				The only sites identified in the 5-year housing land supply, associated with Stainsby, are the sites at Brookland Park and Brook
				amount to 164 dwellings. If these were not to go ahead, the impact on the 5-year housing land supply would be to reduce the years, this would fall to 9.37 years, from the 9.99 years
				iii. achievement of the Medium-Term Financial Plan
				1. The table below shows the delivery of new dwellings against the 2014 Local
				Plan expectations
				Housing growth compared to 2014 local plan assumptions
				Year Local Plan assumption Actual delivery Difference
				2014-15 300 678 +378
				2015-16 300 557 +257
				2016-17 300 536 +236
				2017-18 410 408 -2
				2018-19 410 592 +182
				Total 1720 2771 +1051
				2. The scale of actual delivery achieved (61% increase) against the Local Plan
				assumption implies that the growth in Council Tax cumulatively over the 5-year
				period will be sufficient to meet the MTFP.
				3. For 2019-20, the Council has also indicated that it achieved actual delivery of 655
				dwellings against its average of 410 dwellings per annum, again, further
				evidence that MTFP targets, associated with Council Tax growth and New Homes
				premiums are being achieved 4. The Council anticipates delivering around 500 dwellings per year for the next 5
				years
				As such, Council Tax revenues and New Homes bonus will be achieved to meet MTFP requirements. Taken together, there is r
				report
				2. In light of the above points, we support the option of a loop road to serve the Stainsby development. In our opinion:
				a. The Council should have undertaken a masterplan for the entire site of 1670
				dwellings, prior to the start of the development
				b. The initial stretch of the Jack Simon Way is not fit for purpose as a spine road,
				given that the access has not been planned to deal with the volume of traffic that
				a spine road may attract
				c. Introducing a spine road, along what is an estate access road, will be detrimental
				to the public health of residents living along Jack Simon Way
				d. There is insufficient evidence to support a spine road, given the over inflated
				population and household figures used in the Arup report



Name	Organisation (where applicable)	Agent	Organisation	Please provide any additional comments you may have regards the draft development guidance.
				<ul> <li>e. The Council should protect Mandale Meadow and Bluebell Beck and avoid inflicting harm on the natural environment</li> <li>f. The Council has failed to take account of the option to reduce uncommitted new housing developments in the south of Middlesbrough in light of the infrastructure issues associated with the Longlands to Prissick link and the Nunthorpe park and ride schemes.</li> <li>g. In funding terms, the loop road is the most cost effective option, if costs contained in the FORE report are to believed, and is likely to meet viability tests for developers, albeit, allowing for a marginal reduction in the overall number of dwellings to be developed on the site</li> <li>We are happy to discuss the points in more detail if required.</li> </ul>
John Baines				I do not support the introduction of a new spine road as it will increase traffic congestion on an already busy Mandale road. I the green space in particular Mandale meadow.I would fully support the creation of a country park in the area without a spin along the same route and divert the cars onto the A19 North and south.
John campbell				Please rethink this proposal - there are alternatives

ad.It would destroy the peace and beauty of spine road for vehicles.Build a cycle path

Name	Organisation (where applicable)	Agent	Organisation	Please provide any additional comments you may have regards the draft development guidance.
John David Duffy				Please don't listen to the few. Facts need to be presented, not the fake news that has been passed through peoples doors, du seen posters that i thought was designed by middlesbrough council, but upon closer look, the logo has been amended to Midd this is clearly misleading and smacks of fake news.
				Please also don't think that only those who have provided comments through this process are those who are the only ones int only really hear the view of the campaign group. This is the minority of NIMBY views. I have seen via social media, outside of perception of the scheme. This will attract people not only from Middlesbrough, but hopefully people from wider afield, maki to come visit and live.
				Well done
john				I have made the comments that I feel are needed about this proposed development in the initial comments section.
moses John Reid				One other point which has come to light is the septic tank overflow line from Stainsby Hall Farm house & other residents (inclu present exits into a gully North of all properties which appears to be in the middle of a proposed housing development.
				In November 2015 we had an issue over the style between our property & The Weightmans property whereby an elderly gent on the Weightmans land and then again on our mutual style between our properties.
				As you may recall at our meeting at that time at the said style, I offered this same solution up to you then whereby you inform history of this track with a view to extending the lane to accommodate a bridle way as well.
				After bringing this to your attention three times now I am therefore at a loss as to why, after 3 years, this was not incorporate country park.
John White				I confirm that I support this plan.
Jonathan Hills				How will the creation of the park affect the residents currently living in the boundary? Will they still be dependent on private landscaping companies or green area maintenance?
Judith Harbron				No development please think of the people who live in the area and use the space, not much grass land left we need to protect used the land is, it is been a lifeline to a lot of people especially during the pandemic. The plant life and wildlife need to be con being.
Judith Maunder	Friends of Mandale, Greenstuff,			No road through Mandale. The features for the estate are acceptable for new residents but it shouldn't mean Ayresome ward through Mandale.

s, during a pandemic may i add. I have also Middlesbrough Moving Backwards. I think
es interested. You will through this process e of the campaign pages, a positive making Middlesbrough a place people want
including my property The Cottage) at
gentleman had fallen over the second style
formed me you were already looking into the
rated into the plan for the forthcoming
rotect. You need to get out and see how well e considered we need this space for our well-
ward residents have to suffer for it. No road

Name	Organisation (where applicable)	Agent	Organisation	Please provide any additional comments you may have regards the draft development guidance.
	resident very local to Mandale Meadow			
Julia Povey				Mandale meadows was gifted to the people of Middlesbrough. It should remain ours as a natural green space forever. Future natural green space, not a manufactured one that can never bring the same benefits as a natural beautiful area. And once it i
				NO ROAD THROUGH MANDALE MEADOW/WOODS
Julie Riley				NO ROAD THROUGH MANDALE
				More than likely this is a decision already made, the area should not have to put up with a road so close to people's houses, t people's health and wellbeing. The council supported the last campaign at Newfield and needs to put help into supporting th walks and plenty of wildlife it will be an absolute disgrace to allow this to be taken away
Kabaser Ajaib				I don't give consent for stainsby Park scheme(through road mandale). I belive their is a lot of wildlife that are close to being en have a child with a disability who loves the stainsby meadows and enjoys its natural land. We will be seeking further action if changing in my sons timetable of exercise and enjoyment which would cause his great distress and self harm.
Karen Watson				You are just proving what people already know ,You don't care about what we have , in town is a dump empty spaces no hour your killing wild animals hedgehogs ect that are on a great decline thanks to people like you, who pretend you want to do the less! how much money have you all made in your back pocket putting a slip rd in, which we do not need through a much used
Kate				Plese reconsider this disastrous plan and leave the residents with some green space in which to walk.
Bowe Keith Russell				No road through Mandale Meadow
Keith Young				No road through Mandale, you can do what you like on the private land

re generations should benefit from this as a t is lost, it is lost forever.	
the noise and pollution is not right for this one, the area is a greenbelt with lovely	
endangered of their natural habitat. I also if this continues as it would cause life	
uses (where houses used to be )instead ne best for this planet, you could'nt care ed meadow by walkers, visitors ect	

Name	Organisation (where applicable)	Agent	Organisation	Please provide any additional comments you may have regards the draft development guidance.
Lauren Teate				Horses should not be allowed to use this site along Bluebell Beck. Many people do not know how to behave around horses an for local wildlife and dog walkers. Allowing horses, cyclists and hundreds, if not thousands, of visitors access to the site on 3.50 habitat is going to completely ruin the place for the local residents and for the wildlife. The paths should be kept to the housin encroach onto Bluebell Beck at all. If this must happen, there must be places for wildlife to be left undisturbed that are inaccessible to dogs, horses and people. I to be walked off lead where they cannot run onto roads, housing estates or come into conflict with children, cyclists and horse and dog walkers are being pushed out of greenspaces and this creating more problems in the local areas. Dogs are an integra ignored and must be considered in the local plan. Wildlife should be at the heart of the Country Park, not people. There has been barely any mention of mitigation for the distur disappointed that no surveys or studies have been done by any local wildlife group/organisation/charity. I, myself, have done have evidence of red listed species using this area for breeding. I have brought this up several times and it seems to have been the documents that list the species residing/breeding on Mandale Meadow.
Leah Davey				This site allocation will cause SIGNIFICANT detrimental impacts to the existing wildlife site at this location. It will destroy the clandscape and loss of visual amenity. Mandale meadow is frequently used and much loved by resident, who were NOT proper publication. This housing development is wholly unnecessary given the large supply of deliverable sites elsewhere on brownfield. This rem major open space. It is also adjacent to an existing green wedge. Development adjoining green wedges can have a significant of Serious thought needs to be given to the validity of this entire scheme. Times have changed and residents are not happy. The up-to-date circumstances, evidences and policies, including the revised National Planning Policy Framework and recent five yet the light of a post Covid Middlesbrough.
Liam Harris				This proposal should never have gone past an initial idea, the council don't have the knowledge or funding to make this work

and I fear this will be yet another problem .5m paths that cut through every bit of sing estate side of the beck and not

In addition there must be places for dogs rses. As mentioned previously, dog owners ral part of our culture and cannot be

turbance of wildlife at the site and I am ne many surveys along Bluebell Beck and een completely ignored. lease find attached

e character and openness of the agricultural perly consulted prior to the 2014 local plan

emains one of the last irreplaceable areas of nt detrimental impact.

he new local plan should be designed given e year housing land supply assessment, in

rk long term.

Name	Organisation (where applicable)	Agent	Organisation	Please provide any additional comments you may have regards the draft development guidance.
Linda Barker				Please take into full consideration the representation you have received from CPRE and the open letter from Greenstuff Mid The current road at Jack Simon should loop through the current housing. Further development should be halted at this site a Newham and Nunthorpe. This would then not impact on infrastructure and Highways England would not disapprove. This housing allocation is not necessary and should stop. Any 'country park elements' should remain within the site already under construction and NOT damage the area on Mandale connecting green spaces by the addition of landscaping features, footpaths, cycle paths, play equipment or 'desire lines'. This site allocation will cause SIGNIFICANT detrimental impacts to the existing wildlife site at this location. It will destroy the landscape and loss of visual amenity. Mandale meadow is frequently used and much loved by resident, who were NOT prope publication. This housing development is wholly unnecessary given the large supply of deliverable sites elsewhere on brownfield. This rer major open space. It is also adjacent to an existing green wedge. Development adjoining green wedges can have a significant Serious thought needs to be given to the validity of this entire scheme. Times have changed and residents are not happy. The up-to-date circumstances, evidences and policies, including the revised National Planning Policy Framework and recent five y the light of a post Covid Middlesbrough.
Linda Hyde				I am concerned about the amount of traffic that will be generated. The additional houses will make it difficult for the residen greatly and has been shown that pollution could cause an increase in the illnesses of older people and children. The increase particularly Acklam Grange will cause more problems with traffic on Heythrop Drive during morning and evening school time access to Mandale Road during these times.
Linda Hyde Linthorpe /Acklam				We have lost too many green spaces and this will have a detrimental effect on people's health. There has already been studie dangerous. FORGET ABOUT IT
Resident Lorraine				There will be too much traffic and for those of us who live nearby it will be a nightmare trying to get in and out if Mandale Ro
Meynell				
Lynn Blagg				Leave site as it is to enable residents and others to use it in its natural state for exercise and pleasure and avoid destruction o fauna and avoid excess traffic in the area.
Lynne woodwar d				Need to implement Option 1 loop road only to protect habitat and fauna
Malcolm Chilvers				I think I have already said it.

ddlesbrough. and other greenfield sites in Coulby
le Meadow, Newfield Meadow or the
e character and openness of the agricultural perly consulted prior to the 2014 local plan
emains one of the last irreplaceable areas of nt detrimental impact. ne new local plan should be designed given year housing land supply assessment, in
nts. The level of pollution will be increased e of children going to schools in the area es. It is already difficult to leave drives and
lies showing that traffic air pollution is
Road

n of wildlife habitats and ageing flora and

Name	Organisation	Agent	Organisation	Please provide any additional comments you may have regards the draft development guidance.
	(where applicable)			
Malcolm Watson				I genuinely believe that if local people thought that they could really believe there was any chance of the finished development looking anything like the pictures in the Masterplan, and if the road was a local road with a 30mph limit and traffic calming (or, better still, 20mph) designed to discourage through-traffic rather than being a "relief road" rat-run then there would not have been the amount of resistance that there has been.
				My concerns are as follows: The "Country Park" that has had so much publicity is badly defined. Part of the problem arises from the mixture of terminology that is being used. We have "Country Park", "Open space", "green corridor", "green space", "green public space" etc but without better definition there is no reason to think that developers will abide by the vision.
				Developers appear to have little respect for Councils' plans (ref recent St Davids decision) so it is difficult to see this consultation as more than a box-ticking exercise - it would be nice find that I am wrong ! At the end of the day it appears that the details in the Masterplan are just aspirations and are largely outside the Council's control. Phrases in the document such as "Significantly greater housing numbers suggested by developers leading to greater densities are likely to be resisted unless there are as yet unknown viability concerns" do not inspire confidence.
				I have nothing against a road per-se. But I do have strong objections to the creation of a rat-run. The idea that the solution to congestion on a 3-lane dual carriageway is to build a road though a housing development frankly beggars belief. I assume that there has been a traffic management/flow report/projection done for that roundabout and for the short stretch to the Mandale/A19 roundabout as part of the Stainsby design but I cannot see how it can be made to work.
				Further details to all of these points are contained in the attached Word document
Margaret Elliot				Good idea to increase the already existing green space into an enhanced country park but will it actually happen? The developments at Whinney Banks and Coulby Newham have been left with much lacking in the promises made.
Margaret Jackson				It would seem that additional housing is going to be built, though this may no longer be suited to the needs of the populaiton in the future. To service this housing my prefered option, which does not endanger the wild meadow with all it's benefits for mental and physical wellbeing and the climate would be: • Option 1: Internal Loop – this would be an extension to/from the existing termination point of Jack Simon Way, but would not provide a connection to the A1130 to the north, thereby avoiding the need to cross Blue Bell Beck.
Martin				Option 1 please
deacy Martin deacy				There are major problems with this construction. The general public do NOT want to his road and subsequent houses as the green belt is too precious to lose. Think about the mentsl health of Middlesbrough residents and leave this on the drawing board.

Name	Organisation (where applicable)	Agent	Organisation	Please provide any additional comments you may have regards the draft development guidance.
Martyn ROSE				Please read my earlier comments.
				This entire form is also unnecessary complicated which presumably is to ease the passing of the plan.
				A public facing form should not require the mentality of a solicitor in order to complete.
Matt Ridge	Homes England			I would firstly like to thank you for the opportunity to comment on the consultation relating to the Stainsby Country Park and
				Homes England is the government's housing accelerator. We have the appetite, influence, expertise and resources to drive poland to developers who want to make a difference, we're making possible the new homes England needs, helping to improve
				Homes England does not wish to make any representations on the subject project
				at this time. We will however continue to engage with you and any further requests
				as part of the future decision-making process for the project, as appropriate.
Matthew Rowe				I'm in full support of the master plan proposals and everything is fine in my opinion, I would like the plans to remain unchange
Matthew Shippey				We already have a beautiful green space. The country park plan is just a sham to get the road in. People are not fools. What protecting for future generations. I'm not against new housing developments, I'm against building roads through our limited g
Michael Starford				Experience with Covid has reinforced the message that "space" and connecting with nature are essential ingredients of well b woodland is an established recreation area. We are concerned that in general the land within the Middlesbrough boundary is more difficult to see where Stockton and Middlesbrough ends as they gradually merge There is not much left of sizeable and accessible natural areas for public recreation.
				My main reservation is the impact of the through road on existing traffic and the line it takes (with the additional space of the Meadow. It splits the area into two wedges. Unless calmed or screened it would be a hazard to pedestrians and dogs.
				We would also wish that there is a good blending of the "man made" among the natural features within the park.

nd Masterplan.

positive market change. By releasing more ve neighbourhoods and grow communities.

nged after the consultation.

at little green space we have left needs ed green space.

l being. The Mandale Meadow and is largely developed (or has been). It is

he Cycleway) through the Mandale

Name	Organisation (where applicable)	Agent	Organisation	Please provide any additional comments you may have regards the draft development guidance.
Michelle Bennett				As I live on a main road not too far away from this proposed road and housing development I can tell you how much stress the amount of traffic, it's bad enough that more houses will be built on the site that St David's school used to be but adding n be a disaster. Have any of the committee actually spent time in this area to know how busy the roads are as it stands now? This is not to mention the fact that a large part of our local green space will be taken away from us, not everyone has a car to elderly shouldn't have to suffer watching these last places of beauty be ruined with more tarmac and buildings. Green space should not mean grass verges on either side of a road or trees inbetween houses. Middlesbrough has had plenty of houses ripped down without anything ever been built in its place, why can't housing develok know the roads won't be a problem? I think what you are planning is deviating and totally wrong, I urge you do change the plans
Michelle Hedger				No road through Mandale Meadow. Use the loop road option. If a road needs to be there make it a narrower road of 20mph. 30mph road planned. They can play now in the meadow. They will be hit by a car in this 'country park'. Please don't put all th natural winding dirt tracks. There is only lip service paid to these. We don't want artificial paths. It's beautiful, muddy and fille
Mike Conyard				Do not build on this land. This is much needed green space. There are no parks in this area and nowhere for people to walk, k find it disgusting that you propose to build on this beautiful piece of land. Also, who wants to live right next to the A19? Thes The land is also a buffer zone from the A19 to the residents of Heythrop Drive and beyond.

this is going to cause on the local area with g more to the other side of Acklam Road will to drive to the countryside, our young and elopments start there where we already bh. My children cannot play near the huge the footpaths in. We like to follow the illed with nature. , kids to play and people to live their lives. I ese house will be worth literally nothing..

Name	Organisation (where applicable)	Agent	Organisation	Please provide any additional comments you may have regards the draft development guidance.
Miller Homes and Avant Homes	Miller Homes and Avant Homes	Mr Neil Morton	Savills	Thank you for the opportunity to provide these representations to the masterplan. Overall, whilst the Council's preparation o very much welcomed, and our clients are committed to delivering a well-designed and high quality mixed community, we consignificant level of detail and prescriptiveness provided by the document. This has been the continued theme of represents are that this is the final consultation on the masterplan prior to its reporting to Executive and anticipated adoption. Should any prevented to be examined as part of the planning application process. In this regard, our clients are very pleased to confirm that they are committed to delivering the next phase of the Stainsby desouthern ownership at the very earliest opportunity, which once constructed, would see around half of this key strategic site consultation, our clients intend to commence pre-application discussions with the Council immediately and submit a major pl which would follow the anticipated adoption of the masterplan. This is a hugely exciting development for the town and we ar proactively with the Council and local community to rapidly advance the planning process. In this regard we very much look for Council and its partners over the coming months ahead.
Mr Craig Trainor				I wish to object in the strongest terms for this development. We have too many fast food restaurants within a two mile radius so why on earth do we need another one. And they is plenty of supermarkets and convenience store close by to this development. This will cause disruption to the homes built nearby and cause more traffic problems to this area. Imagine the slip road being McDonald's just look at what happened recently in Redcar. We dont want or do not need this development spoiling this land. I and most residents object strongly and would like my opinion to be heard and look forward to your response. KEEP ACKLAM GREEN AND SAFE.
Mr Neville stubbs				Don't use mandel roundabout as a connection point to Middlesbrough or the A19! This route is already far to busy as it curre county park. Please provide the community with alternative plans to connect Stainsby County Park to the A19
Mr.D.Brou gh				I am Extremely concerned at the through road exiting onto the small roundabout on the Acklam R/d Levick Crescent small rou considerable problem with extensive traffic in this area it would seem a rather silly idea to add a to the considerable traffic flo area personally this plan needs to be taken back to the drawing board and be seriously looking at alternatives thanking you in

n of design guidance for this strategic site is continue to have reservations about the and this position is maintained. It is noted points of difference remain, then these will

development associated with the remaining te developed. Following the closure of this planning application around mid-2021 are committed to working positively and k forward to continuing to work with the

ng tailed back due to the queue for

rently is and MUST not be used for the

roundabout. As there is already a flow problems already experienced in this i in advance.

Name	Organisation (where applicable)	Agent	Organisation	Please provide any additional comments you may have regards the draft development guidance.
Mrs Dorothy Gale				Please can the road be as far away from the houses on Heythrop Drive and Farley Drive as possible. Thank you .
Natalie Turley				Build on brown sites rather than what little green sites we have left. Our community stopped your greedy council from robbing us of Newfield meadow. We're willing to do the same for mandale. This online consultation is a load of rubbish too. A lot of our residents are elderly and simply do not have online access so they like an underhanded tactic to get this pushed through on the quiet. Shame on you
National Grid		Matt Verlander MRTPI	Avison Young	National Grid has appointed Avison Young to review and respond to local planning authority Development Plan Document cor instructed by our client to submit the following representation with regard to the current consultation on the above documen About National Grid National Grid Electricity Transmission plc (NGET) owns and maintains the electricity transmission system in England and Wales electricity distribution network operators, so it can reach homes and businesses. National Grid Gas plc (NGG) owns and operates the high-pressure gas transmission system across the UK. In the UK, gas leaves UK's four gas distribution networks where pressure is reduced for public use. National Grid Ventures (NGV) is separate from National Grid's core regulated businesses. NGV develop, operate and invest in partnerships to help accelerate the development of a clean energy future for consumers across the UK, Europe and the United Response We have reviewed the above document and can confirm that National Grid has no comments to make in response to this con- Further Advice National Grid is happy to provide advice and guidance to the Council concerning their networks. Please see attached information outlining further guidance on development close to National Grid assets.

le. ney cannot have their say. It seems to me
consultations on its behalf. We are ent.
les. The energy is then distributed to the
ves the transmission system and enters the
in energy projects, technologies, and ted States.
onsultation.

Name	Organisation (where applicable)	Agent	Organisation	Please provide any additional comments you may have regards the draft development guidance.
Nichola Davey				This housing allocation is not necessary and should stop. Any 'country park elements' should remain within the site already under construction and NOT damage the area on Mandale connecting green spaces by the addition of landscaping features, footpaths, cycle paths, play equipment or 'desire lines'. This site allocation will cause SIGNIFICANT detrimental impacts to the existing wildlife site at this location. It will destroy the c landscape and loss of visual amenity. Mandale meadow is frequently used and much loved by residents, who were NOT prope publication. This housing development is wholly unnecessary given the large supply of deliverable sites elsewhere on brownfield. This rem major open space. It is also adjacent to an existing green wedge. Development adjoining green wedges can have a significant Serious thought needs to be given to the validity of this entire scheme. Times have changed and residents are not happy. The up-to-date circumstances, evidences and policies, including the revised National Planning Policy Framework and recent five ye the light of a post Covid Middlesbrough.
Nick Luke				I would like to express my disappointment and vehement opposition to this proposal. I live in the Kader Area (Kader Farm Re and green space to bring up my family. I have been here 25 years- pay full council tax and have indeed raised a wonderful far be able to benefit from the beautiful beck, woodland and meadows in our surrounding vicinity. That hope is not dead yet. There are obvious environmental concerns that come with this dreadful proposal - apart from the excess pollution (when gov abundance of wildlife in this area, whose habitat will be destroyed. Moreover, as I type, Middlesbrough has one of the worst COVID infection rates in the country. A densely populated town NEE the Stainsby beck and woodland have been an absolute haven for walkers, runners and cyclists. In an area that is desperately lifestyle, why would you even consider spoiling this wonderful natural resource. Please discard the idea: preserve the Stainsby meadow for future generations. Think of the locality, the town, Teesside and the

# le Meadow, Newfield Meadow or the e character and openness of the agricultural operly consulted prior to the 2014 local plan emains one of the last irreplaceable areas of nt detrimental impact. he new local plan should be designed given e year housing land supply assessment, in

ov targets zero emissions) there is an

EEDS green space! During the pandemic ely in need of promoting a healthy, active

the wider green agenda.

Name	Organisation (where applicable)	Agent	Organisation	Please provide any additional comments you may have regards the draft development guidance.
Nicola Smith				We DO NOT WANT IT!!!!! WHY can't you build on areas where you have flatted hundreds of houses but not rebuilt? Keith Road or Marton Burn Road??? Acklam and hundereds of residents rely on this being walking distance. Pre covid the traffic on mandale Road, Acklam Rd and times without further traffic. You have Acklam Grange Secondary school round the corner from the meadow with 1200+ stude already a very busy junction without diverting more traffic to it. What about adults and children's mental health?? Has the pas having a open greenspace with all the wildlife and plenty of room to exercise and get much needed fresh air and been an abso residents. This project has not considered anything but money. Looking at the plans there will be very little green left and it w estate. Absolutely nothing like we have now. This is NOT ACCEPTABLE FROM ANYONE I KNOW WHO LIVES IN ACKLAM @@@
Nicolas Mitchell				I would prefer we didn't have a new road from Ladgate Lane to the Mandale. In Coulby Newham, there is a huge housing deve Council cannot say this has not already been done. But this is about more than just a road and my first concern is to protect the semi-wild common land and not turn it into a cor ways and this is my biggest concern from the proposed development.
Norma Meehan				I would really like to express how I feel about the proposals for Mandale Meadow - (I realise that the Council now refer to this unbelievable that the Council wish to destroy this beautiful area. This land was covenanted to the people of Middlesbrough and I have recently discovered that the Council have removed the councer sold the land to the Council - however, this was on the understanding that the Council were Trustees. Surely the Counc Trustee is?? I feel so strongly about this and I know there are thousands of other people who feel the same - we should not h So many people use that land to walk their pets, take children for walks and basically just enjoy nature. Surely we are all trying There are some Red listed species that live there such as the Dingy Skipper and the Argus butterflies - plus bee orchids also gr On one hand the Council want people to have plants and shrubs growing in alleys and are also promoting the planting of num- other hand wish to destroy nature that being Mandale Meadow. Please will you reconsider building houses on this land and p

??? This is the only green space we have in ad levick Cresent is bad enough at peak udents that also use these roads. This is past year taught you nothing?? I think poolute saviour to hundereds of local will be surrounding a road and housing

evelopment with one way in and out, so the

oncreted network of walkways and cycle

his area as Stainsby Country Park). I find it

e covenant. I understand that the original uncil realise what the responsibility of a t have to fight for what is ours.

ing to 'save the planet' not destroy it. grow there.

merous trees in the area and yet on the d putting a road across it.

Name	Organisation (where applicable)	Agent	Organisation	Please provide any additional comments you may have regards the draft development guidance.
Peter Davey				This site allocation will cause SIGNIFICANT detrimental impacts to the existing wildlife site at this location. It will destroy the c landscape and loss of visual amenity. Mandale meadow is frequently used and much loved by resident, who were NOT proper publication. This housing development is wholly unnecessary given the large supply of deliverable sites elsewhere on brownfield. This rem major open space. It is also adjacent to an existing green wedge. Development adjoining green wedges can have a significant Serious thought needs to be given to the validity of this entire scheme. Times have changed and residents are not happy. The up-to-date circumstances, evidences and policies, including the revised National Planning Policy Framework and recent five ye the light of a post Covid Middlesbrough.
Peter Smith				as said earlier widen the bridge and create slip roads on and of the a19 to the new estate
Poppy Bowyer				A potentially beautiful investment, providing the end results meet the same standards presented. Some examples of personal changes - The amount of houses (1000) create high finishes and more bespoke feeling - maximise on price. The school size (700). Expand on the 'Country Park' idea and push it further - invest in cohesive impactful landscaping. Expand on improving, creating and sectioning off new and existing habitats from public. Expand on sustainability ideas for buildings and shared spaces (green roofs, larger verges and green zones).
Richard Huskinson				am writing to object to you attempting to build houses on our local meadow, again. It won't be long until we have no green space left. The meadow is teaming with beautiful wildlife, and to build on there, woul
Richard Huskinson				I am writing to object to you attempting to build houses on our local meadow, again. It won't be long until we have no green space left. The meadow is teaming with beautiful wildlife, and to build on there, would
Robert Teate				The Council like all other areas seems obsessed with money. You have an opportunity to stop the building bedfore it becomes land can only be built on, with council concent and can be changed if needed. Why not rewild the rest of the site and promote eco tourism. That would be the future, not building more houses and roads. Have we not learned anything from this pandemic. People need breathing spaces for their health and mental wellbeing and w flora not brick and tarmac. We must take the carbon output from such developments into consideration in the event of climate change and councils need contributing to an already over populated area with yet more building and vehicles.

e character and openness of the agricultural erly consulted prior to the 2014 local plan
emains one of the last irreplaceable areas of at detrimental impact. He new local plan should be designed given year housing land supply assessment, in
uld just be wrong.
uld just be wrong.
es another Ingelby Barwick. The private
s. with global warming we need fauna and
ed to start leading the way. Not

Name	Organisation (where applicable)	Agent	Organisation	Please provide any additional comments you may have regards the draft development guidance.
Sam Matthew man				An ecological survery should be undertaken of the site and the greenbelt space, as I do not believe it has been done already. A species are living will be destroyed, how are they being protected or relocated? There are strict rules by the Government to n Newt habitats for example. The results should be published to the public and whatever the cost, limiting the effect on wildlife I would like to see the roads through the development all reduced to 20 mph. If it is a country park then cars should be minim management device, such as speed cameras, speed humps in the road and island break points should be included in the plans
Sarah currey				The road should not go through mandale meadow. Once there is a road its only a matter of time before houses follow. Also the and more traffic noise into an area already suffering. The country park is not necessary as it is already an area of natural beau improve on and we all know that developers don't keep their promises so no doubt will fall by the wayside to more houses. So the garden and the outside space we use daily ruined.
Sarah Henderso n				I am writing to lodge my objection to the stainsby country park, in particular to the road that is going to be built across existin Many of us in this area objecting to the building of houses on mandate meadow for exactly the same reasons we object to thi a reason, in our case to bring up our daughter surrounded by nature and green space that she can access in safety, a road alou habitat of many animals, make walks we usually take unsafe due to cars, increase traffic in the area ( to no advantage to the c Also the plans stated grossly utilise existing green land to claim as a 'new' country park. The developers are simply using curre as the marsh land and woods) and destroying parts of it for their own gain ( as we are well aware access limits the amount of public are quite simply being misled. It feels simply like you have given with one hand ( protecting mandale meadow) and take one of the few that remains in the area. On top of this the amount of traffic it would bring to mandate roundabout ( an already busy area with lots of accidents) would
Scott Elliot				In general, the Country Park seems a wonderful scheme, but can it be guaranteed to actually happen? Similar things were pro Banks developments but have fallen a long way short of expectations and promises.
Scott Pearson				We do not want this road!!!!

y. Also, as habitats where protected native o not damage Shrew and Great Crested life should be too priority.

nimised as much as possible. Also, speed ans. Maybe cycle lanes built into all roads?

o the road will bring pollution, congestion eauty that I'm not convinced a developer can . So we'll end up with a road at the end of

ting green areas.

this. We have bought houses in this area for along those routes would damage the e current residents in terms of access).

rrent green land to claim as their own ( such of houses they can build). Meaning the aken with another. That entire green land is

ould cause more problems to residents.

proposed at Coulby Newham and Whitney

Name	Organisation	Agent	Organisation	gards the draft development guidance Please provide any additional comments you may have regards the draft development guidance.
Name	(where applicable)	Agent	Organisation	Please provide any additional comments you may have regards the draft development guidance.
Simon Sharp	Sutcliffe Play			In the first instance may I add my support for the proposed new country park in Middlesbrough and wish all the stakeholders well during the consultation and beyond.
P				By way of an introduction, my name is Simon Sharp and I work as an Area Sales Manager for Sutcliffe Play Ltd (www.sutcliffeplay.co.uk), an Employee-Owned, UK Manufacturer of play equipment based in West Yorkshire. We work with the majority of local authorities in the UK designing, manufacturing and installing play equipment and have decades of experience improving the lives of young people through play.
				The development of Stainsby Country Park is an impressive undertaking and will transform the lives of many and can only be a good thing. To this end, if I can help in any way, either by providing designs (free of charge) or quotations to help visualise the Park's play provision, please don't hesitate to contact me.
				Thank you for your time and I'd be thrilled to hear from you.
Sofia Torre				I know its going to happen because you don't know the meaning of consultation. So do what the hell you want. Other areas would have been better Port Clarence, by the transporter bridge those areas could have done better. But again its giving those who have a better environment to live in and those who don't just pollution to swallow
Sonia Bowler				I consider myself a local resident to the area that will be affected by this plan but I did not receive the letter from Middlesbrough Council that I was expecting nor did many residents at my end of Chalford Oaks. It is only through the hard work of local groups and volunteers that I found out about the full extent of the consultation and how to comment on it.
				The area of Mandale Road from the Coronation pub to the A19 already gets very congested and makes it difficult to access and exit our small estate at key times of the day. The intention to build this new road through Mandale Meadow and exit onto this already busy road will only make the situation worse.
				Having read all the documents, I fail to see how building a loop road that exits back onto Jack Simon Way and will have access from the roundabout there onto the A174 will cause any more problems than exiting the road through our meadow onto our much smaller roundabout.
				In addition a loop road system will avoid the potential flood zone of Bluebell Beck and also the no-build area of the 2 underground sewer pipes.
				In conclusion, I still say no road through Mandale Meadow.
Stephanie Atkin				Is this consultation genuine when we are told that no viable alternatives exist? At best, this brochure is a waste of public money. At its worst, it is nothing short of ecocide. No road through Mandale Meadow.
Stephen				Middlesbrough council strives for a greener community yet destroys the green areas to gain more council tax funding.

Name	Organisation (where applicable)	Agent	Organisation	Please provide any additional comments you may have regards the draft development guidance.
Stephen Lee				I strongly object to the development plans for South Middlesbrough, these objections are based on the fact that we have a raf of the town. This land which was cleared to provide "student housing" the development of which is acknowledged as no longe private housing. My second objection is based on the council's assumption that there is actually the need for additional housin trend is for people to move away from urban settings, employment opportunities are declining - currently much of the output contracting and service industries and retailers are moving online and further out of town development will have an adverse e current residents Stephen Lee
Steven Brown				I as a resident of Stainsby Hall Farm have had to endure major building work for the the last few years. Even through the pandemic, continuous noise and dust. As a resident I am supposed to just put up with this, same council tax payments. We have had numerous power cuts due to poor workmanship by the developers workforce and proposed outages to connect I believe that this development will have an adverse effect on the value of my property and will not be as appealing for future The residents living on the East side of the development are less effected due to the beck and existing tree line and retention of sections are planned on that side. Could we have some sort of tree line separation ? Privacy has been given to us in the form of a wooden fence ?

raft of land towards and around the centre nger viable should be prioritised for building using in the town. Given that the current out from the chemical industry is e effect on wildlife and the quality of life for

ect the development

ire sale. on of Saffron Wood, but all the green

Name	Organisation (where applicable)	Agent	Organisation	Please provide any additional comments you may have regards the draft development guidance.
Steven Jackson				Initially I would like to say how unfair I feel MBC have made this consultation. You have excluded a whole swathe of the popy wife has had to do this on my behalf as I am not used to using the computer, but how many others will not have anyone to as lengthy that they are off putting – you need a qualification in planning to fully understand (I have therefore refrained from co section and decided to express my concerns on this page). Furthermore, the information circulated by MBC to residents and understand and certainly gave no indication that a proposed road is to run through Mandale meadow, so how are people me are unable to clearly understand the plan? A Country Park sound lovely and inviting but how many people will realise that pa beautiful, established piece of the natural world which is already enjoyed by wildlife and humans alike? Any suggestions the this meadow into a 'Country Park' are not going to enhance the meadow, but totally destroy the tranquility and beauty of th believe, especially due to lockdown, that you have allowed sufficient time and methods to complete a comprehensive consul I also think that we are building far too many houses on green spaces and that, if you are a forward thinking council who truly should be looking at utilising the many brownfield sites, and challenging builders (and government) when they want to devel heartbroken by the amount of green spaces Middlesbrough has lost recently and it looks like the only green spaces that will I Hall, Albert Park and Stewarts Park. TOTALLY HEARTBREAKING and I cannot reconcile this with the Council's green strategy a you should be looking at re-greening areas. Again, as a progressive council, this is something I, as a resident of I looking at, instead of building more houses. There is another question to be answered here too - are the houses really need grown substantially yet the housebuilding in Middlesbrough has grown exponentially, so much so that builders are having to encourage buyers. In future, can exercises to ensure all new hou
				including marsh and bee orchids, sparrow hawk, common blue butterfly, elephant hawkmoth, woodpecker, emperor dragonf voles, newts, frogs, toads and no doubt many more - this ecosystem should be cherished and nurtured rather than allowing a meadow is also host to pollen rich grasses and native wildflowers suited to the clay soil and are exactly what bees and other p already been an impact on the deer's at the meadow due to the installation of the traffic lights at Mandale roundabout - a ba mother, again, heart-breaking and totally unnecessary, and shows just how little concern contractors have for the natural wo they are there to do a job but the fact remains that there is a huge negative impact on the natural world when construction w this ecocide? I despair at some of the language used in the document to describe the plan: 'To create a diverse ecosystem' – establish and there is no need to create one as one already exists which the council are planning on destroying. This stateme
				How does this align with the council's One Plant Living and green strategies? Why promote these when you are prepared to command there is no need to create one as one already exists which the council are planning on destroying. This statement how does this align with the council's One Plant Living and green strategies? Why promote these when you are prepared to command there are an abundance of diverse wildlife, flora and fauna? Surely your One Plant Living and green strategy can incommeadow and woodland by reinstating the Deed of Covenant which bequeathed this land to the people of the town in perpetu. How were the council able to remove it, especially without informing the people of the town that it was going to happen? The 'relief road' will just become another road and traffic will be as heavy here as it is on every other road in Middlesbrough - if it has HGVs, cars, vans, motorbikes charging through the centre of it?! You can dress it up any way you want, the reality is t result in an increase in pollutants, adding to the poor health of Middlesbrough's residents living within the vicinity of the A19, a healthy eco-system to be developed when there will be so much traffic and pollution? The plan just isn't realistic and I resp

pulation who are not computer literate (my assist them?!), and the documents are so completing the consultation section by posted in the community were difficult to eant to make an informed decision if they art of the process is in fact, destroying a e council and planners have made to turn his naturally beautiful meadow. I do not Itation, which is extremely disappointing. ly believes in One Planet Living then we lop on our green spaces. I am totally be left in Middlesbrough will be Ormesby and One Planet Living ethos! As a council, ies, in my opinion, especially given the lack nsely populated and rather than building Middlesbrough, would expect you to be led? Middlesbrough's population has not offer incentives / reduce house prices, to specially with changing working methods ill be less domestic traffic on the road if nted during the Covid pandemic, where

ss', the reason for us buying in Linthorpe, n what had previously been someone's an to encourage wildlife into the garden es in recent years: signs of the decline in the e meadow is so much more important than en achieved, other than the destruction of a

there will be heavy machinery during the ber of red and orange endangered species ofly, foxes, hedgehogs, Roe deer, water a road to destroy it amazing diversity. The pollinating insects need. There has aby deer recently got separated from its orld around them (I am not blaming them, work is undertaken). How can MBC justify – a diverse ecosystem takes decades to ent is unbelievable!

destroy this beautiful meadow, with orporate and protect this precious piece of tuity? In fact, what happened to this?

 n – so just how realistic is the 'country park' that this will become a main road and will 9/A66. And how do we expect wildlife and spectfully request that MBC finds another

Name	Organisation (where applicable)	Agent	Organisation	Please provide any additional comments you may have regards the draft development guidance.
				route for this road and protects this remaining meadow for the future of the residents of Middlesbrough and our precious, ar If the 'country park' does go ahead again there are logistical questions to be answered, such as who is going to be responsible park, what standard is the park going to be maintained to, what guarantees will residents be given that further house building there will be a cost to the council to main the 'country park', which will no doubt fall by the wayside as council budgets contit this will not be a priority. No doubt eventually houses will replace any green space, sadly. It therefore makes sense to leave i currently manage the meadow so brilliantly to continue to do just that? People aready complaining about the levels of noise that they have been disturbed by and this is just the installation of traffic lij imagine what it's going to be like when there is heavy traffic running to the side of the rear of the property? How would you of your property? Local residents do NOT want this road – please please listen to what the people who already live this area live with the consequences! However, my concerns come from any planned development on this beautiful, diverse and very stop this relief road, preserve our green spaces for us and generations to come.
Steven larkman				The proposed spine road will lead to the destruction of treescapes that I've loved since I was a12 year old and enjoy weekly to happen.Don't do it!
Stewart Jones				Can we please have a rewind and conduct the correct way of approaching planning proposals. The local ward which Mandale is located was not part of the community involvement process in 2013 None of the consultees were told about the protected land status and the registered local wild life site

and ever declining, eco system. ble and pay for the upkeep this new country ling will not go ahead at a later date? Surely ntinue to be cut by central government and ve it as it is and allow the community who

f traffic lights at Monday roundabout. c lights at Mandela roundabout can you ou feel if this was being planned for the rear ea want – they are the ones who will have to ry much needed green space. Please MBC,

y to this day I would have to see this

Name	Organisation (where applicable)	Agent	Organisation	Please provide any additional comments you may have regards the draft development guidance.
Stewart Jones				To facilitate the development of the SWWE, the Council owned public open space required for the road corridor will need to be Local government Act 1972. As such this will firstly require advertisement under S122 (2A) of the Local Government Act 1972 areceived prior to any appropriation being implemented by the Council. As the Council will not be looking to dispose of any land process under S123 of the Local Government Act 1972 will not be required.
				Can you confirm if this is correct To enable the Council to demonstrate that the decision has been made properly and in accordance with Wednesbury reasonal must be the subject of a comprehensive report and decision record or minute. The minutes should show that the land is not co purposes and that the Council intends to formally appropriate the land under s.122 LGA 1972 or that the land is currently held Council intends to appropriate the land for alternative planning purposes. If s.122 LGA 1972 is being utilised the minutes must longer required for the purpose for which it is currently appropriated.
				Advertisements in accordance with s.122(2A) or s.232(4) in respect of open space must give clear information and refer to the minutes must then record that any objections received have been duly considered.
				Appropriations of land are an executive function under the Local Government Act 2000 and so any decision to appropriate lan
				I know there has been no SA completed for this area and as it contains a local wildlife site and is a habitat of the nationally pro interest and nature conservation.
				Will the council publish a comprehensive report for public scrutiny before the process of appropriation is started

o be appropriated under S122 (1) of the 72 and then consideration of objections and, the Public Open Space Disposal

nableness, the proposal to appropriate t currently appropriated for planning eld for planning purposes and that the ust record the resolution that the land is no

he intended appropriation, the Council's

and would need to taken by the Cabinet.

protected water vole plus it being a site of

Name	Organisation (where applicable)	Agent	Organisation	Please provide any additional comments you may have regards the draft development guidance.
Sunny ALi	Highways England			The summary and conclusions offer the key findings of the review (as set out below),  • The Local Plan clearly sets out the development ambition for the site and the transport measures needed to support the derived to consider the SRN.  • The scale of housing being sought, with a view to the 1,670 dwelling allocation in the Local Plan, should be confirmed and as • The sustainable transport provisions and the supporting land uses provide the opportunity to enhance sustainable moveme • The physical relationship between the site and the SRN will need exploration to ensure the principle of any element of the c • In relation to the Stainton Way Western Extension (SWWE), further work and evidence needs to be developed to quantify in provide an uninformed view in relation to the various options, a fully informed view would need to be established through ap stage, we do not consider that Highways England is in the position to suggest a preferred option from a SRN perspective. • In relation to any other transport interventions that may be required, appropriate transport modelling will need to give full SRN. • In regard timescales of the various elements of the development and (i) considering the impacts of the various stages and (i form day one, further information in relation to the intended delivery programme would be welcome. SEE ATTACHED FILE

development, particularly with a view to the

l assessed appropriately. nent.

e development.

v impacts. While Highways England can appropriate transport modelling. At this

Ill consideration to the wider impacts at the

d (ii) establishing sustainable movements

Name	Organisation (where applicable)	Agent	Organisation	Please provide any additional comments you may have regards the draft development guidance.
The Countrysi de Charity North Yorkshire CPRENY	applicable) CPRENY			Comment The North Yorkshire county branch of CPRE The Countryside Charity ('CPRENY') welcomes the opportunity to provide Middlesl comments in response to the public consultation on the Stainsby Country Park and Masterplan. The document has been public site is located currently outside of CPRENY jurisdiction, a number of public requests have resulted in the county branch getting representation. It is understood that this consultation is the latest in a series of consultations on this site. Furthermore, this is not a planning a the Council on behalf of several landowners including themselves, with the intention of retaining 'control' of the development proposed greenspace and country park. Planning Context The National Planning Policy Framework ('NPPF') was updated on 19 February 2019 and sets out the government's planning p expected to be applied. The NPPF is, therefore, a material consideration which should be taken into account when plan-making
				The planning system should contribute to achieving sustainable development. The NPPF aims to deliver sustainable development policies. For plan-making this means that plans should positively seek opportunities to meet the development needs of their a to rapid change. Succinct and up to date plans should encourage a positive vision for the future of each area including housing and environmental priorities. Plan-making is also about providing a 'platform for local people to shape their surroundings' (participate the terms) of the Town and Country Planning (Local Planning) (England) Regulations 2012 places a legal requirement on L Plans at least every five years. Paragraph 33 of the NPPF sets out that 'reviews should be completed no later than five years for should take into account changing circumstances affecting the area, or any relevant changes in national policy.' It is understood that the Council are in the process of preparing a new Local Plan which will replace a number of existing adop Plan was due to be submitted to the Secretary of State for examination in the summer of 2019, however, following the decisic planning authority were directed to re-start the process of preparing a new Local Plan. The preferred options for which were of January 2012, however, there appears to be some slippage. As a result of the fact that the Council are at an early stage in plan attributed to the new Local Plan in the planning process in accordance with guidance set out in the NPPF. Currently, therefore for Middlesbrough Council consists of a number of adopted documents, including:
				<ul> <li>Housing Local Plan (adopted 2014);</li> <li>Core Strategy Development Plan Document (DPD) (adopted 2008);</li> <li>Regeneration DPD (adopted 2009);</li> <li>Tees Valley Minerals and Waste Core Strategy DPD (adopted 2011);</li> <li>Tees Valley Minerals and Waste Policies and Sites DPD (adopted 2011);</li> <li>Middlesbrough Local Plan 1999 (saved policies)</li> <li>Proposals Map.</li> </ul>
				The 130Ha site at Stainsby Hall Farm and Stainsby Hill Farm subject to this masterplan consultation was allocated for a mixed of employment land, local retail centre and a primary school, within the 2014 Housing Local Plan (Policy H21 - Brookfield) and is a adopted policy sets a number of criteria which must be achieved in order for any proposed developments on the site to be con- other matters): the provision of a link road through the development; provision of affordable housing and off-site contribution pedestrian and cycle links through the development linking with existing residential areas adjacent to the site;, a country park, appropriate green corridors adjacent to existing Saffwood Beck and Blue Bell Beck; and, enhancement of the existing Local Wi
				It is further acknowledged that the site was retained in the publication version of the Local Plan which was due to be submitte given the Council are promoting this consultation, it is fully expected that the site allocation will be carried forward to a forthe Local Plan due to be published for consultation in the future.

esbrough Council ('MC' / 'The Council') with blished on behalf of the Council. Whilst the ing involved and providing this

g application, but a masterplan produced by ent and ongoing management of the

policies for England and how these are king and determining applications.

ment through the implementation of its r area and be sufficiently flexible to adapt ing and economic needs alongside social para. 15, NPPF).

Local Planning Authorities to review Local from the adoption date of a plan and

opted planning policy documents. The Local sion of the full Council in July 2019, the e due to be published for consultation in an preparation, no weight can be ore, the relevant Development Plan in force

d development of 1670 dwellings, is shown on the relevant policies map. The considered appropriate including (amongst ions; a mix of dwelling types and sizes; irk; landscape screening of the A19; Wildlife Site to the north of the site.

tted to Government in 2019. As such, and hcoming version of the preferred option

Name	Organisation (where applicable)	Agent	Organisation	Please provide any additional comments you may have regards the draft development guidance.
				Considering recent events (the Covid-19 pandemic) and the changing emphasis of national government in respect of Climate of the principle of continuing the allocation of such a large green field location. Further, it is noted that despite it having been all withdrawn Publication Local Plan (October 2018) which was consulted on between 9 November and 21 December 2018 (havin options stage), many members of the public and local community interest groups are voicing their concerns about development few remaining areas of 'major open space' as shown on the local development framework core strategy key diagram. However, on the 2014 Housing Local Plan Allocations Plan and it is acknowledged that some of this area has been built out.
				The Council are continuing in their work towards a new Local Plan and published in January 2021 their most up to date Local I their behalf by Opinion Research Services ('ORS'), stating a 7,200 dwellings (400 per annum) local housing need. However, the the impact on housing need resulting from the Covid-19 pandemic or indeed changing live/work lifestyles as a result of the pa figure allocated in the Housing Local Plan ('HLP').
				Furthermore, the Council's most recent 'five year housing land supply assessment 2020-2025' published April 2020, highlights land supply across the district. Helpfully, this assessment sets out that a number of allocated sites for residential development planning permission on 1 April 2020. The NPPF requires that these sites should only be assessed as deliverable where there is delivered within five years. Whilst the Council own some of the land within the area subject to this response, other parts of the landowners and the Council are still come way off receiving formal planning applications. As such, there is no clear evidence t years, therefore, it was correctly excluded by the Council's policy officers in their assessment of whether the sites will be delive council has thus projected a deliverable supply from other allocated sites as being 590 dwellings. When that figure is consider sources of housing supply, the Council projects a total supply of 2,686 dwellings over the next five-year period. This exceeds t 1,344 dwellings by 1,342 dwellings. Whilst the assessment acknowledges that there has been a slower than usual rate of const does not take account of any revisions to projected housing numbers which may occur as a result of the pandemic, which may
				Given the likely impact the pandemic has had, CPRENY are of the opinion that whilst the Council are at such an early stage of commission an addendum to the ORS report to fully address this matter, to ensure that the correct level of housing is planned proposed green-space is required. Simply because an allocation was made in 2014, is not sufficient justification to continue w otherwise. As set out above, the NPPF expects Local Plans to be reviewed regularly and be updated to reflect up to date evide change. It would be perfectly reasonable for the Council to effectively 'de-allocate' the site in the emerging Local Plan should evidence to justify this route.
				It is understood that the HLP was assessed via independent examination and the Plan found sound at that time, however, sine Government (and MC) have declared a Climate Emergency and we are living through a global pandemic which is having a cata As such, CPRENY would urge the Council to take a more considered approach to developing on such a substantial site and liste oppose this allocation as they value the open agricultural views afforded to them from Mandale Meadows and from Bluebell
				The pandemic has enabled residents to enjoy the countryside for its own sake and brought into sharp appreciation how value green space is in terms of impacts on both physical and mental health. The entire housing allocation is adjacent to land allocated of the 1999 Middlesbrough Local Plan. Policy E3, was also saved, and deals specifically with development adjoining green v policies sets out that the Cleveland Structure Plan identified green wedges at the Stainsby Beck Valley including the Bluebell B that 'development adjoining Green Wedges can have a significant impact upon the perceived character of the Green Wedge.'
				Whilst it is recognised that the Masterplan seeks to retain existing green corridors and create an essence of 'country park livin development as set out in the masterplan would totally alter the character of the green wedges at this location, removing the views entirely. Furthermore, CPRENY consider that the proposal is wholly unnecessary given the large supply of deliverable sit including existing brownfield sites, which the district has in abundance (according to their Brownfield Register). We, therefore regeneration schemes at Middlehaven, Grove Hill and Newport. Favouring a brownfield first approach is entirely in line with r areas to be redeveloped with a green, low-carbon emphasis – bringing the benefits of biodiversity into the urban environmen

e Change, CPRENY fundamentally object to allocated in the 2014 Local Plan and ving already been through the preferred nent at this proposed location, one of the ver, this entire area is shown as 'allocated'

I Housing Needs Assessment, prepared on here is no mention within this document of pandemic, which broadly supports the

Ats that the Council has a 9.99 year housing ent in the adopted HLP, did not have is clear evidence that housing will be the wider site are in the control of different e that this site will be delivered within five liverable in the next five-year period. The lered in the round with other available is the minimum housing requirement of nstruction because of COVId-19, it also hay still be unknown.

of plan-making, now is the time to ed for which may prove that not all with it, providing the evidence suggests dence and be able to respond to rapid d the Council have the appropriate

ince 2014 the NPPF has been revised, the stastrophic impact on lives and livelihoods. It is local residents who fervently II and Saffwood Becks.

ued and beneficial open views, fresh air and cated as 'Green Wedge' under saved policy n wedges. The supporting text to both I Beck Valley extension and goes on to state e.'

ving,' CPRENY believe that the proposed he openness and long-range agricultural sites elsewhere in the Council's area ore, urge the Council to support n national policy and would enable these ent and appealing aesthetics through

Name	Organisation (where applicable)	Agent	Organisation	Please provide any additional comments you may have regards the draft development guidance.
				careful design. At CPRE, both nationally and locally, we recognise the urgent need for more affordable homes and argue that t brownfield land before even considering development on the greenfield sites. A CPRE poll of adults across the country shows protecting and enhancing our green spaces should be a higher priority after lockdown. This shows just how much communitie green are lost.
				The Council declared a climate emergency in 2019 and according to a statement by the Mayor on the MC website, the Council neutral by 2029 as an organisation,' and goes on to state that the 'goal is for the whole town to be carbon neutral ten years la target.' The Council is currently preparing a Green Strategy which will set out how they intend to achieve this. CPRENY would housing allocation on one of the only remaining large green field sites in the district will not help achieve this due to the sheer proposals. CPRE believe that we should be encouraging agricultural practises to tackle climate change to enable nature recover country and provide clean air.
				The Masterplan subject to this consultation sets out that the site is 140Ha, which is an increase of 10Ha over and above that a masterplan sets out the positioning of the new primary road through the site connecting new development at the south of the north. It goes on to say a further connection will be created through an enhanced roundabout entrance at Mandale Road has significant concerns that this will cause significant detrimental impacts to the existing local wildlife site at this location. Will criterion of Policy H21 of the HLP, the level of construction work which will occur because of the development of the wider site mean habitats will be disturbed and are unlikely to recover. CPRENY has recently seen evidence of newts on site and urge the protected species.
				It is further understood that the HLP was partly based upon the March 2014 Infrastructure Delivery Plan, which assumed the or Brookfield, Hemlington Grange, Coulby Newham, Stainton, Nunthorpe Grande and Low Gill. The MC five-year housing land su is planned at Coulby Newham or Nunthorpe Grange in the next five years in the same way as at Stainsby. As such, the new roa
				The Council should carefully consider how they wish to develop Middlesbrough in line with their climate declaration and ambie evidence allows the Council to deliver new policies and not be bound by those made in the past. Therefore, CPRENY urge the relation to exiting housing land supply, the current static population in Middlesbrough and the fact that the ONS population fi 10 years of circa 1000 people from the district, alongside the effects of the pandemic, is considered when plan-making. Of the population figures, they also predict a reduction in the number of children and working age adults and increases in older popu pandemic has had a significant effect on the economy with more people working from home and unlikely to return to pre-CON significant impact on traffic flows, particularly at peak times. The Council should therefore consider all these elements when c plan which should in turn impact the Local Plan. It is therefore the opinion of CPRENY that the Stainton Way Western Extension infrastructure and Highways England would not be concerned about capacity of existing roads.
				Given the Government's recent commitments to tackling climate change and the Council's own recent commitments to the 'C Living' and evidence which has come to light since 2014, the Council has the evidence to justify a change in direction so should not halt the development in these areas.
				Paying specific attention to the design principles set out in the Masterplan document, CPRENY, welcomes the Council's attenti provision of pedestrian and cycle routes across the whole site. The document proposed that 53% of the total site be retained a inclusion of a specific landscape strategy as central to the masterplan is considered good planning. The provision of a country green fingers across the site, the creation of SuDs, recreational and circular routes, public art within the development, trim tra- pitches and play areas, new woodland habitat, a green commercial and community hub, food growing areas including public of wildlife-watching are all assets to be welcomed and encouraged. The summary of landscape strategy plan (pg 48) shows propo and 'areas', however, CPRENY are aware that this is not a planning application and has not been put forward by developers as much of this could be considered aspirational and unviable. It is hoped that MC would seek to ensure that these concepts are site which is not entirely within Council control through the use of legal agreements etc.

It the way to do this is to make best use of is that two-thirds of adults think that ties would suffer if these local patches of

cil has 'ambitious targets to be carbon later, well ahead of the government's 2050 d argue that the provision of such a large eer scale and landtake involved in the overy, provide food needed to sustain the

t allocated in the HLP. Further, the the site through to the existing farm area to d – passing over Blue Bell Beck. CPRENY Whilst compensatory measures are a site and the timescales involved will likely ne Council to consider the implications for

e delivery of housing allocations in supply document sets out that no housing oad is not required to deliver development.

abition to 'protect green spaces'. Up to date e Council to ensure that evidence in figures indicate a reduction over the next he downwards projection from the ONS on pulations. This alongside the fact that the OVID levels of commuting, will have a n creating a revised infrastructure delivery sion would not be critical to the towns

'Climate Emergency' and 'One Planet uld not fear legal challenge as a reason to

ntion to the inclusion of biodiversity and d as green space which is encouraged. The ry park and facilities, green connectivity and trails and dog walking areas, formal sport c orchards and quiet areas for solitude and oposed locations for all potential facilities as a specific proposal so are concerned that re delivered in actuality across the whole

Name	Organisation (where applicable)	Agent	Organisation	Please provide any additional comments you may have regards the draft development guidance.
				CPRENY would support the Council in transferring the concept of this proposal to any of the brownfield sites within Middlesbr green regeneration of urban derelict sites. In essence, if these principles were adopted as standard by MC across all developm be supporting of them. It is hoped that the emerging Local Plan will reflect this concept in its design policies. In the case of Sta appropriate or necessary for development in our opinion despite the landscape first concept.
				It is considered that the parking sections within section 6 and 7 of the 'Urban Strategy' chapters should include reference to t points. Not all houses will have garages with suitable charge points, therefore, given the Government's commitment to electr should be given to how owners should charge vehicles, especially in those areas where frontage parking is being discouraged are being proposed at a detailed level.
				The Masterplan concentrates on landscape, open space and infrastructure provision for the site and thus presumably leaves to developer bar giving an indication of the types of housing the Council would consider appropriate in broad locations, i.e. high each neighbourhood zone. CPRENY were disappointed that an indication of what the Council would expect to see delivered, at the Masterplan in terms of providing net-zero / low-carbon dwellings, for example, through the use of sustainable building matistrict-wide renewable energy infrastructure. Whilst this is perhaps a detail which could be left to a planning application, give prepared on green elements, it is thought that this would support the Council's ambition of reaching net zero by 2039.
				Conclusion CPRENY welcomes the opportunity to provide MC with a written representation on the Stainsby Country Park and Masterplar
				CPRENY are of the opinion that given the Council's 9.99 year supply of available housing land supply alongside specific change national and local levels, the allocated site in HLP Policy 21 is no longer required and the Council would be justified in de-alloc Plan.
				Given the Council are in the process of preparing a new Local Plan and are reviewing the evidence base, CPRENY urge the Cou out above and consider the impacts of the global pandemic and future population forecasts from the ONS on their estimated their Preferred Options Local Plan. Alongside this, the Councils commitment to the Climate Emergency should be central to an entirely in conformity with paragraph 33 of the NPPF which instructs Local Plan reviews to 'take into account changing circum relevant changes in national policy'.
				Further, it is considered that these change in circumstances render the proposed Stainton Way Western Extension road unne
				CPRENY would, however, support the Council's landscape-first approach to the design of the development and would support brownfield-first objective ensuring that all derelict sites are transformed by green-regeneration schemes.
				CPRENY support the numerous residents who have contacted us expressing concerns about the proposals at this location in t the character and openness of the agricultural landscape and loss of visual amenity at this location, especially considering the of the recent pandemic and endorse their objections.
				CPRENY reserve the right to comment further should additional information be consulted upon in support of the development
Tim Allen				I'm not against it overall. Would also be interested on timescales for the start and eventual final completion
Tony slater	MJBON/A			To Summarise, whilst accepting the new estate is on private land and therefore unlikely to be affected by the concerns of objection indeed be changed. The road changes at the Mandale area should therefore be given serious consideration regarding the

sbrough as a general concept to ensure the pments within the district, CPRENY would Stainsby, the site location is simply not

the provision of electric vehicle charge ctric vehicles it is considered that thought and landscape and boundary treatments

s the details of housing to any future gher density towards the central areas of , as a minimum, has not been included in materials, or the provision of individual or iven the amount of detail the Council has

an consultation.

ges to policies and circumstances at both ocating this site from the emerging Local

iouncil to take on board the arguments set ed housing need prior to the publication of any planning decisions. This approach is umstances affecting the area, or any

necessary.

ort them in transferring this principle to a

terms of imposing a detrimental impact on ne frequency of use of these areas in light

ent in this location.

pjectors.The land controlled by the council e likely increase of pollution.

Name	Organisation (where applicable)	Agent	Organisation	Please provide any additional comments you may have regards the draft development guidance.
Town Clerk	Thornaby Town Council			. It is TTC's considered opinion that the Masterplan should therefore be reviewed. It is dated, shortsighted and exposes any al protect the natural environment for current and future generations as wholly disingenuous.
Trevor King				This land was left to the people of Middlesbrough. A deed of covenant, left in perpetuity. This meadow should be left as a natural green space for the residents of the town forever! NO ROAD THROUGH MANDALE MEADOW/WOODS
Val Young				No road through the meadow. Green spaces are needed now more than ever. The meadow is needed for the residents of Mid being. The habitats of the animals birds & insects need to be preserved. The road would put the remaining meadow at greate tippers & the travelling community.
Vanessa collett				The stainton way extension plan is about to decimate an area of green space that it used by the community. It's a habitat of f looking after the environment and climate to do this is reprehensible. Children use the land to play, in an era where they are a being. Adults use the area to run, walk and cycle, it's an area we've come to use The local plan should consider brown field sites of which there are many, everywhere you look there more and more housing green belt. Many of these developments are beyond the means of a substantial number of the towns residents. Perhaps the c under construction to be completed and properties sold before they start elsewhere. 2000 properties and your looking at anything up to 8000 car journeys acklam is slowly turning in to one big car park. I don't believe this development is warranted, nor will it happen as described and mandate meadow should remain as it is as town wanted. An area where people can come together to engage in leisure activities have better mental and physical health
Zoe Tootell				I have great concerns about the road that is being proposed. It will change where I live to a safe quiet area to a noisy unsafe e It will Also seriously affect my house price.

altruistic claims by MBC to preserve and

Middlesbrough's mental health & well ater risk of abuse by off road bikers, fly

of flora and fauna, and in today's world of re encourage to get out more for their well-

ng developments all encroaching on to ne council should wait for the ones currently

as was the benefactor who gifted it to the lth.

e environment for my children and pets.

Name	Organisation (where applicable)	Agent	Organisation	Please provide any additional comments you may have regards the draft development guidance.
	Story Homes	Chris Smith	Lichfields	Introduction 1.1 This response has been prepared by Lichfields on behalf of our client Story Homes and it responds to the latest draft Stainsby Landscape Masterplan Design Code (20th January 2021) ("Masterplan") which has been prepared by Gradon Architecture. 2.0 Context 2.1 As the Council will be aware, Story Homes have an interest in the site along with Miller Homes and Avant Homes. Story Homes and the wider Developer Group responded to an earlier draft Masterplan and has subsequently remained in discussions with the Council. Story Homes and the wider Developer Group also attended a
				video call with the Council on Monday 9 November 2020 where the updated draft Masterplan was presented. Story Homes and the wider Developer Group have since been afforded an opportunity to review and provide further comments on the Masterplan.
				2.2 Story Homes (and the wider Developer Group) are committed to delivering a high quality new community at Stainsby and welcomes the Masterplan to guide development and in particular its design. However, as set out previously, it is considered that the Masterplan goes beyond the role of a design code and is unnecessarily prescriptive. Given the engagement on various occasions as described above to help develop the Masterplan, there is a feeling that the Council are not actively engaging with the feedback which is being provided.
				The extent of the changes since the last draft is disappointing as they are minimal and the comments and suggestions submitted during the previous consultation appear to be have been ignored. Story Homes (and the wider Developer Group) remain committed to working with the Council and the comments to the latest draft are set out in the sections below.
				2.4 The feedback mainly relates to the latter part of the Masterplan which sets out design principles for housing densities and typologies; road hierarchy; parking strategy; character areas; landscape strategy, including country park; and indicative sections and vignettes. The document is a Landscape Masterplan Design Code and many of these elements go beyond this remit.
				2.5 It is considered that the level of the detail and requirements generally exceeds the purpose of the document. We have not sought to respond to each page although the sections below highlight key concerns.
				Summary 4.1 In the sections above, the key concerns with the Masterplan have been highlighted but there is a general view amongst the Story Homes (and the wider Developer Group) that the document does not need to include any of the information beyond page 48.
				<ul><li>4.2 Page 48 presents a plan with clear design principles akin to this stage of the development proposals. As the document is a Landscape Masterplan, this would be a logical stopping point.</li><li>4.3 The detail on the remaining pages is generally unnecessarily prescriptive without justification. Furthermore, it tends to be either indicative or caveated by the fact</li></ul>
				that the design will be finalised in consultation with the relevant department within the Council – which renders the detail unnecessary. 4.4 Story Homes (and the wider Developer Group) trusts that the comments will be taken into account. It is evident that the Masterplan requires further attention and Story Homes remains committed to working with the Council on further iterations.

Name	Organisation (where applicable)	Agent	Organisation	Please provide any additional comments you may have regards the draft development guidance.
	ML Retail Ltd	Matthew	Savills UK	Introduction
		Sobic	LTD	We write in relation to the Stainsby Masterplan Consultation on behalf of our client ML Retail Development Limited.
				ML Retail Development Limited is the owner of a site located on Low Lane adjacent to the current Stainsby Masterplan area ( application for retail development that is being considered by the Local Planning Authority under Reference 20/0510/OUT. Th 1170 – 'Site Location Plan'.
				As part of pre-application discussions and recent discussions on the application, the Local Planning Authority has encouraged on emerging policy documents.
				The representation is submitted to confirm that it would be appropriate to include the site within the wider Stainsby Masterp facilities that would serve both Stainsby and the wider residential areas that form part of Acklam, being the overall residentia Middlesborough that will be formed when the Stainsby allocation is developed. That area will be the area that retail facilities
				Background
				The site measures circa 1.76ha and is bound by the A1044. The extent of the application site is illustrated on enclosed Plan Re
				The site at present comprises vacant overgrown land, entirely enclosed by the local highway network. The site is located within the western area of Middlesbrough. To the north of the site lies the existing residential areas of Ack
				The site is located to the east of a planned new residential neighbourhood allocation known in the Middlesbrough Housing Lo Housing Development Plan Document ('HLP') (adopted November 2014) as 'the Brookfield allocation' and is the area broadly allocation seeks to deliver over 1,670 dwellings.
				The planned residential development will be accessed from both the B1380 and A1130 creating a single carriageway link road Stainton Way Westward Extension ('SWWE'). The southern end of this distributor road connects to the application site. It follows that the site is already well connected to existing residential areas but with the completion of the SWWE, the site w part of the development at the emerging Stainsby allocation. The Masterplan The Vision included at Section 1.3 of the Masterplan confirms that:
				'The vision for the allocated housing site at Stainsby is a sustainable, mixed and balanced community set within an outstandin the creation of a new country park, providing over 1500 new homes. This iteration of the masterplan seeks to flesh these out around these themes.'
				It is important to note that the Masterplan area for Stainsby does not include all of the land either within the Brookfield allocation. Masterplan covers the section outlined in red in Figure 1 below, and not the residential development that has been delivered Brookfield allocation, which has provided 343 homes under Permission Reference M/FP/0572/11/P. A 'Central Hub' is proposed within the Masterplan. Page 55 provides details and confirms that:
				'As proposed in Section 4.13 Country Park, a 'Central Hub' will be a highly desirable attribute to support the achievement of C The site as designated sits at the centre of the proposed masterplan, providing the most accessible location for this bridge and the Urban.
				This community focused area will seek to meet the requirements for the Country Park and any other commercial and education needs will be subject to further development with Middlesbrough Council following detailed design assessments.
				An aspirational centre is therefore a high requirement focusing on naturalistic materials in the context of a country park, defin

('the site'). The site is subject to a current The site boundary is shown on Plan Ref. 16-
d the applicant to submit representations
rplan as an opportunity to provide retail ial community in this part of s at the site would serve.
Ref. 16-1170 – 'Site Location Plan'.
klam and Trimdon.
Local Plan Housing Core Strategy and y subject to the Masterplan allocation. The
ad through the development, known as the
will also be well connected to the northern
ing and engaging landscape, that includes It and provide greater detail and clarity
ecation as defined by the HLP. The ed at the south east section of the defined
Country Park Status. Ind gateway between the Landscape and
tional needs for the site. These expanded
fining spaces that focus on the surrounding

Name	Organisation (where	Agent	Organisation	Please provide any additional comments you may have regards the draft development guidance.
	applicable)			park and enhancing the setting. The adjacent precedents give a taste of high quality design and interfaces between indoor and
				Representations Overall our client supports the principle of the Masterplan as a document to support with the delivery of significant residentia
				However, and given the significance of the development and the levels of new homes that it seeks to deliver, it is considered to the wider community that will be created by the development. That point is very much established by the absence of the exist delivered at the allocation – a substantial 343 homes.
				Further, the Masterplan does not sufficiently acknowledge how the Stainsby development forms part of the wider established part of Middlesborough and primarily the existing residential areas of Acklam, which fall within the Trimdon, Kader and Acklan It follows that it is considered the Masterplan needs to look beyond the current redline to establish the overall community that development that will be delivered at Stainsby.
				Part of this includes the role that the site will play in providing retail facilities that will serve both the existing and established areas and those further areas planned.
				As the Council is aware, there is significant market demand from occupiers who want to operate from the site in order to mee serve the Stainsby and Acklam residential community in this western area of Middlesborough. Such provision will form a natu community at Stainsby and Acklam and is located in an area to ensure both commercial success and residents' needs can be n
				The Trimdon, Acklam and Kader Wards that the proposed retail facilities at the site will serve are set out in the Council's Ward residential population of 15,382 people, which amounts to approximately 11% of the total population of Middlesborough (for 2015). That residential population will only expand substantially with the delivery of approximately 1,670 dwellings as part of
				The Council will be aware that there is no convenience retail provision of note in this area resulting in unsustainable shopping absence of provision. The site's development will address that significant deficiency in provision and ensure that sustainable spart of Middlesborough
				We understand that the reason that Stainsby has been selected for significant development, is that it will form a sustainable u pattern of development to the east of it. It follows that the 4
				designation of the site for the provision of retail facilities that will serve the residential population in the three Wards identifie approximately 11% of the total population of Middlesborough, but do not have any material convenience goods retail provision important requirement of the Masterplan in ensuring that both the development at Stainsby is sustainable, but also the reside in this part of Middlesborough is also a sustainable location. We note that a Local Centre is proposed as part of the Stainsby Masterplan. Our client's proposal is not that the development the expense of the Local Centre in the Masterplan, for the reasons that similar facilities in the existing residential areas in the
				Oval, the parade of retail facilities on Trimdon Avenue, the retail facilities on Acklam Road. It is very much the case that the pr of a provision that will serve the residential community in the three Wards mentioned above and can therefore be compleme section of Middlesborough where there is a significant deficiency in provision of the type of development that is proposed at t
				Conclusion
				It follows that to ensure the development at land on Stainsby connects well with the existing and established residential common is therefore sustainable, the redline of the Masterplan should be expanded to include both the existing residential developme allocation, and our client's site to ensure that a truly sustainable development is delivered, acknowledging the residential com this western section of Middlesborough and the provision that the development of retail facilities at the site will support in ter-

and outdoor spaces.'

tial development within Middlesborough.

d that the Masterplan does not tie in with isting development that has already been

ed and existing community in this western lam Wards.

hat will be created by the housing-led

d community in the Stainsby and Acklam

eet a provision for retail facilities that will tural central point of the residential e met.

ard Profiles from 2015 to have a total orecast by the Council to be 138,412 at of the development in Stainsby.

ng patterns arising as a consequence of an e shopping patterns can be delivered in this

e urban extension to the existing urban

fied above, which already comprise sion serving that area, should be an idential community that it will form part of

nt of retail facilities at its site would be at ne above Wards – e.g. the facilities at The provision at our client's site will form part nentary to the provision in this western at the site.

mmunity in this part of Middlesborough and nent that has been delivered at the ommunity that the site will form part of in terms of serving the overall residential

Name	Organisation (where applicable)	Agent	Organisation	Please provide any additional comments you may have regards the draft development guidance.
				community and in turn supporting the delivery of a sustainable development and Masterplan for both the Stainsby part of this wider residential community.
				Accordingly, our client's site should be designated as providing retail facilities that will support the sustainable delivery of the ensuring that that development can form part of the wider residential community that is already established and located in the Adopting the approach outlined above now will ensure that when the Local Plan is reviewed, it can be concluded that it is sou justified, effective and consistent with national policy. There are no sound reasons to not support the amendments suggested sustainable benefits that arise in terms of delivering facilities that will serve the residential community that currently has an alresulting in unsustainable shopping patterns.
				We trust that the redline will be amended on the Masterplan to be expanded to include our client's site and that the site will to meet the requirements of the residential community and market demand of occupiers who are committed to serving those

his residential community and the overall

ne development on land at Stainsby and this part of Middlesborough. ound as it will be positively prepared, ed as part of this representation given the absence of provision of such facilities

ill be designated for retail facilities in order ose residential communities.

## Appendix 1 – Stainsby Masterplan Correspondence

Letter/Emails sent	Number
Adjacent neighbouring properties - Letters	731
Local Plan Database - Letters	812
Local Plan Database - Email	603
Local Plan Database Agents - Email	38
Ward Councillors -Email	48

Adjacent neighbouring properties were determined using the same method as for a major planning application. The attached plan, shown by dots annotated to the map below, indicate the residents that have been sent a letter as part of the consultation. Further to this there are some addresses, primarily new-build homes which have not yet been added to the Gazetteer that, although occupied, may not appear to be annotated on the map (see arrows on the map), these addresses have also been sent a letter; this includes all addresses within the boundary and those just outside of the boundary to the south.





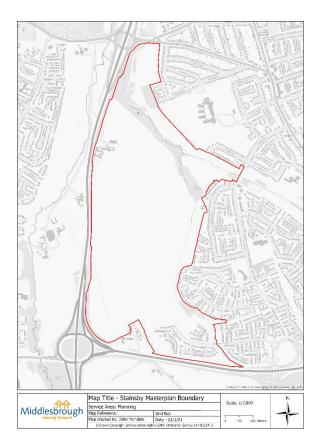
# PUBLIC NOTICE STAINSBY COUNTRY PARK AND MASTERPLAN PUBLIC CONSULTATION

Middlesbrough Council has prepared the Stainsby Country Park and Masterplan (see site plan below). The Council is undertaking a four-week period of public consultation on the Masterplan, and is seeking representations from local residents and other stakeholders. The consultation will provide an opportunity to comment on the Masterplan before it is finalised and adopted by the Council.

The consultation period will run from **9:00am on Monday 1<sup>st</sup> February 2021 until 5:00pm on Monday 1<sup>st</sup> March 2021**.

Online representations can be submitted using the following link <u>www.middlesbrough.gov.uk/stainsby</u>. Representations can also be submitted via email to Stainsby@middlesbrough.gov.uk or via post to: Planning Policy, Middlesbrough Council, PO Box 504, First Floor, Civic Centre, TS1 9FY.

If you wish to discuss any matters concerning the Masterplan, the consultation process or the next steps, please contact 01642 729068/729282 or email Stainsby@middlesbrough.gov.uk



Appendix 3 – Site Notice Locations

